

Codebook

Member Year 2024

Phase V

Date 2025-02-19

I Table of Content

I	Table o	of Content	
II	Preface	9	VI
1	Accider	nt (ACCIDENT)	1
	1.1	Accident number (CASENR)	1
	1.2	Member year (MEMYEAR)	1
	1.3	Year of accident (YEAR)	4
	1.4	Month of accident (MONTH)	4
	1.5	Weekday (WDAY)	5
	1.6	Time (TIME)	6
	1.7	GPS latitude (GPSLAT)	6
	1.8	GPS longitude (GPSLONG)	7
	1.9	Country (COUNTRY)	7
	1.10	Accident description (ACCDESC)	8
	1.11	Collision type (COLLTYPE)	10
	1.12	Accident type (ACCTYPE)	12
	1.13	Participant A referring accident type (ACCTYPEA)	35
	1.14	Participant B referring accident type (ACCTYPEB)	35
	1.15	Main contributing factor (MAINFACT)	36
	1.16	Road type (ROADTYPE)	40
	1.17	Road surface (ROADSURF)	42
	1.18	Road condition (ROADCOND)	42
	1.19	Lane separation (LANESEPAR)	43
	1.20	Light condition (LIGHTCON)	44
	1.21	Weather 1 (WEATHER1)	45
	1.22	Weather 2 (WEATHER2)	46
	1.23	Location (LOCATION)	47
	1.24	Accident Severity (ACCSEV)	47
	1.25	PCM data available (PCMAVAIL)	48
	1.26	Participant count (PARTCNT)	49
	1.27	Vehicle count (VEHICNT)	49
	1.28	Person count (PERSCNT)	50
	1.29	Injured person count (INJRCNT)	50
2	Particip	ant (PARTICIPANT)	52

2.1	Accident number (CASENR)	52
2.2	Participant number (PARTNR)	52
2.3	Participant type (PARTTYPE)	53
2.4	Vehicle make (brand) (VEHMAKE)	57
2.5	Vehicle model (MODEL)	77
2.6	Registration year (REGYEAR)	77
2.7	Vehicle mass (VEHMASS)	78
2.8	Gross vehicle weight (GVWEIGHT)	79
2.9	Vehicle engine type (ENGINE)	80
2.10	Vehicle engine power (POWER)	81
2.11	Number of seats (SEATS)	82
2.12	Existence and damage of trailer (TRAILER)	82
2.13	Speed limit (VLIM)	83
2.14	Primary collision - opponent (OPPON1)	84
2.15	Primary collision - opponent collision (NROPPON1)	85
2.16	Primary collision - CDC/TDC Force Direction (CDC1DIRE)	86
2.17	Primary collision - CDC/TDC Area of Deformation (CDC1AREA)	88
2.18	Primary collision - CDC/TDC Specific longitudinal or lateral area (CDC1LONG).90
2.19	Primary collision - CDC/TDC Specific vertical area (CDC1VERT)	93
2.20	Primary collision - CDC/TDC Type of damage distribution (CDC1TYPE)	95
2.21	Primary collision - CDC/TDC Maximum extent of penetration (CDC1EXTT)	97
2.22	Primary collision - CDC/TDC Maximum extent of penetration (%) (CDC1PERC	99 (
2.23	Primary collision - driving speed (INISPEED1)	100
2.24	Primary collision - mean deceleration (DECEL1)	101
2.25	Primary collision - deceleration distance (DECDIST1)	102
2.26	Primary collision - delta angle (DEFANG1)	102
2.27	Primary collision - collision speed (COLSPEED1)	104
2.28	Primary collision - delta-v (DELTAV1)	104
2.29	Primary collision - EES (EES1)	105
2.30	Secondary collision - opponent (OPPON2)	106
2.31	Secondary collision - opponent collision (NROPPON2)	108
2.32	Secondary collision - CDC/TDC Force Direction (CDC2DIRE)	108
2.33	Secondary collision - CDC/TDC Area of Deformation (CDC2AREA)	110

3

2.34	Secondary collision - CDC/TDC Specific longitudinal or lateral area (CDC2L 111	.ONG)
2.35	Secondary collision - CDC/TDC Specific vertical area (CDC2VERT)	114
2.36	Secondary collision - CDC/TDC Type of damage distribution (CDC2TYPE)	116
2.37	Secondary collision - CDC/TDC Maximum extent of penetration (CDC2EXT	Γ) 118
2.38	Secondary collision - CDC/TDC Maximum extent of penetration (%) (CDC2F 119	PERC)
2.39	Secondary collision - driving speed (INISPEED2)	120
2.40	Secondary collision - mean deceleration (DECEL2)	121
2.41	Secondary collision - deceleration distance (DECDIST2)	122
2.42	Secondary collision - delta angle (DEFANG2)	122
2.43	Secondary collision - collision speed (COLSPEED2)	124
2.44	Secondary collision - delta-v (DELTAV2)	124
2.45	Secondary collision - EES (EES2)	125
2.46	Contributing factor 1 - without ranking (FACTOR1)	126
2.47	Contributing factor 2 - without ranking (FACTOR2)	130
2.48	Contributing factor 3 - without ranking (FACTOR3)	134
2.49	Pre-Crash Scenario (SCENARIOTYPE)	138
2.50	Check of reconstruction data 1 (CHECK_RECO1)	142
2.51	Check of reconstruction data 2 (CHECK_RECO2)	142
2.52	Check of reconstruction data 3 (CHECK_RECO3)	143
Occupa	ant (OCCUPANT)	145
3.1	Accident number (CASENR)	145
3.2	Participant number (PARTNR)	145
3.3	Occupant number (OCCNR)	146
3.4	Occupant type (OCCTYPE)	147
3.5	Age (AGE)	147
3.6	Gender (GENDER)	148
3.7	Weight (WEIGHT)	148
3.8	Height (HEIGHT)	149
3.9	Police injury severity (INJSEVER)	149
3.10	MAIS (MAIS)	150
3.11	AIS region 1 head w/o face (AISREGIO1)	151
3.12	AIS region 2 face (AISREGIO2)	152
3.13	AIS region 3 neck w/o spine (AISREGIO3)	153

4

3.14	AIS region 4 thorax w/o shoulder (AISREGIO4)	154
3.15	AIS region 5 abdomen (AISREGIO5)	155
3.16	AIS region 6 spine (AISREGIO6)	156
3.17	AIS region 7 upper extremities (AISREGIO7)	157
3.18	AIS region 8 lower extremities (AISREGIO8)	157
3.19	AIS region 9 not specified injuries (AISREGIO9)	158
3.20	Seat belt (BELT)	159
3.21	Seat belt use (BELT_USE)	160
3.22	Airbag front (AIRBF)	161
3.23	Airbag front deployment (AIRBF_DEPL)	162
3.24	Airbag tubular/curtain (AIRBTC)	162
3.25	Airbag tubular/curtain deployment (AIRBTC_DEPL)	163
3.26	Sidebag (SIDEB)	164
3.27	Sidebag deployment (SIDEB_DEPL)	165
3.28	Kneebag (KNEEB)	166
3.29	Kneebag deployment (KNEEB_DEPL)	166
3.30	Seat ramp airbag (AIRBSR)	167
3.31	Seat ramp airbag deployment (AIRBSR_DEPL)	168
3.32	Rear airbag (AIRBR)	168
3.33	Rear airbag deployment (AIRBR_DEPL)	169
3.34	Front center airbag (AIRBFC)	170
3.35	Front center airbag deployment (AIRBFC_DEPL)	170
3.36	Headrest protection system (HEADREST)	171
3.37	Headrest protection system deployment (HEADREST_DEPL)	172
3.38	Child seat (CHILDSEAT)	172
3.39	Bolster table for children (BOLCHILD)	173
3.40	Helmet (HELM)	174
Safety	System (SAFETYSYSTEM)	175
4.1	Accident number (CASENR)	175
4.2	Participant number (PARTNR)	175
4.3	System number (SYSNR)	176
4.4	Type of safety system (SYSTYPE)	176
4.5	Status of the system (SYSUSE)	178
4.6	System activation by the vehicle (DEPLACT)	179

Appendix A	Airbag Coding Examples	181
Appendix B	Description of Active Safety Systems	184
Appendix C	Sampling Procedure	222
Appendix D	ACCTYPE for left-hand traffic	224
Appendix E	Guidelines for IGLAD accident sketches	244
Appendix F	Codebook change log	249
Appendix G	Country specific data collection	276
Appendix H	IGLAD publications	292

II Preface

Introduction

Since its start in late 2011, the IGLAD project (Initiative for the global harmonization of accident data) has come a long way. The goal of the project is to build up a database of in-depth accident data on an international level. While most of the countries worldwide provide basic national statistics about the number of road fatalities or injured persons on a high and aggregated level, in-depth data provides details about single cases, their environment, participants, collisions, injuries and safety systems. So far, no data that can be compared between different countries worldwide or even is in the same data format has existed. The IGLAD project took this momentum and strives for a uniform and international in-depth accident database, which is build up on the basis of already existing databases. This is accomplished by creating a well-defined and simple layer on top of all participating databases, which serves as a common denominator of them. A more detailed description of the technical aspects can be found in [1].

History

IGLAD was initiated by Daimler AG, ACEA and different research institutes and announced as a working group at the FIA Mobility Group in October 2010. Supported by FIA and ACEA, the goal of the group is to define a common standardized accident dataset as an effective foundation for developing and measuring road safety policy endorsements and interventions. It shall also establish how this dataset helps to achieve the goals of the "European Road Safety Action Programme" [2] and the "Decade of Action for Road Safety" [3].

The first IGLAD working group meeting in March 2012 comprised a more detailed discussion on the common data scheme and steps necessary for a standardized dataset. A common data scheme has been drafted and as a proof of concept, a pilot study has been conducted where each data supplier converted a small set of accidents into the common data scheme data. This should show the feasibility of the approach and give a small preview of the resulting data set that could be provided by the IGLAD project. The nine countries taking part in the pilot study were: USA, India, Germany, Sweden, France, Spain, Austria, Poland, and Italy.

By end of 2012, the basic project setup had been accomplished and first technical and organizational issues had been solved, so that the first project phase could be started. Target of phase 1 was to build an initial database with at least 100 cases per country. Phase 1 was funded by ACEA and finished in mid of 2014 resulting in a first dataset of 1550 cases from 10 different countries.

Phase 2 of the project started in 2014. From now on, the project was self-containing with an own project structure and funding model. A consortium agreement was set up that reflects the different roles of all involved parties. As there is no umbrella organization for this international project, an administrator was established who could care for the correct flow of data and financial resources (figure 1). A steering group is responsible for strategic decisions and a technical working group cares about the maintenance of the database, scheme, codebook and related questions.

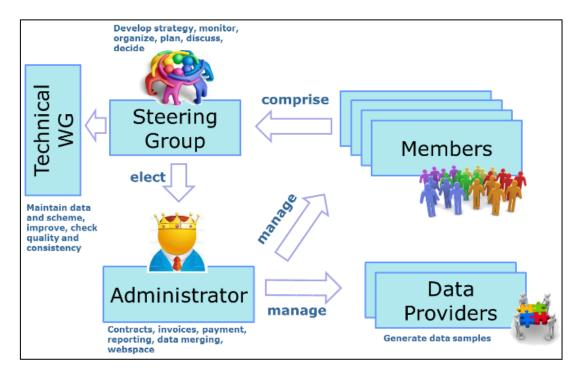


Figure 1. Organizational structure of the project from Phase 2 on.

The interesting part of the organisational structure is on the Member and Data Provider side. Members are parties that can purchase data and Data Providers deliver data. Of course there are parties that are both, there are Data Providers that are owners of their data repository and there are Data Providers that act in the name of another consortium or even only recode other data. This leads to different constellations in terms of financial compensation. As IGLAD is non-profit and for research purpose, special attention has to be drawn on fair balance between Data Providers and Members. The corresponding funding model is shown in figure 2.

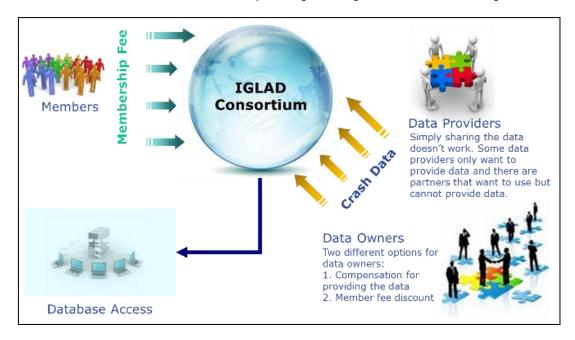


Figure 2. The funding model balances interests in the project from Phase 2 on.

Other improvements compared to phase 1 was a simplified and unified data processing using the software UNIDATO as a common data acquisition tool. This allowed for extended automatic quality control using an extensive list of plausibility checks and streamlined the process of merging the data. There were also improvements in the codebook, the quality of sketches and some variables were added. Datasets are released once a year. The first data of phase 2 was released in 2015 containing 800 cases from 9 countries. The second dataset of phase 2 was released in 2016 with 850 cases from 9 countries. The third and last dataset of phase 2 was released in 2017 with 900 cases from 10 countries. This marked the end of the second phase, which was finished by the end of the year 2016 covered by the first consortium agreement.

A new consortium agreement for phase 3 was signed with only minor changes, ensuring the continuation of the project for another three years until 2019. The first data of phase 3 was released in 2018 containing 850 cases from 9 countries. The second dataset of phase 3 was released in 2019 with 1050 cases from 8 countries. The third and last dataset of phase 3 was released in 2020 with 1050. Also during phase 3 a bugtracking tool was re-activated and reported data issues are cleaned up with each new data release and by that improving data quality every year.

Further data enrichment is attempted by the "IGLAD PCM trial period" in 2019. In this test phase every Data Provider creates 1-3 cases in the official PCM v5 format.

Phase 4 has started in 2020 and a new consortium agreement for another 3 years was signed. The first data of Phase 4 was released in 2021 containing 1150 cases from 9 countries. Although the Corona pandemic influenced business, traffic and social life in the years 2020, 2021 and 2022, the 12 different IGLAD Data Providers managed to deliver another 1150 cases in 2022 (from 9 countries). In 2023, a new Data Provider joined the IGLAD consortium. Samsong, a South Korean institute delivered their first 50 cases. So, the 2023 dataset contained 1200 cases from 10 Data Providers.

Phase 5 has started in 2024 and a new consortium agreement for another 3 years was signed. The first data of Phase 5 was released in 2024 containing 1100 cases from 9 countries.

Thus, the current dataset (effective December 2024) contains a total of **11,725 cases** (China provided additional 20 cases within their first IGLAD PCM delivery).

In 2022, there has been another significant innovation in the IGLAD project. For the first time, eight Data Providers from seven countries have transferred some of their IGLAD cases to the PCM format v5. This means that pre-crash simulation files for 200 IGLAD cases were available for analysis. In 2023 and 2024, another 200 cases from the same eight Data Providers were added to the IGLAD PCM.

The PCM format is a publicly available format for storing dynamic and static data from critical traffic situations and/or accidents [5].

Also the number of Members is steadily increasing and currently accounts for 22.

For current information and contact details see the project's webpage https://iglad.org/ [4].

Phase	Accident years	Member year = Dataset name	Data Release
I	2007-2012	2013	2013
II	2012-2013	2014	2015
	2013-2014	2015	2016
	2014-2015	2016	2017
III	2015-2016	2017	2018
	2016-2017	2018	2019
	2017-2018	2019	2020
IV	2018-2019	2020	2021
	2019-2020	2021	2022
	2020-2021	2022	2023

Figure 3. Member Year Allocation.

Data Provider

COUNTRY	ORGANISATION	ORIGINAL DATABASE	CONTACT PERSON
Austria	TU Graz	CEDATU – Central Data- base for In-Depth Acci- dent Study	Ernst TOMASCH ernst.tomasch@tugraz.at
Australia	CASR		Sam DOECKE sam@casr.ade- laide.edu.au
Brazil	SAE Brasil	IAAT	[no current data provided anymore]
China	CNIS / DPAC	NAIS (National Automobile Accident In-Depth Investigation System)	Lingyun XIAO xiaoly@dpac.gov.cn
China	CATARC	CIDAS	Wang PENG wangpeng2015@ca- tarc.ac.cn
Czech Republic	CDV	CzIDAS (Czech In-Depth Accident Study)	Kateřina BUCSUHÁZY <u>kate-</u> <u>rina.bucsuhazy@cdv.cz</u>
France	PSA-RENAULT		Cyril CHAUVEL cyril.chauvel@mpsa.com
Germany	MHH	GIDAS (German In-Depth Accident Study)	Heiko JOHANNSEN Johannsen.Heiko@mh- hannover.de
Germany	VUFO	GIDAS (German In-Depth Accident Study)	Henrik LIERS henrik.liers@vufo.de
India	JP Research	RASSI (Road Accident Sampling System India)	Murtuza Shabbir PAINTER murtuza@jpri.in
Italy	UNIFI		Dario VANGI dario.vangi@unifi.it
Spain	IDIADA SP		Alejandro LONGTON alongton@idiada.com
USA	NHTSA (coded by Asymptotic AI)	NASS CDS (National Automotive Sampling System Crashworthiness Data System/ CISS (Crash Investigation Sampling System)	Chip CHIDESTER Chip.Chidester@dot.gov Jörg BAKKER jorg.bakker@asympto- tic.ai

Responsibilities

Webpage http://www.iglad.net

Administrator Ines Heinig

Vehicle and Traffic Safety Centre at

Chalmers (SAFER)

Phone: +46-(0)31-772 2826 Mail: Ines.Heinig@chalmers.se

Chairman John-Fredrik Grönvall

Steering Group (SG)

Vehicle and Traffic Safety Centre at

Chalmers (SAFER)

Mail: john-fredrik.gronvall@chalmers.se

Chairman Henrik LIERS

Technical Working Group (TWG)

VUFO (Institute for Traffic Accident

Research at TU Dresden)
Mail: henrik.liers@vufo.de

Codebook Administration Henrik LIERS VUFO (Institute for Traffic

Accident Research at TU Dresden)

Mail: henrik.liers@vufo.de

References

- [1] Ockel, Bakker, Schöneburg, "An initiative towards a simplified international in-depth accident database", ESAR Conference 2012, Hannover
- [2] EU Commission, European Road Safety Action Programme, ISBN 92-894-5893-3, 2003.
- [3] WHO, http://www.who.int/roadsafety/decade of action/en/
- [4] IGLAD, https://iglad.org/
- [5] Verkehrsunfallforschung an der TU Dresden GmbH; PCM v5 format specifications; https://www.vufo.de/pcm/

1 Accident (ACCIDENT)

The table "Accident" includes a description of the setup of the accident, its environment, circumstances and general related information. There is one entry for each accident in the table, identified by its case number.

1.1 Accident number (CASENR)

Table: ACCIDENT

Label: Accident number

Valid date period: 2013-12-01

Mandatory variable: Yes

Range: No information.

Description:

Unique number of accident.

The case number ensures the unequivocal allocation of a data Table within the database and is always the first variable to be indicated.

The format is required: [yy][XX][0000]

[yy] - the last 2 digits of the member year

[XX] - country of origin

[0000] - consecutive accident number

Example: 14AT0001

Defined labels:

_

1.2 Member year (MEMYEAR)

Table: ACCIDENT

Label: Member year

Valid date period: 2015-01-01

Mandatory variable: Yes

Range: 2013 - 2099

Description:

The member year is the year in which the data was provided to IGLAD. It corresponds to the codebook of that member year. The variable is filled in by a default value and has not to be coded manually. This variable is also used in the plausibility routines to check whether the plausibility is provided for the member year or not.

2013 (Accident year 2007 - 2012)

2014 (Accident year 2012 - 2013)

2015 (Accident year 2013 - 2014)

2016 (Accident year 2014 - 2015)

2017 (Accident year 2015 - 2016)

2018 (Accident year 2016 - 2017)

2019 (Accident year 2017 - 2018)

2020 (Accident year 2018 - 2019)

2021 (Accident year 2019 - 2020)

2022 (Accident year 2020 - 2021)

Defined labels:

2013 - 2013

2014 - 2014

2015 - 2015

2016 - 2016

2017 - 2017

2018 - 2018

2019 - 2019

2020 - 2020

- 2021 2021
- 2022 2022
- 2023 2023
- 2024 2024
- 2025 2025
- 2026 2026
- 2027 2027
- 2028 2028
- 2029 2029
- 2030 2030
- 2031 2031
- 2032 2032
- 2033 2033
- 2034 2034
- 2035 2035
- 2036 2036
- 2037 2037
- 2038 2038
- 2039 2039
- 2040 2040
- 2041 2041
- 2042 2042
- 2043 2043
- 2044 2044
- 2045 2045
- 2046 2046
- 2047 2047

2048 - 2048

2049 - 2049

2050 - 2050

1.3 Year of accident (YEAR)

Table: ACCIDENT

Label: Year of accident

Valid date period: 2013-12-01

Mandatory variable: Yes

Range: 1 - 2099

Description:

Year when accident happened (YYYY).

Defined labels:

_

1.4 Month of accident (MONTH)

Table: ACCIDENT

Label: Month of accident

Valid date period: 2013-12-01

Mandatory variable: Yes

Range: 1 - 2099

Description:

Here, the month is coded when the accident happened. This parameter was introduced into the IGLAD codebook in Phase IV / 2021. Coded data in accidents from previous phases (Phase 1 to Phase IV / 2020) were provided by Data Providers on a voluntary basis.

Defined labels:

- 1 January
- 2 February
- 3 March
- 4 April
- 5 May
- 6 June
- 7 July
- 8 August
- 9 September
- 10 October
- 11 November
- 12 December

66666 - parameter not collected for this IGLAD Phase

99999 - unknown

1.5 Weekday (WDAY)

Table: ACCIDENT

Label: Weekday

Valid date period: 2013-12-01

Mandatory variable: Yes

Range: 1 - 7

Description:

Day of week when accident happened.

Defined labels:

1 - Monday

- 2 Tuesday
- 3 Wednesday
- 4 Thursday
- 5 Friday
- 6 Saturday
- 7 Sunday

99999 - unknown

1.6 Time (TIME)

Table: ACCIDENT

Label: Time

Valid date period: 2013-12-01

Mandatory variable: Yes

Range: 0 - 9999

Description:

Time when accident happened (HHMM).

Defined labels:

9999 - unknown

1.7 GPS latitude (GPSLAT)

Table: ACCIDENT

Label: GPS latitude

Valid date period: 2016-01-01

Mandatory variable: Yes

Range: No information.

Description:

GPS latitude where accident happened (WGS 84). The data should be entered in the format xx.xxxxxx as decimal values (using a point for the separation.)

Defined labels:

99999 - unknown

1.8 GPS longitude (GPSLONG)

Table: ACCIDENT

Label: GPS longitude

Valid date period: 2016-01-01

Mandatory variable: Yes

Range: No information.

Description:

GPS longitude where accident happened (WGS 84). The data should be entered in the format xx.xxxxxx as decimal values (using a point for the separation.)

Defined labels:

99999 - unknown

1.9 Country (COUNTRY)

Table: ACCIDENT

Label: Country

Valid date period: 2013-12-01

Mandatory variable: Yes

Range: No information.

Description:

Country where accident happened	(ISO-3166-1 cour	itry code).
---------------------------------	------------------	-------------

AT - Austria

AU - Australia

BR - Brazil

CN - China

CZ - Czech Republic

DE - Germany

FR - France

GR - Greece

IN - India

IT - Italy

KR - Korea

SE - Sweden

SK - Slovakia

SP - Spain

US - United States

Defined labels:

-

1.10 Accident description (ACCDESC)

Table: ACCIDENT

Label: Accident description

Valid date period: 2013-12-01

Mandatory variable: Yes

Range: No information.

Description:

Here is a comprehensive description of the accident made by the Case Administrator. Besides a general description follow items should be indicated: addition of all relevant technical and medical characteristics to accident genesis and consequences of accidents. Based on the description, the circumstances of the accident must be understandable even for an outsider.

The special characteristics are:

- Information about seat belt usage
- The influence of alcohol
- Lack of driver's license
- Ejection of occupants
- Special weather conditions
- Obstructions / restriction
- Collision opponents (in case of animals: state type of animal)
- special post-crash aspects (e.g. fire, electric/chemical danger, problems during extrication etc.)

Assumptions that are made by the investigation team (e.g. micro sleep, technical failure, distraction etc.) should be entered here.

Part of the accident description will be:

- Characteristics of participants (pedestrian, bicycle, car type)
- Drive (running) directions,
- Type of collision,
- visual obstacles,
- possible the influence of alcohol,
- particular visibility or road conditions (heavy rain, fog, etc.),
- if possible, the severity of the injury.

Note: Be aware of data privacy issues. Do not include personalized data like names, dates of birth, number plates etc.

Defined labels:

-

1.11 Collision type (COLLTYPE)

Table: ACCIDENT

Label: Collision type

Valid date period: 2013-12-01

Mandatory variable: Yes

Range: 1 - 99999

Description:

Moving direction of the involved vehicles at the point of the first collision on the roadway or the first mechanical impact on a vehicle of there was no collision between the opponents.

The following ten collision types can be distinguished:

1 - Collision with another vehicle which starts, stops or is stationary:

Starting or stopping are here to be seen in connection with a deliberate stopover which is not caused by the traffic situation. Stationary vehicles within the meaning of this kind of accident are vehicles which stop or park at the edge of a carriageway, on shoulders, on marked parking places directly at the edge of a carriageway, on footpaths or parking sites. The traffic to or from parking spaces with a separate driveway belongs to No. 5 collision type.

2 - Collision with another vehicle moving ahead or waiting:

Accidents caused by a rear-end collision with a vehicle which either was still moving or stopping due to the traffic situation. Rear-end collisions with starting or stopping vehicles belong to the No. 1 collision type.

3 - Collision with another vehicle moving laterally in the same direction:

Accidents occurring when driving side by side (sideswipe) or when changing lanes (cutting in on someone).

4. Collision with another oncoming vehicle:

Collisions with oncoming traffic, none of the colliding partners having had the intention to turn and cross over the opposite lane.

5 - Collision with another vehicle which turns into or crosses a road:

This kind of accident includes collisions with crossing vehicles and with vehicles which are about to enter or leave from/to other roads, paths or premises. A rear-end collision with vehicles waiting to turn belongs to the No. 2 collision type.

6 - Collision between vehicle and pedestrian:

Persons who work on the carriageway or still are in close connection with a vehicle, such as road workers, police officers directing the traffic, or vehicle occupants who got out of a broken down car are not considered to be pedestrians. Collisions with these persons are coded under the No. 10 collision type.

7 - Collision with an obstacle in the carriageway:

These obstacles include for instance fallen trees, stones, lost freight as well as unleashed animals or game. Collisions with leashed animals or riders belong to the No. 10 collision type.

8/9 - Leaving the carriageway to the right or left.

These kinds of accidents do not involve a collision with other road users. There may however be further parties involved in the accident, e.g. when the vehicle involved in the accident veered off the road trying to avoid another road user and did not hit him.

88888 - Collision of another type.

This category covers all accidents which cannot be allocated to one of the kinds of accidents listed under Nos. 1 to 9.

99999 - unknown

Defined labels:

- 1 collision with another vehicle which starts, stops or is stationary
- 2 collision with another vehicle moving ahead or waiting
- 3 collision with another vehicle moving laterally in the same direction
- 4 collision with another oncoming vehicle
- 5 collision with another vehicle which turns into or crosses a road
- 6 collision between vehicle and pedestrian
- 7 collision with an obstacle in the carriageway

8 - leaving the carriageway to the right

9 - leaving the carriageway to the left

88888 - collision of another type

99999 - unknown

1.12 Accident type (ACCTYPE)

Table: ACCIDENT

Label: Accident type

Valid date period: 2013-12-01

Mandatory variable: Yes

Range: 1 - 99999

Description:

The accident type is coded according to the catalogue of the HUK from 1977 or alternatively the modified version for left hand traffic. The type of accident describes the situation or the conflict that led to the accident. The information is coded with three digits that can be obtained from the following list. Alternatively, if the specific code cannot be determined, only the first digit can be coded according to the format description.

For the definition of the accident type only the conflict situation that led to the accident is important. The fact if there was a collision or how the collision took place describes the character of the accident, but is not important for the accident type. Also the misbehavior of the drivers is not regarded and describes the accident causation. If an accident is for example initiated by the conflict of a vehicle and a pedestrian crossing the street, then it is a pedestrian crossing accident regardless if there was a collision or if the vehicle left the road while trying to evade or if a following vehicle hit the vehicle during an emergency brake. Also the fact who had the right of way or who was at fault or if there was alcohol involved has no influence.



TYPE 1: Driving Accident

- 101 LC left turn
- 102 LC right turn
- 103 LC left turn overtaking
- 104 LC right turn overtaking
- 109 LC direction of turn unknown
- 111 LC deviated right of way to the left
- 112 LC deviated right of way to the right
- 113 LC deviated right of way to the left overtaking
- 114 LC deviated left of way to the left overtaking
- 119 LC deviated right of way, direction of turn unknown
- 121 LC while turning off or into another street to the left
- 122 LC while turning off or into another street to the right
- 123 LC deceleration lane
- 129 LC while turning off or into another street to the left or direction unknown
- 131 LC non-straight street, bending to the left
- 132 LC non-straight street, bending to the right
- 133 LC non-straight street, bending to the left overtaking
- 134 LC non-straight street, bending to the right overtaking
- 139 LC non-straight street, direction of bending unknown
- 141 LC straight road
- 142 LC straight road overtaking
- 149 LC straight road unknown
- 151 LC gradient and left turn
- 152 LC gradient and right turn

- 153 LC gradient, straight road
- 159 LC gradient, street course unknown
- 161 LC traffic island and left turn
- 162 LC traffic island and right turn
- 163 LC traffic island, straight road
- 169 LC traffic island, street course unknown
- 171 LC bottleneck and left turn
- 172 LC bottleneck and right turn
- 173 LC bottleneck, straight road
- 179 LC bottleneck, street course unknown
- 181 LC bumpy road and left turn
- 182 LC bumpy road and right turn
- 183 LC bumpy road, straight road
- 189 LC bumpy road, street course unknown
- 199 LC other driving accidents

TYPE 2: Turning off Accident

- 201 TO following veh. Behind left turning veh.
- 202 TO following veh. Besides left turning veh.
- 203 TO left turning cyclist from bicycle lane and following veh.
- 204 TO veh. That changes lane for turning left and following veh.
- 209 TO unspecified if 201 204
- 211 TO left turning veh. And oncoming traffic in lane, straight
- 212 TO left turning veh. And oncoming, right turning vehicle
- 213 TO left turning veh. And oncoming, right turning vehicle on separate lane

- 214 TO left turning veh. And oncoming, right turning vehicle on separate lane (no right of way)
 - 215 TO left turning veh. And oncoming, left turning vehicle
 - 219 TO left turning veh., driving direction not specified
 - 221 TO left turning veh. And pedestrian in same direction
 - 222 TO left turning veh. And pedestrian in opposite direction
 - 223 TO left turning veh. And cyclist from bicycle lane in same direction
 - 224 TO left turning veh. And cyclist from bicycle lane in opposite direction
 - 225 TO left turning veh. And railway gate
 - 229 TO left turning veh., unspecified if 221 225
 - 231 TO following veh. Behind right turning veh.
 - 232 TO following veh. Besides right turning veh.
 - 233 TO veh. That changes lane for turning right and following veh.
 - 239 TO right turning veh., unspecified if 231 233
 - 241 TO right turning veh. And pedestrian in same direction
 - 242 TO right turning veh. And pedestrian in opposite direction
 - 243 TO right turning veh. And cyclist from bicycle lane in same direction
 - 244 TO right turning veh. And cyclist from bicycle lane in opposite direction
 - 245 TO right turning veh. And railway gate
 - 249 TO right turning veh., unspecified if 241 245
 - 251 TO two veh. Turning left
 - 252 TO two veh. Turning right
 - 259 TO two veh. Unknown turning direction
 - 261 TO veh. Turning left and veh.waiting mandat.
 - 262 TO veh. Turning right and veh.waiting mandat.
 - 269 TO veh. Turning in unknown direction and veh.waiting mandat.
 - 271 TO veh. From right turning priority road and other vehicle

- 272 TO veh. From right turning priority road and pedestrian
- 273 TO veh. Turning left from right turning priority road and pedestrian
- 274 TO veh. From left turning priority road and pedestrian
- 275 TO veh. Turning right from left turning priority road and pedestrian
- 279 TO unknown if 271-275
- 281 TO veh. Turning left with green arrow light and oncoming traffic ahead
- 282 TO veh. Turning left with green arrow light and pedestrian
- 283 TO veh. Turning left with green arrow light and bicycle on bicycle lane
- 284 TO veh. Turning right with green arrow light and pedestrian
- 285 TO veh. Turning right with green arrow light and bicycle on bicycle lane
- 286 TO veh. Turning right with green arrow light and veh. Turning left
- 289 TO unknown if 281-285
- 299 TO others

Type 3: Turning in / Crossing Accidents

- 301 crossing despite vehicle with right of way from the left
- 302 crossing veh. With right of way from left and turning left
- 303 crossing veh. With right of way from left and turning right
- 304 crossing veh. With right of way from left and turning right with additional lane
- 305 crossing veh. With right of way from left and ending lane
- 306 crossing veh. With right of way from left and turning left
- 309 crossing veh. With right of way from left and unknown direction
- 311 crossing passing veh. With right of way from the left and driving straight
- 312 crossing passing veh. With right of way from the left and turning left
- 313 crossing passing veh. With right of way from the left and turning right

- 314 crossing passing veh. With right of way from the left and turning right with additional lane
- 315 crossing passing veh. With right of way from the left and turning right with ending lane
 - 319 crossing passing veh. With right of way from the left and unknown direction
 - 321 crossing veh. With right of way from right and driving straight
 - 322 crossing veh. With right of way from right and turning left
 - 323 crossing veh. With right of way from right and turning right
 - 324 crossing veh. With right of way from right and turning right with additional lane
 - 325 crossing veh. With right of way from right and ending lane
 - 326 crossing veh. With right of way from right and turning left
 - 329 crossing veh. With right of way from right and unknown direction
 - 331 crossing passing veh. With right of way from the right and driving straight
 - 332 crossing passing veh. With right of way from the right and turning left
 - 333 crossing passing veh. With right of way from the right and turning right
- 334 crossing passing veh. With right of way from the right and turning right with additional lane
- 335 crossing passing veh. With right of way from the right and turning right with ending lane
 - 339 crossing passing veh. With right of way from the right and unknown direction
 - 341 crossing bicycle with right of way from bicycle lane left and straight
 - 342 crossing bicycle with right of way from bicycle lane right and straight
 - 343 crossing bicycle with right of way from oncoming bicycle lane left and straight
 - 344 crossing bicycle with right of way from oncoming bicycle lane right and straight
- 349 crossing bicycle with right of way from bicycle lane street-side, unknown direction
 - 351 crossing turning priority road and oncoming traffic straight ahead
 - 352 crossing turning priority road and veh. From the right
 - 353 crossing turning priority road and veh. From the left

- 354 crossing turning priority road and oncoming traffic turning left
- 355 crossing turning priority road, both veh. With yield to priority road
- 359 crossing unknown if 351-355
- 361 crossing unguarded railway crossing on intersection
- 362 crossing unguarded railway crossing on lane
- 363 crossing guarded railway crossing on intersection
- 364 crossing guarded railway crossing on lane
- 369 crossing railway crossing not further specified
- 371 crossing crossing bicycle from the right side
- 372 crossing crossing bicycle from the left side
- 373 crossing crossing bicycle parallel
- 374 crossing crossing bicycle on intersection
- 379 crossing unknown if 371-374
- 399 crossing others

Type 4: Pedestrian Crossing Road Accident

- 401 cross the street from left
- 402 Pedestrian crossing from the left onto roadway without obstacle while overtaking
 - 403 Pedestrian crossing from the left onto roadway without obstacle while passing
- 404 Pedestrian crossing from the left onto roadway without obstacle while being passed
- 405 Pedestrian crossing from the left onto roadway without obstacle in between oncoming traffic
 - 409 Pedestrian crossing unknown if 401-405
 - 411 Pedestrian crossing from the left onto roadway with obstacle
 - 412 Pedestrian crossing from the left onto roadway with obstacle while overtaking

- 413 Pedestrian crossing from the left onto roadway with obstacle while passing
- 414 Pedestrian crossing from the left onto roadway with obstacle behind solid obstacle
 - 419 Pedestrian crossing unknown if 411-414
 - 421 Pedestrian crossing from the right onto roadway
 - 422 Pedestrian crossing from the right onto roadway while overtaking
 - 423 Pedestrian crossing from the right onto roadway while passing
 - 424 Pedestrian crossing from the right onto roadway behind solid obstacle
 - 429 cross the street, unknown if 421-424
 - 431 Pedestrian crossing from the left, before intersection without obstacle
- 432 Pedestrian crossing from the left, before intersection without obstacle while overtaking
- 433 Pedestrian crossing from the left, before intersection without obstacle while passing
- 434 Pedestrian crossing from the left onto roadway without obstacle while being passed
- 435 Pedestrian crossing from the left onto roadway without obstacle between oncoming traffic
 - 436 Pedestrian crossing from the left onto roadway with obstacle on additional lane
 - 439 Pedestrian crossing unknown if 431-436
 - 441 Pedestrian crossing from the left, before intersection with obstacle
- 442 Pedestrian crossing from the left, before intersection with obstacle while over-taking
- 443 Pedestrian crossing from the left, before intersection with obstacle while passing
- 444 Pedestrian crossing from the left onto roadway with obstacle behind solid obstacle
 - 449 Pedestrian crossing unknown if 441-444
 - 451 Pedestrian crossing from the right before intersection
 - 452 Pedestrian crossing from the right before intersection while overtaking

- 453 Pedestrian crossing from the right before intersection while passing
- 454 Pedestrian crossing from the right before intersection behind solid obstacle
- 455 Pedestrian crossing from the right before intersection on additional lane
- 459 Pedestrian crossing unknown if 451-455
- 461 Pedestrian crossing from the left behind intersection
- 462 Pedestrian crossing from the left behind intersection while overtaking
- 463 Pedestrian crossing from the left behind intersection while being passed
- 464 Pedestrian crossing from the left behind intersection between oncoming traffic
- 465 Pedestrian crossing from the left behind intersection behind solid obstacle
- 469 Pedestrian crossing unknown if 461-465
- 471 Pedestrian crossing from the right behind intersection
- 472 Pedestrian crossing from the right behind intersection while overtaking
- 473 Pedestrian crossing from the right behind intersection behind solid obstacle
- 479 Pedestrian crossing unknown if 471-473
- 481 Pedestrian crossing from the left behind turning priority road to the left
- 482 Pedestrian crossing from the right behind turning priority road to the left
- 483 Pedestrian crossing from the left behind turning priority road to the right
- 484 Pedestrian crossing from the right behind turning priority road to the right
- 489 Pedestrian crossing unknown if 481-484
- 491 Pedestrian crossing diagonally on intersection from the left
- 492 Pedestrian crossing diagonally on intersection from the right
- 493 Pedestrian crossing while entering veh. On middle of the road
- 494 Pedestrian crossing while exiting veh. On middle of the road
- 499 Pedestrian crossing others

Type 5: Accident with Parking Traffic

- 501 Resting Traffic vehicle parking on the right
- 502 Resting Traffic vehicle parking on the left
- 509 Resting Traffic vehicle side unknown
- 511 Resting Traffic evading veh. And following parking veh. On the right
- 512 Resting Traffic evading veh. And following parking veh. On the left
- 519 Resting Traffic unknown if 511 or 512
- 521 Resting Traffic evading veh. And oncoming parking veh. On the right
- 531 Resting Traffic evading veh. And pedestrian in opposite direction and parking veh. On the right
- 532 Resting Traffic evading veh. And pedestrian in opposite direction and parking veh. On the left
- 533 Resting Traffic evading veh. And pedestrian in same direction and parking veh. On the right
- 534 Resting Traffic evading veh. And pedestrian in same direction and parking veh. On the left
 - 539 Resting Traffic unknown if 531-534
 - 541 Resting Traffic stopping or parking same direction to the right
 - 542 Resting Traffic stopping or parking same direction to the left
 - 543 Resting Traffic stopping or parking opposite direction to the left
 - 549 Resting Traffic unknown if 541-543
 - 551 Resting Traffic starting or parking out longitudinal on the right, same direction
 - 552 Resting Traffic starting or parking out longitudinal on the left, same direction
 - 553 Resting Traffic starting or parking out longitudinal on the right, opposite direction
 - 554 Resting Traffic starting or parking out longitudinal on the left, opposite direction
- 555 Resting Traffic starting or parking out longitudinal on the right, same direction to the right
 - 559 Resting Traffic unknown if 551-554
 - 561 Resting Traffic parking out forward from perpendicular position on the right
 - 562 Resting Traffic parking out forward from perpendicular position on the left

- 569 Resting Traffic unknown if 561 or 562
- 571 Resting Traffic parking out backward from perpendicular position on the right
- 572 Resting Traffic parking out backward from perpendicular position on the left
- 579 Resting Traffic unknown if 571 or 572
- 581 Resting Traffic door opening while getting in or out on the right
- 582 Resting Traffic door opening while getting in or out on the left
- 583 Resting Traffic loading or unloading on the right
- 584 Resting Traffic loading or unloading on the left
- 589 Resting Traffic unknown if 581-584
- 591 Resting Traffic veh. Turning left and parking veh. On the right
- 592 Resting Traffic veh. Turning left and parking veh. On the left
- 593 Resting Traffic veh. Turning right and parking veh. On the left
- 594 Resting Traffic veh. Turning right and parking veh. On the right
- 599 Resting Traffic others

Type 6: Accident in - Longitudinal Traffic

- 601 Longitudinal Traffic
- 602 Longitudinal Traffic veh. And follower 2nd lane
- 603 Longitudinal Traffic veh. And follower 3rd lane
- 604 Longitudinal Traffic veh. And follower 4th lane
- 609 Longitudinal Traffic unknown if 601-604
- 611 Longitudinal Traffic congestion and follower 1st lane
- 612 Longitudinal Traffic congestion and follower 2nd lane
- 613 Longitudinal Traffic congestion and follower 3rd lane
- 614 Longitudinal Traffic congestion and follower 4th lane
- 619 Longitudinal Traffic unknown if 611-614

- 621 Longitudinal Traffic veh. Waiting mandatory and follower
- 622 Longitudinal Traffic veh. Waiting mandatory and follower on ending lane
- 623 Longitudinal Traffic veh. Waiting mandatory and follower before intersection or traffic light
 - 624 Longitudinal Traffic veh. Waiting mandatory and follower at railway crossing
 - 629 Longitudinal Traffic unknown if 621-624
 - 631 Longitudinal Traffic lane change to the left because of veh. Ahead and follower
 - 632 Longitudinal Traffic lane change to the left because of congestion and follower
 - 633 Longitudinal Traffic lane change to the left because of ending lane and follower
- 634 Longitudinal Traffic lane change to the left because of mand. Direction of travel and follower
 - 635 Longitudinal Traffic lane change to the left after passing on the right and follower
 - 639 Longitudinal Traffic lane change to the left (unknown reason) and follower
 - 641 Longitudinal Traffic lane change to the right because of veh. Ahead and follower
 - 642 Longitudinal Traffic lane change to the right because of congestion and follower
 - 643 Longitudinal Traffic lane change to the right because of ending lane and follower
- 644 Longitudinal Traffic lane change to the right because of mand. Direction of travel and follower
- 645 Longitudinal Traffic lane change to the right after passing on opposite lane and follower
- 646 Longitudinal Traffic lane change to the right after passing on parallel lane and follower
 - 649 Longitudinal Traffic lane change to the right (unknown reason) and follower
 - 651 Longitudinal Traffic parallel driving in same direction
 - 652 Longitudinal Traffic parallel driving during overtaking in same direction
 - 661 Longitudinal Traffic overtaking veh. And oncoming traffic
 - 662 Longitudinal Traffic overtaking veh. And oncoming pedestrian
 - 663 Longitudinal Traffic overtaking veh. And pedestrian in same direction
 - 664 Longitudinal Traffic overtaking veh. And parking veh.

- 669 Longitudinal Traffic unknown if 661-664
- 671 Longitudinal Traffic pedestrian and veh. In same direction right lane
- 672 Longitudinal Traffic pedestrian and veh. In opposite direction right lane
- 673 Longitudinal Traffic pedestrian and veh. In same direction left lane
- 674 Longitudinal Traffic pedestrian and veh. In opposite direction left lane
- 675 Longitudinal Traffic pedestrian sitting/standing, no direction
- 679 Longitudinal Traffic unknown if 671-674
- 681 Longitudinal Traffic encountering vehicles on roadway
- 682 Longitudinal Traffic encountering vehicles in curve
- 683 Longitudinal Traffic encountering vehicles at turning priority road
- 684 Longitudinal Traffic encountering vehicles on roadway
- 685 Longitudinal Traffic encountering vehicles and a gap with one travelling direction
- 686 Longitudinal Traffic encountering vehicles and a gap with two or more travelling direction
 - 689 Longitudinal Traffic unknown if 681-683
 - 699 Longitudinal Traffic others

Type 7: Other Accident

- 701 others parker vs. Parker on the road
- 702 others parker vs. Parker besides the road
- 703 others parker vs. Parker at car park
- 709 others unknown if 701-703
- 711 Others veh. Backing up by driving and parker behind
- 712 others veh. Backing up by rolling and parker behind
- 713 others veh. Backing up and pedestrian
- 714 others veh. Backing out and crossing traffic on the road

- 715 others veh. Backing out from the left side and crossing traffic on the road
- 716 others veh. Backing out from the right side and crossing traffic on the road
- 719 others unknown if 711-715
- 721 others veh. Turning from left to right and following traffic
- 722 others veh. Turning around and oncoming traffic
- 723 others veh. Turning around and oncoming traffic after central island
- 724 others veh. Turning around and parking veh. In opposite lane
- 725 others veh. Turning around and oncoming traffic
- 726 others veh. Turning from right to left and following traffic
- 729 others unknown if 721-724
- 731 others moving obstacle cargo
- 732 others moving obstacle others
- 741 others veh. Breakdown after accident
- 742 others vehicle breakdown without accident
- 749 others unknown if 741 or 742
- 751 others animal on roadway wild game
- 752 others animal on roadway pet without supervision
- 753 others animal on roadway pet with supervision
- 759 others unknown if 751-753
- 761 others fatigue (physical disability)
- 762 others qualm (physical disability)
- 763 others other disability without alcohol
- 771 others sudden technical failure tires
- 772 others sudden technical failure windshield
- 773 others sudden technical failure brakes
- 774 others sudden technical failure steering control
- 775 others sudden technical failure others

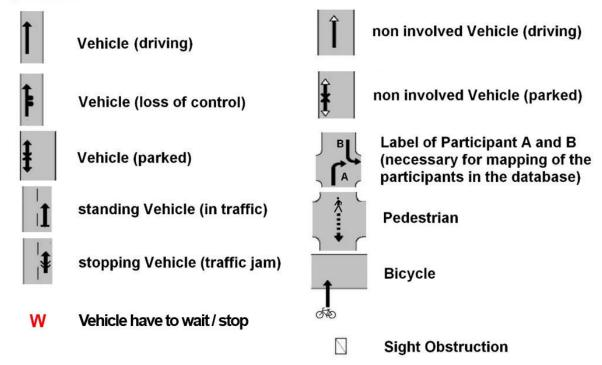
799 - others - all other accidents

99999 - unknown

Defined labels:

_

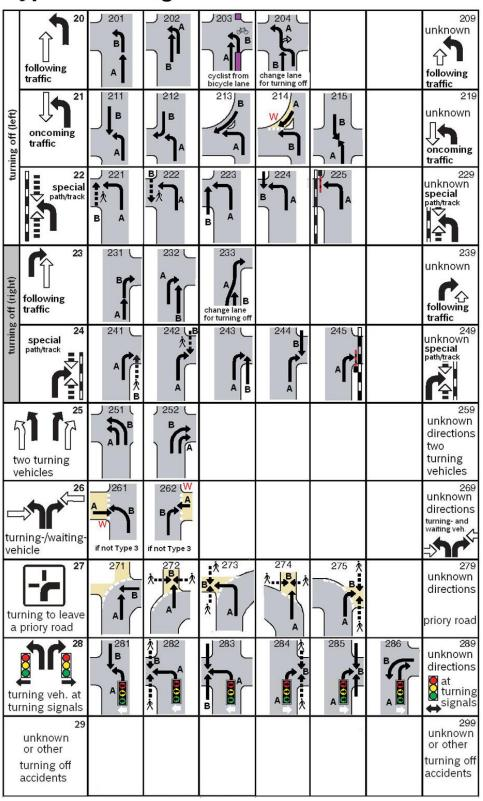
Symbols



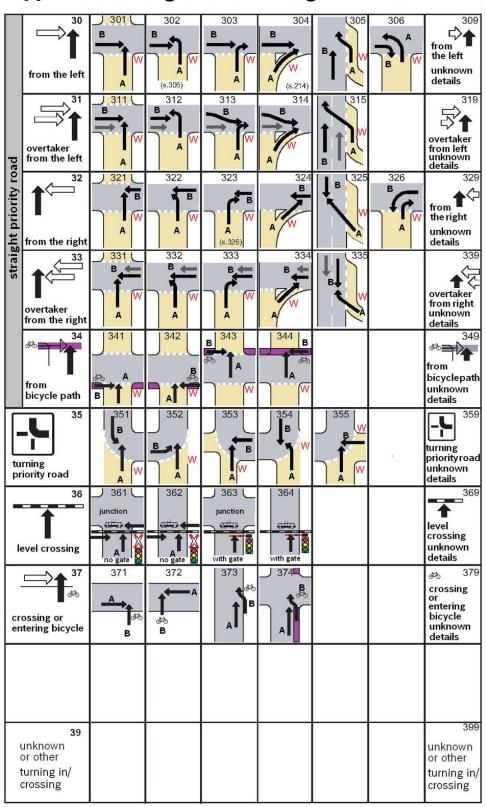
Type 1: Loss of control accident

_							
without other influence	curve	bend to left	bend to right	bend to left A overtaking	104 B bend to right overtaking		run of curve unknown
	turning priority rd.	 	A 112	113 B A overtaking	B overtaking		119 unknown on turning priority rd.
	when turning or entering	121 A	122 A	23			129 unknown direction when turning or entering
	swaying road	131 A 14	132 A	133 B Overtaking	A A B overtaking		139 unknown direction swaying road
	straight	141	A 142 A B B B Overtaking	ē			149 unknown on straight road
with influence of:	incline decline	151 A	152 A	153			unknown direction incline decline
	traffic island	161	162 A	163			169 unknown direction traffic island
	road narrowing	171	172 A	173			179 unknown direction road narrowing
	bumpy road	181 A	182 A	183			189 unknown direction bumpy road
	other drinving accidents						other drinving accidents

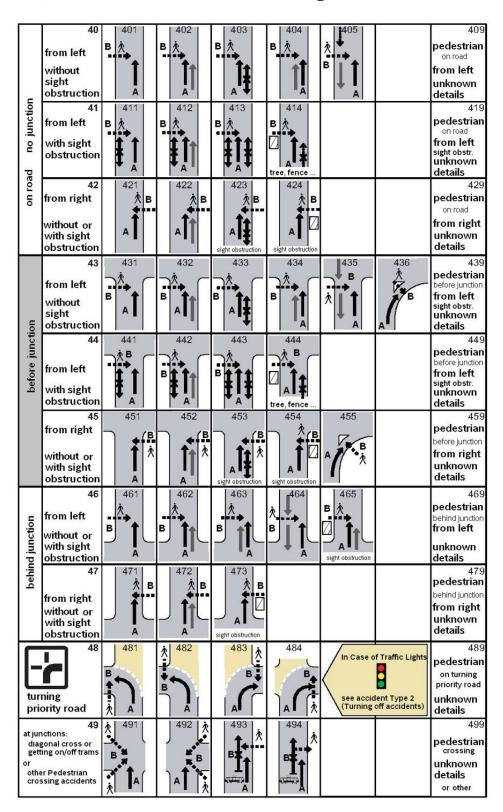
Type 2: Turning off accident



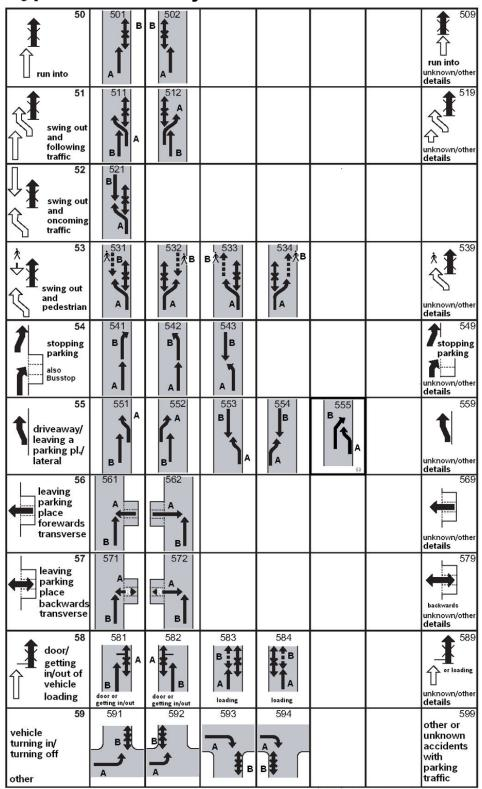
Type 3: Turning in / crossing accident



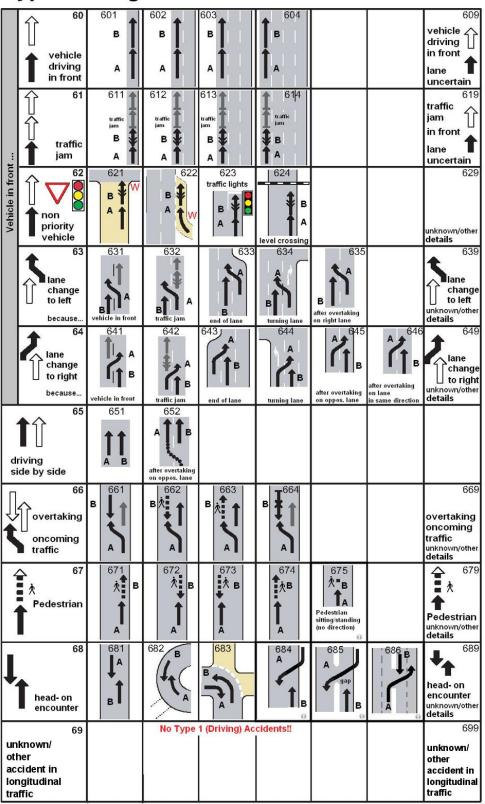
Type 4: Pedestrian crossing road accident



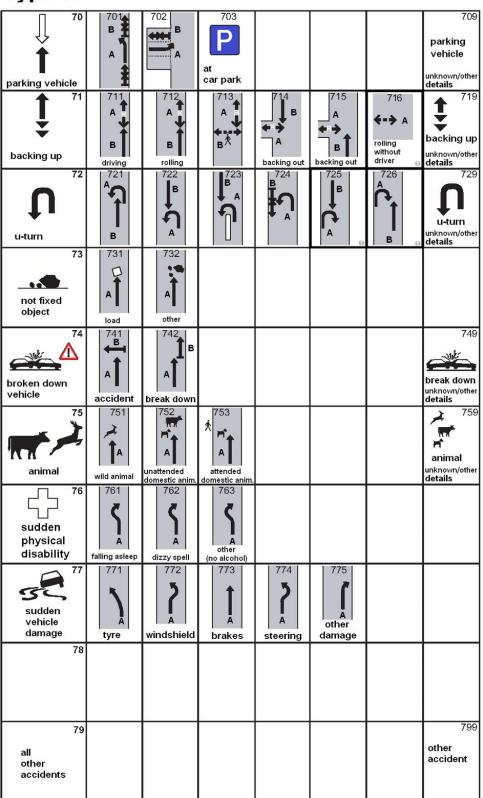
Type 5: Stationary traffic accident



Type 6: Longitudinal traffic accident



Type 7: Other accident



1.13 Participant A referring accident type (ACCTYPEA)

Table: ACCIDENT

Label: Participant A referring accident type

Valid date period: 2014-01-01

Mandatory variable: Yes

Range: 1 - 99; 99999

Description:

The participant (PARTNR) of Participant A referring to the accident type (see ACCTYPE) is given.

Note: A "parked" car is a standing car without any people inside and will be coded as an object. A standing car with people inside will not be coded as "parked" but as a participant "standing/waiting". A rolling car without a driver will be coded as a participant.

Defined labels:

99999 - unknown

1.14 Participant B referring accident type (ACCTYPEB)

Table: ACCIDENT

Label: Participant B referring accident type

Valid date period: 2014-01-01

Mandatory variable: Yes

Range: 1 - 99; 99999

Description:

The participant (PARTNR) of Participant B referring to the accident type (see ACCTYPE) is given.

Note: A "parked" car is a standing car without any people inside and will be coded as an object. A standing car with people inside will not be coded as "parked" but as a participant "standing/waiting". A rolling car without a driver will be coded as a participant.

Defined labels:

77777 - not applicable (only one participant)

99999 - unknown

1.15 Main contributing factor (MAINFACT)

Table: ACCIDENT

Label: Main contributing factor

Valid date period: 2013-12-01

Mandatory variable: Yes

Range: 1 - 99999

Description:

The contributing factor that has the main (most critically) influence in triggering the accident. 'Alcohol' is not necessarily a main contributing factor for the accident because it only fosters wrong behavior but drinking does not always lead to an accident. Thus, the main contributing factor must be another one.

The main contributing factor "MAINFACT" has to be coded again in one of the contributing factors "FACTOR1"/"FACTOR2"/"FACTOR3" of the main causer of the accident!

Defined labels:

- 1 none
- 2 alcohol
- 3 other stimulation substances, e.g. drugs, medication
- 4 drowsiness

- 5 other physical ¹or psychical deficiencies
- 6 use of wrong lane (also wrong direction) or wrong parts of the road
- 7 violation against the rule of the road (e.g. obligation to keep to right/left side)
- 8 speeding (exceeding speed limit)
- 9 excessive speed for conditions (no exceeding of speed limit)
- 10 lack of safety distance
- 11 heavy braking of the vehicle in front without compelling reason
- 12 overtaking on the wrong side (undertaking)
- 13 overtaking into oncoming traffic
- 14 overtaking though traffic situation is not clear
- 15 overtaking without adequate visibility
- 16 overtaking without consideration and adequate warning to following traffic
- 17 mistake in returning to initial lane
- 18 other overtaking mistakes
- 19 mistake when being overtaken, e.g. swerving, accelerating
- 20 disregarding the oncoming traffic's right of way when passing stationary vehicle or obstacle
- 21 disregarding the following traffic's right of way when passing stationary vehicle or obstacle
 - 22 failure during driving in congested traffic or lane merging
 - 23 disregarding the traffic regulation "priority to the right"
 - 24 disregarding the traffic regulation signs (give way)
 - 25 disregarding the priority traffic when joining a motorway or dual carriageway
 - 26 disregarding the right of way by vehicles joining from a track way
 - 27 disregarding the direction of traffic regulation by traffic lights or police officers
 - 28 disregarding the priority of oncoming traffic when shown by sign 208

1

37

- 29 disregarding the priority of railway traffic
- 30 mistake during turning
- 31 mistake during u-turn or reversing
- 32 failure during joining the flowing traffic
- 33 wrong behavior towards pedestrians at pedestrian crossings
- 34 wrong behavior towards pedestrians at traffic calmings for pedestrians
- 35 wrong behavior towards pedestrians when turning
- 36 wrong behavior towards pedestrians at public transport stops
- 37 wrong behavior towards pedestrians at other places
- 38 forbidden stopping or parking
- 39 failure of adequate warning for stopped/broken down vehicles, accident scenes, or stopped school busses
 - 40 traffic rule violation during vehicle loading or unloading
 - 41 disregarding the lighting regulations
 - 42 overloading
 - 43 not adequately secured cargo
 - 44 other mistakes of the driver
 - 45 defective lighting
 - 46 defective tires
 - 47 defective brakes
 - 48 defective steering
 - 49 defective towing device
 - 50 other technical deficiencies
- 51 wrong behavior of the pedestrian in traffic situations regulated by traffic lights or police officers
- 52 wrong behavior of the pedestrian at crossings without regulation by traffic lights or police officers

- 53 wrong behavior of the pedestrian near crossings or junctions, traffic lights or pedestrian crossings during dense traffic in other places
- 54 wrong behavior of the pedestrian due to sudden emergence from view restricted areas
 - 55 wrong behavior of the pedestrian (ignoring the road traffic)
 - 56 other wrong behavior of the pedestrian
 - 57 wrong behavior of the pedestrian due to nonusage of pedestrian path
 - 58 wrong behavior of the pedestrian due to usage of wrong road side
 - 59 wrong behavior of the pedestrian due to playing on or besides the road
 - 60 wrong behavior of the pedestrian due to other mistakes
 - 61 road soiling due to oil leakage
 - 62 other road soiling by road users
 - 63 snow, ice
 - 64 rain
 - 65 other influences (leaves, clay etc.)
 - 66 lane grooves in combination with rain, snow, ice
 - 67 other state of the road
 - 68 inappropriate road sign condition
 - 69 inadequate street lighting
 - 70 inadequate securing of railway crossings
 - 71 influence of weather / view obstruction due to fog
 - 72 influence of weather / view obstruction due to rain, hail, snow
 - 73 influence of weather / view obstruction due to sun glare
 - 74 influence of weather / view obstruction due to cross wind
 - 75 influence of weather / view obstruction due to storm
 - 76 inappropriate or not secured construction site on the road
 - 77 game animals on road
 - 78 other animal on road

79 - other obstacles on the road

80 - darkness

81 - another vehicle which is gone

88888 - other causes

99999 - unknown

1.16Road type (ROADTYPE)

Table: ACCIDENT

Label: Road type

Valid date period: 2013-12-01

Mandatory variable: Yes

Range: 1 - 99999

Description:

The type of road at the final position of the involved vehicles. Road types are largely country specific, a general definition is given below.

Defined labels:

1 - principal arterial



2 - secondary arterial



3 - collector



4 - local



- 5 car park
- 6 private road
- 7 foot path
- 8 cycle, rambling path
- 9 traffic calmed area (speed limit 4 -7 kph)
- 10 unsealed road without pavement, earth road, gravel road

88888 - other

99999 - unknown

1.17Road surface (ROADSURF)

Table: ACCIDENT

Label: Road surface

Valid date period: 2014-01-01

Mandatory variable: Yes

Range: 1 - 99999

Description:

The type of road surface is coded here for the considered accident. For rails 88888 is coded.

The Variable was introduced in Member year 2014. Previous to this member year "66666 - not collected" is valid.

Defined labels:

- 1 asphalt
- 2 concrete
- 3 paving/cobble stones
- 4 sand/gravel
- 5 alternating pavement

66666 - not collected

88888 - other

99999 - unknown

1.18 Road condition (ROADCOND)

Table: ACCIDENT

Label: Road condition

Valid date period: 2013-12-01

Mandatory variable: Yes

Range: 1 - 99999

Description:

The state of the road surface at the time of the accident. If the road surface under the crashed vehicles is dry whilst the remainder of the road is wet, then this is a clear indication that the rain started only after the crash. Following, a more detailed definition of the different road condition:

'dry': no water or product of water present on the road surface. The road is completely dry.

'wet': water contained on the roadway surface. Remember it can be wet even if it's not raining.

'glare ice/glazed frost': Both thin and thick ice. 'Black ice' should also be noted here.

'slippery': can be heavy / light snow, snowy mud or other slippery condition, except for ice.

Defined labels:

1 - dry

2 - wet

3 - glare ice or glazed frost

4 - slippery

88888 - other

99999 - unknown

1.19 Lane separation (LANESEPAR)

Table: ACCIDENT

Label: Lane separation

Valid date period: 2018-08-28

Mandatory variable: Yes

Range: 1 - 99999

Description:

The type of lane separation is coded here for the considered accident.

In case of multiple matches it should be prioritised from top to bottom.

The Variable was introduced in Member year 2018. Previous to this member year "66666 - not collected" is valid.

Defined labels:

- 1 no separation / junction
- 10 physical separation, not further specified
- 11 guard rail: steel
- 12 guard rail: concrete
- 13 guard rail: wire ropes
- 14 Temporary separation (e.g. construction site)
- 15 other (e.g. wood)
- 20 Dimensional separation (Grass, central strip, traffic island)
- 30 road marking, not further specified
- 31 dashed line
- 32 solid line
- 33 solid/dashed line
- 34 double solid line
- 35 keep-out area
- 66666 not collected
- 77777 not applicable (e.g. one-way)
- 88888 other (e.g. alternating)
- 99999 unknown

1.20 Light condition (LIGHTCON)

Table: ACCIDENT

Label: Light condition

Valid date period: 2013-12-01

Mandatory variable: Yes

Range: 1 - 99999

Description:

Lighting conditions at the accident site at time of accident. 'dawn / twilight', when it is not complete daylight or darkness. 'electric light' at official night time but with lighting present such as street lamps that are fully switched on. If street lamps are present but not working or not turned on code as 'darkness'. "Sudden change' is coded if there is a change of lighting condition e.g. while exiting a tunnel into bright light (driver can be momentarily blinded).

Defined labels:

- 1 daylight
- 2 dawn / twilight
- 3 darkness
- 4 electric light
- 5 sudden change

99999 - unknown

1.21 Weather 1 (WEATHER1)

Table: ACCIDENT

Label: Weather 1

Valid date period: 2013-12-01

Mandatory variable: Yes

Range: 1 - 99999

Description:

Weather conditions at the accident site at time of accident.

Several weather conditions can be coded in the variables WEATHER1 and WEATHER2. There is no prioritization between these variables

Defined labels:

- 1 bright / dry
- 2 storm / gusty winds
- 3 rain
- 4 snow, hail
- 5 fog, haze
- 6 cloudy
- 88888 other
- 99999 unknown

1.22 Weather 2 (WEATHER2)

Table: ACCIDENT

Label: Weather 2

Valid date period: 2013-12-01

Mandatory variable: Yes

Range: 1 - 99999

Description:

Weather conditions at the accident site at time of accident.

Several weather conditions can be coded in the variables WEATHER1 and WEATHER2. There is no prioritization between these variables

Defined labels:

- 1 bright / dry
- 2 storm / gusty winds

- 3 rain
- 4 snow, hail
- 5 fog, haze
- 6 cloudy

77777 - not applicable

88888 - other

99999 - unknown

1.23Location (LOCATION)

Table: ACCIDENT

Label: Location

Valid date period: 2013-12-01

Mandatory variable: Yes

Range: 1 - 99999

Description:

Location indicates if the collision point of the accident is inside (urban) or outside (rural) of a built-up area.

Defined labels:

- 1 rural
- 2 urban

99999 - unknown

1.24 Accident Severity (ACCSEV)

Table: ACCIDENT

Label: Accident Severity

Valid date period: 2013-12-01

Mandatory variable: Yes

Range: 1 - 99999

Description:

Most severe injury of all participants in the accident based on injury severity coded by the police.

Defined labels:

- 1 no injuries (phase 1 only)
- 2 slight injuries
- 3 severe injuries
- 4 fatalities

99999 - unknown

1.25 PCM data available (PCMAVAIL)

Table: ACCIDENT

Label: PCM data available

Valid date period: 2022-01-01

Mandatory variable: Yes

Range: 1 - 2

Description:

It is coded if PCM data was successfully created for this accident and provided within the IGLAD PCM dataset.

Defined labels:

- 1 yes
- 2 no

1.26 Participant count (PARTCNT)

Table: ACCIDENT

Label: Participant count

Valid date period: 2025-01-01

Mandatory variable: Yes

Range: 0 - 100

Description:

This parameter gives the number of participants that were involved in the accident. The parameter is calculated automatically. Although the parameter was introduced in 2025, the previous data has also been recoded since 2013 and the information is therefore available for all IGLAD cases.

Defined labels:

_

1.27 Vehicle count (VEHICNT)

Table: ACCIDENT

Label: Vehicle count

Valid date period: 2025-01-01

Mandatory variable: Yes

Range: 0 - 100

Description:

This parameter gives the number of vehicles that were involved in the accident. The parameter is calculated automatically. Although the parameter was introduced in 2025, the previous data has also been recoded since 2013 and the information is therefore available for all IGLAD cases.

Defined labels:

_

1.28 Person count (PERSCNT)

Table: ACCIDENT

Label: Person count

Valid date period: 2025-01-01

Mandatory variable: Yes

Range: 0 - 100

Description:

This parameter gives the number of persons that were involved in the accident. The parameter is calculated automatically. Although the parameter was introduced in 2025, the previous data has also been recoded since 2013 and the information is therefore available for all IGLAD cases.

Defined labels:

_

1.29 Injured person count (INJRCNT)

Table: ACCIDENT

Label: Injured person count

Valid date period: 2025-01-01

Mandatory variable: Yes

Range: 0 - 100

Description:

This parameter gives the number of injured persons that were involved in the accident. The parameter is calculated automatically. Although the parameter was introduced in 2025, the previous data has also been recoded since 2013 and the information is therefore available for all IGLAD cases.

Defined labels:

_

2 Participant (PARTICIPANT)

The table "Participant" contains information about the vehicles and pedestrians involved in the accident. It also includes reconstruction and deformation data for each participant. Each participant is identified by its accident and participant number.

2.1 Accident number (CASENR)

Table: PARTICIPANT

Label: Accident number

Valid date period: 2013-12-01

Mandatory variable: Yes

Range: No information.

Description:

Unique number of accident.

The case number ensures the unequivocal allocation of a data Table within the database and is always the first variable to be indicated.

The format is required: [yy][XX][0000]

[yy] - the last 2 digits of the member year

[XX] - country of origin

[0000] - consecutive accident number

Example: 14AT0001

Defined labels:

-

2.2 Participant number (PARTNR)

Table: PARTICIPANT

Label: Participant number

Valid date period: 2013-12-01

Mandatory variable: Yes

Range: 1 - 99

Description:

Unique number of participant (vehicle or pedestrian) in an accident.

Defined labels:

_

2.3 Participant type (PARTTYPE)

Table: PARTICIPANT

Label: Participant type

Valid date period: 2013-12-01

Mandatory variable: Yes

Range: 1 - 99999

Description:

Each participant of the accident is either a pedestrian or a vehicle. In case of a vehicle, the type of the vehicle is coded. The following illustrates some typical examples of different vehicle types. In general the PARTTYPE of the vehicle should be decided on the structure, not on the use.

A sole trailer has to be coded as an object and must not be filled in this Table.

If car, truck, vehicle or trailer is parked and there is no occupant involved, it should be also handled as an object and not filled in this Table.

Defined labels:

1 – pedestrian (w/o any mobility equipment)



2 - (NON-POWERED) bicycle



3 - motorized two-wheeler (incl. seated scooters)



4 - motorized three-wheeler



5 - passenger car



6 - SUV



7 - light truck



8 - van



9 - bus



10 - truck



11 - truck with trailer



12 - tractor (without trailer)



13 - tractor with trailer (also with semitrailer only)



- 14 trackbound vehicle (train, tram et al.)
- 15 agricultural tractor



16 - animal driven carriages



17 - electric bicycle or tricycle



18 - POWERED standing scooter



19 – POWERED self-balancing personal transporter (without steering rod)







20 – POWERED self-balancing personal transporter with steering rod (Segway)



21 - POWERED non-self-balancing board



22 – Other NON-POWERED transportation device (skateboard, skates, kick scooter etc.)



88888 - other (e.g. powered/non-powered wheelchair)

99999 - unknown

2.4 Vehicle make (brand) (VEHMAKE)

Table: PARTICIPANT

Label: Vehicle make

Valid date period: 2013-12-01

Mandatory variable: Yes

Range: 1 - 99999

Description:

The vehicle manufacturer is specified here. For groups with several brands (manufacturers with several brands), the specification of the brand is decisive here. This parameter is not coded for pedestrians, powered or non-powered bicycles and tricycles, and personal transportation devices (standing scooters, skateboards etc.). Here, 77777 is applicable.

Defined labels:

- 1 Achilles
- 2 ACMA
- 3 Adler
- 4 AEG
- 5 Agrati
- 6 Agria
- 7 Alfa Romeo
- 8 Alfalancia
- 9 Alfasud
- 10 Alpine
- 11 Amelung
- 12 Anker
- 13 Aprilia
- 14 Ardie
- 15 ARGE (Audi, Porsche)
- 16 Aschersl.
- 17 Asia Motor
- 18 Audi
- 19 Audi Hungary
- 20 Audi NSU
- 21 Austin

- 22 Austin Rover
- 23 Autobuzul
- 24 Auto-Union
- 25 Auwärter
- 26 Avello
- 27 AWE
- 28 AZLK
- 30 Acura
- 31 Amc
- 32 Aro
- 33 Aston Martin
- 34 Austin Healey
- 35 Autobianchi
- 36 Aixam
- 37 Ashok Leyland
- 38 Abarth
- 39 Avon Cycles Limited
- 100 Barkas
- 101 Bastert
- 102 Batavus
- 103 Bauer
- 104 Bautz
- 105 Bayerische Autowerke
- 106 Beckmann
- 107 Beilhack
- 108 Belgarda
- 109 Benelli

- 110 Benford
- 111 Bentley
- 112 Berlin
- 113 Bertone
- 114 Betamotor
- 115 Bianchi
- 116 Binz
- 117 Bismarck
- 118 Bitter
- 119 BL Cars
- 120 Bleichert
- 121 BMW
- 122 BMW Alpina
- 123 Böhm
- 124 Borgward
- 125 Boschung
- 126 Bova
- 127 Bozzi
- 128 Brüsselb.
- 129 Bucher
- 130 Bücher
- 131 Buell
- 132 Büssing
- 133 BVG
- 134 Bedford
- 135 BMC
- 136 Bugatti

- 137 Buick
- 138 Bajaj
- 139 BEML
- 140 BYD
- 141 BHARAT BENZ
- 142 Baojun
- 143 Beijing
- 200 Cagiva
- 201 Carnielli
- 202 Caterpillar
- 203 Cemoto
- 204 Champion
- 205 Chiodra
- 206 Chrysler
- 207 Chrysler Dodge
- 208 Cimatti
- 209 Citroen
- 210 Cixi
- 211 Claeys
- 212 Clark
- 213 Clayson
- 214 Clerck
- 215 Commer
- 216 Cottbus
- 217 CPI
- 218 Cyrus
- 219 CZM

- 220 Cadillac
- 221 Caterham
- 222 Chery
- 223 Chevrolet
- 224 Case
- 225 Claas
- 226 Changan
- 227 Changhe
- 228 Changcheng
- 300 DA-B-LUEG
- 301 Dacia
- 302 Daelim
- 303 Daewoo
- 304 DAF
- 305 Daihatsu
- 306 Daimler-Benz / Daimler
- 307 DaimlerChrysler
- 308 DB
- 309 Dechentr.
- 310 Demm
- 311 Dessau
- 312 Deutsche P.
- 313 Deutz-Fahr
- 314 Diamond
- 315 DKW
- 316 Dodge
- 317 Doll

- 318 Ducati
- 319 Duerkopp
- 320 DWM
- 321 Datsun
- 322 Delorean
- 323 Detomaso
- 324 Diamond Reo / Reo
- 325 Dongfeng
- 326 Derby
- 327 DS Automobiles
- 328 Daimler Truck
- 400 EBAWE
- 401 Eicher
- 402 EMW
- 403 Eriba-Hym.
- 404 Esslinger
- 405 Evobus
- 407 EWK
- 408 Express
- 409 Eagle
- 500 Fahr
- 501 Fahrzeug- und Jagdwaffenwerk Suhl
- 502 FAKA
- 503 Falter
- 504 Fantic
- 505 FAR
- 506 Faun

- 507 Fendt
- 508 Ferrari
- 509 FFG
- 510 Fiat
- 511 Fiat-Lancia
- 513 FMR
- 514 Force Motors
- 515 Ford
- 516 FSC
- 517 FSM
- 518 FSO
- 519 Fuji Heavy
- 520 Fuldamobil
- 521 Freightlin / White
- 522 FWD
- 526 Furia
- 527 FAW
- 528 Foton
- 600 Gadebusch
- 601 GAS
- 602 Gazelle
- 603 Geier
- 604 Generic Motors
- 605 Giesstechnik
- 606 GJLS
- 607 Glas
- 608 GM

- 609 GM Daewoo (ROK)
- 610 GMC
- 611 Göbel
- 612 Goldberg
- 613 Goliath
- 614 Göricke
- 615 Gritz-Kays
- 616 Gutbrod
- 617 Grumman
- 618 Geely
- 700 Hainan Su
- 701 Hanomag
- 702 Harley-Davidson
- 703 Havelberg
- 704 Hecker
- 705 Heidemann
- 706 Heinkel
- 707 Heisteel
- 708 Heitmann
- 709 Henschel
- 710 Hercules
- 711 Hoffmann
- 712 Holder
- 713 Honda
- 714 Honda Thailand
- 715 Horex
- 716 Hummer

- 717 Hyosung
- 718 Hyundai
- 719 Holden
- 720 Hero Motors
- 721 Hero Cycles
- 722 HMT
- 723 HERO HONDA
- 724 HINDUSTAN MOTORS
- 725 Humber Limited
- 726 Haval
- 727 Haima
- 728 Howo
- 800 IBC (Opel)
- 801 IFA
- 802 IHC
- 803 Ikarus
- 804 Ind.D.Mot.
- 805 Innocenti
- 806 Intercycle
- 807 Interprin.
- 808 Intr.Auto.
- 809 Invacare
- 810 Isuzu
- 811 ITALJET
- 812 Italvelo
- 813 Itteco
- 814 Iveco Fiat

- 815 Iveco Ford
- 816 Iveco-Magirus
- 817 IWK
- 818 Imperial
- 819 Infiniti
- 820 Iveco / Irisbus
- 900 Jaguar
- 901 Jaswa
- 902 Jeep
- 903 Jelcz
- 904 Jenbach
- 905 Jikov
- 906 John Deere
- 907 Jensen
- 908 JAC
- 909 Jiangling
- 1000 Kälble
- 1001 Kama
- 1002 Kanuni
- 1003 Karosa
- 1004 Kässbohrer
- 1005 Kawasaki
- 1006 KHD
- 1007 Kia
- 1008 Kinetic
- 1009 Kleinschn.
- 1010 Komatsu

- 1011 Krauss-Maffay
- 1012 Kreidler
- 1013 Krements.
- 1014 Krupp
- 1015 KTM
- 1016 Kwang Yang
- 1017 Kynast
- 1018 Kenworth
- 1019 Koenigsegg
- 1020 Kymco
- 1100 Lada
- 1101 Lafaro
- 1102 Lamborghini
- 1103 Lancia
- 1104 Land Rover
- 1105 Laverda
- 1106 LDV
- 1107 Leipzig
- 1108 Lexus
- 1109 Leyland
- 1110 Liaz
- 1111 Lichatsch.
- 1112 Liebherr
- 1113 Linde
- 1114 Lloyd
- 1115 Lotus
- 1116 Lincoln

- 1117 Lindtner
- 1200 Magirus-Deutz
- 1201 Mahindra & Mahindra
- 1202 Maico
- 1203 Malaguti
- 1204 MAM
- 1205 MAN
- 1206 Manderbach
- 1207 Manurhin
- 1208 Mars
- 1209 Maruti
- 1210 MASE
- 1211 Maserati
- 1212 Massey-Ferguson
- 1213 Matra
- 1214 Mazda
- 1215 MBA
- 1216 MBK
- 1217 MCC Smart
- 1218 Meister
- 1219 Melkus
- 1220 Mercedes
- 1221 Mercedes-Benz
- 1222 Met.Casal
- 1223 MG
- 1224 MIAG
- 1225 Miele

- 1226 Minsk
- 1227 Mitsubishi
- 1228 Mitsubishi Niederlande
- 1229 Mitsubishi, Volvo
- 1230 Montagnoli
- 1231 Montesa
- 1232 Morris
- 1233 Mot. Iberic
- 1234 Moto BM
- 1235 Moto Morini
- 1236 Moto Vespa
- 1237 Motobecane
- 1238 Moto-Guzzi
- 1239 Motoporter
- 1240 Motovelo
- 1241 MSA
- 1242 Multicar
- 1243 MUZ
- 1244 MZ
- 1245 Mack
- 1246 Maybach
- 1247 McLaren
- 1248 Mercury
- 1249 Merkur
- 1250 Mini
- 1251 Morgan
- 1300 Nacional

- 1301 Neckarauto
- 1302 Neubrand.
- 1303 Nissan
- 1304 Nissan Europe (F)
- 1305 NSU
- 1306 NWF
- 1307 Nac / Nanjing
- 1308 Neoplan
- 1309 Norton
- 1310 Navistar / Intharv
- 1311 New Holland
- 1400 O und K
- 1401 Oberlicht.
- 1402 Oldsmobil
- 1403 Oltcit
- 1404 OM
- 1405 Opel
- 1406 OSI
- 1407 Ostner
- 1408 ÖAF
- 1500 Pamag
- 1501 Panther
- 1502 Patria
- 1503 Peripoli
- 1504 Peugeot
- 1505 Pfau
- 1506 PGH

- 1507 Phaenomen
- 1508 P-H-Bleich
- 1509 Piaggio
- 1510 Piazza
- 1511 Pininfarina
- 1512 Pluvier
- 1513 Poettinger
- 1514 Poppe
- 1515 Porsche
- 1516 Potsdam
- 1517 Povazske
- 1518 Progress
- 1519 Proton
- 1520 Peterbilt
- 1521 Plymouth
- 1522 Pontiac
- 1523 Puch
- 1600 Quattro (AUDI)
- 1700 Rabeneick
- 1701 RAF
- 1702 Reform
- 1703 Renault
- 1704 Rewaco
- 1705 Rex
- 1706 Riedel
- 1707 Rixe
- 1708 Rizzato

- 1709 RMW
- 1710 Robur
- 1711 Röhr
- 1712 Rover
- 1713 Rover (GB)
- 1714 Ruthemeyer
- 1715 Rybinsk
- 1716 Rolls-Royce
- 1717 Rieju
- 1718 Royal Enfield
- 1719 Roewe
- 1800 Saab
- 1801 Sachs
- 1802 Sachsenr.
- 1803 San Yang
- 1804 Santana
- 1805 SAS
- 1806 Saviem
- 1807 Scania
- 1808 Schlüter
- 1809 Schoenebeck Traktorenwerke
- 1810 Schörling
- 1811 SE
- 1812 Seat
- 1813 Semi
- 1814 Siatra
- 1815 Simca

- 1816 Simson
- 1817 Sinfac
- 1818 Skoda
- 1819 Smart
- 1820 Solaris (PL)
- 1821 Solo
- 1822 Sparta
- 1823 Spatz
- 1824 Spliess
- 1825 Ssangyong
- 1826 Staiger
- 1827 Standard M
- 1828 Standex
- 1829 Stasis
- 1830 Steyr
- 1831 Steyr-Puch
- 1832 Still
- 1833 Stolberger
- 1834 Stutenbeau
- 1835 Südwerke
- 1836 Subaru
- 1837 Suhl
- 1838 Superia
- 1839 Suzuki
- 1840 Saic
- 1841 Saturn
- 1842 Setra

- 1843 Sterling
- 1844 Swaraj Mazda
- 1845 Scion
- 1846 Scooters India Limited
- 1900 Tai.Golden
- 1901 Talbot
- 1902 Tata Motors
- 1903 Tatra
- 1904 Testi
- 1905 Thurmann
- 1906 Thurner
- 1907 Tokaido
- 1908 Tomos
- 1909 Tornax
- 1910 Torpedo
- 1911 Toyo Kogyo
- 1912 Toyota
- 1913 Triumph
- 1914 Think
- 1915 Trabant
- 1916 TVR
- 1917 TVS
- 1918 Tesla
- 2000 UAZ
- 2001 Ural
- 2002 UT
- 2003 Uzina

- 2100 Vaterland
- 2101 Vauxhall
- 2102 VAZ
- 2103 Venus
- 2104 Vespa
- 2105 Victoria
- 2106 Vidal
- 2107 Vitkovice
- 2108 Volk
- 2109 Volvo
- 2110 VW
- 2111 VW-MAN
- 2200 Waltersh.
- 2201 Wartburg
- 2202 Westfield
- 2203 Wiener2
- 2204 Willys
- 2205 Wuling
- 2400 Yamaha
- 2401 Yugo
- 2500 Zaklady
- 2501 Zanetti
- 2502 Zastava
- 2503 Zetor
- 2504 Zettelmeyer
- 2505 ZIL
- 2506 Zündapp

2507 - ZVL

2508 - Zweirad-Union

2509 - ZZR

2510 - Zotye

77777 - not applicable

88888 - other

99999 - unknown

2.5 Vehicle model (MODEL)

Table: PARTICIPANT

Label: Vehicle model

Valid date period: 2013-12-01

Mandatory variable: Yes

Range: No information.

Description:

The model of the vehicle. Should be the official label given by the manufacturer.

77777 - not applicable

99999 - unknown

Defined labels:

_

2.6 Registration year (REGYEAR)

Table: PARTICIPANT

Label: Registration year

Valid date period: 2013-12-01

Mandatory variable: Yes

Range: 1900 - 2099

Description:

Year of first registration. If the exact date is unknown, the earliest date of the vehicle model or at least the model year should be investigated (YYYY). This parameter is not coded for pedestrians, powered or non-powered bicycles and tricycles, and personal mobility devices (standing scooters, skateboards etc.). Here, 77777 is applicable.

Defined labels:

77777 - not applicable

99999 - unknown

2.7 Vehicle mass (VEHMASS)

Table: PARTICIPANT

Label: Vehicle mass

Valid date period: 2013-12-01

Mandatory variable: Yes

Range: 1 - 99999

Description:

Vehicle mass is the curb weight (coded in kilogram). The curb weight of passenger vehicles and motorized two-wheelers include the content of the fuel tank. In case of trucks the curb weight includes 75kg for the driver. A trailer, if attached to the vehicle, is not taken into account in the curb weight. The mass should be coded only for vehicles. The mass of a pedestrian has to be coded in OCCUPANT table and here as code 77777-not applicable.

Defined labels:

77777 - not applicable

99999 - unknown

2.8 Gross vehicle weight (GVWEIGHT)

Table: PARTICIPANT

Label: Gross vehicle weight

Valid date period: 2022-01-01

Mandatory variable: Yes

Range: 1 - 999999

Description:

The Gross Vehicle Weight (GVW, coded in kilograms) is stated according to the registration paper of the vehicle.

A trailer, if attached to the vehicle, is not taken into account.

The variable has to be coded for all vehicles that are officially registered and that have a number plate (e.g. car, SUV, light truck, van, truck, bus, motorcycle with more than 10 KW).

For cases before 2021, which cannot be recoded by the Data Provider, the code 666666 is applicable.

If the exact GVW is not known, a code with the applicable mass group should be entered.

For pedestrians, bicycles, trackbound vehicle, animal driven carriages, electric bicycle or tricycle, personal mobility devices, the code 777777 is used.

Defined labels:

1 - up to 3.500kg

2 - more than 3.500kg and up to 5.000kg

3 - more than 5.000kg and up to 12.000kg

4 – more than 12.000kg

66666 - parameter not collected for this IGLAD Phase (Phase I to IV/2020)

77777 - not applicable

99999 – unknown

2.9 Vehicle engine type (ENGINE)

Table: PARTICIPANT

Label: Vehicle engine type

Valid date period: 2013-12-01

Mandatory variable: Yes

Range: 1 - 99999

Description:

The type of propulsion technology / fuel used for the engine.

Defined labels:

- 1 gasoline
- 2 diesel
- 3 flexible fuel engine
- 4 electric engine
- 5 liquid gas
- 6 gasoline / liquid gas
- 7 gasoline/ CNG
- 8 hybrid gasoline/electricity
- 9 CNG
- 10 hybrid diesel/electricity
- 11 hydrogen
- 12 hybrid nitrogen/electricity
- 13 nitrogen/gasoline
- 14 nitrogen/gasoline/electricity
- 15 fuel cell/nitrogen
- 16 fuel cell/gasoline
- 17 fuel cell/methanol

18 - fuel cell/ethanol

19 - hybrid flexible fuel/electricity

20 - methane

21 - gasoline/methane

22 - hybrid CNG/electricity

23 - gasoline / ethanol

77777 - not applicable

88888 - other

99999 - unknown

2.10 Vehicle engine power (POWER)

Table: PARTICIPANT

Label: Vehicle engine power

Valid date period: 2013-12-01

Mandatory variable: Yes

Range: 1 - 1000; 99999

Description:

The power of the vehicle's engine (coded in kilo-Watt, kW) is stated according to the registration paper. In case of older vehicles this information may still be shown in horse power (HP). Convert HP to kW, where kW = HP/1.36). This parameter is not coded for pedestrians, powered or non-powered bicycles and tricycles, and personal mobility devices (standing scooters, skateboards etc.). Here, 77777 is applicable.

Defined labels:

77777 - not applicable

99999 - unknown

2.11 Number of seats (SEATS)

Table: PARTICIPANT

Label: Number of seats

Valid date period: 2013-12-01

Mandatory variable: Yes

Range: 1 – 200; 99999

Description:

If participant is a vehicle, this is the total number of seats in the vehicle (also not occupied seats). Otherwise, 'not applicable' is coded. For trams and trains the total number is necessary.

Defined labels:

77777 - not applicable

99999 - unknown

2.12 Existence and damage of trailer (TRAILER)

Table: PARTICIPANT

Label: Existence and damage of trailer

Valid date period: 2021-01-01

Mandatory variable: Yes

Range: 0 - 99999

Description:

This variable indicates whether a trailer was attached to the vehicle during the accident. This includes usual trailers as well as semi-trailers. In addition to the information about the existence of a trailer, its damage status is also coded.

This variable was only introduced in Phase IV / Member Year 2020 and is not available for the previous IGLAD cases. Previous to this member year "66666 - parameter not collected for this IGLAD Phase (Phase I to III)" is valid.

Defined labels:

- 1 trailer / semi-trailer attached, n.f.s.
- 2 no trailer / semi-trailer
- 3 trailer / semi-trailer attached, not damaged
- 4 trailer / semi-trailer attached, damaged

66666 - parameter not collected for this IGLAD Phase (Phase I to III)

77777 - not applicable (pedestrian, bicycle, or electric micro vehicle)

99999 - unknown

2.13 Speed limit (VLIM)

Table: PARTICIPANT

Label: Speed limit

Valid date period: 2015-01-01

Mandatory variable: Yes

Range: 0 - 99999

Description:

The speed limit is defined as the maximum permitted speed in km/h at the road of the accident. General speed restrictions should also be entered here.

If there are no restrictions 77777 should be coded.

If the speed limit is unknown 99999 should be coded.

The variable was introduced in Member year 2015. Previous to this member year "66666 - not collected" is valid.

Defined labels:

66666 - not collected

77777 - no speed limit

99999 - unknown

2.14 Primary collision - opponent (OPPON1)

Table: PARTICIPANT

Label: Primary collision - opponent

Valid date period: 2013-12-01

Mandatory variable: Yes

Range: 1 - 99999

Description:

The opponent of the primary collision. If the opponent is a vehicle or pedestrian, the corresponding participant number of the opponent is coded. Otherwise, if opponent is an object or animal, one of the codes 100 and above are used (see the format section). For simplification, only the primary and secondary collisions are coded. If there are more than two collisions, the two most severe collisions are coded. Parked trailers without Truck or Tractor has to be coded as an object.

Note: A "parked" car is a standing car without any people inside and will be coded as an object. A standing car with people inside will not be coded as "parked" but as a participant "standing/waiting". A rolling car without a driver will be coded as a participant.

Defined labels:

- 1 Participant 1
- 2 Participant 2
- 3 Participant 3
- 4 Participant 4
- 5 Participant 5
- 6 Participant 6
- 7 Participant 7

- 8 Participant 8
- 9 Participant 9
- 10 Participant 10
- 100 animal
- 101 object on road
- 102 road surface
- 103 sidewalk/bicycle lane
- 104 other paved road
- 105 roadside
- 106 ejected occupant
- 107 guardrail
- 108 traffic sign
- 109 traffic light
- 110 pole
- 111 tree
- 112 rails
- 113 wall
- 114 water
- 77777 not applicable
- 88888 other
- 99999 unknown

2.15 Primary collision - opponent collision (NROPPON1)

Table: PARTICIPANT

Label: Primary collision - opponent collision

Valid date period: 2013-12-01

Mandatory variable: Yes

Range: 0 - 99999

Description:

This is the number of the collision of the opponent (primary or secondary) and can be used to match collisions between two collided participants. The opponent itself is coded in the previous variable "Primary collision – opponent". If the collision of the opponent is neither his primary nor secondary collision but the third (or more) collision, 3 is coded.

Defined labels:

- 0 no collision (at all)
- 1 primary collision
- 2 secondary collision
- 3 third or more (not documented) collision

77777 - not applicable

99999 - unknown

2.16 Primary collision - CDC/TDC Force Direction (CDC1DIRE)

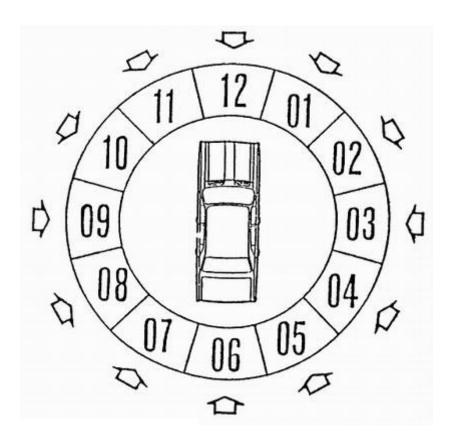
Table: PARTICIPANT

Label: Primary collision - CDC/TDC Force Direction

Valid date period: 2014-01-01

Mandatory variable: Yes

Range: No information.



Description:

The principal direction of force is coded that caused the damage on the vehicle according to CDC 1 & 2. This direction is equal to the direction of the change of momentum of the impact analysis. The coding is conducted according the o'clock direction in 30 deg steps whereas the 12 o'clock direction represents a force direction front to rear parallel to the longitudinal axis of the vehicle.

For trucks the TDC (SAE J1301) should be used instead, but also coded within the CDC variables.

CDC1DIRE and CDC1AREA should also be coded for pedestrians, two-wheelers and electric micro vehicles, all further CDC values should be coded than as "not applicable".

The entry of "00" indicates that the impact is not horizontal, as in a rollover or undercarriage type impact.

00 - impact is not horizontal

01 - 01 (+30°)

- 02 02 (+60°)
- 03 03 (+90°)
- 04 04 (+120°)
- 05 05 (+150°)
- 06 06 (+180°)
- 07 07 (-150°)
- 08 08 (-120°)
- 09 09 (-90°)
- 10 10 (-60°)
- 11 11 (-30°)
- 12 12 (0°)
- 13 Intra-unit force (TDC only)
- 77 not applicable
- 99 unknown

Defined labels:

-

2.17 Primary collision - CDC/TDC Area of Deformation (CDC1AREA)

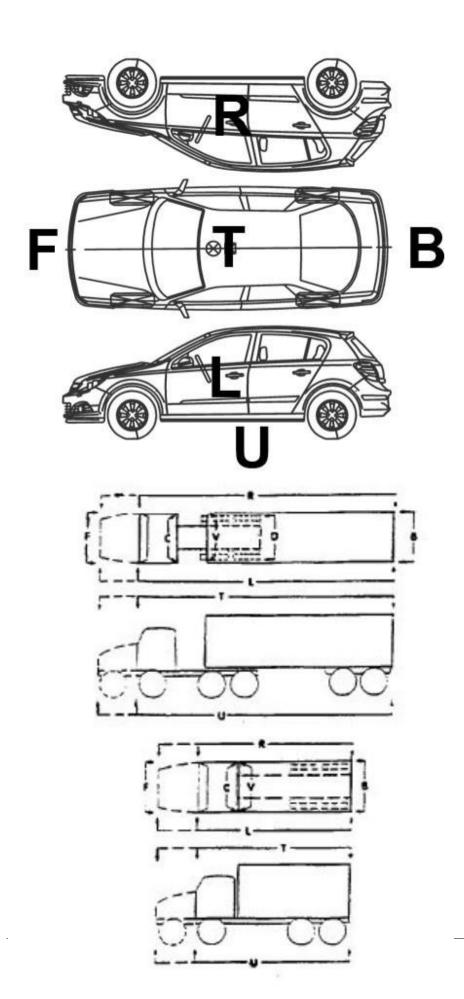
Table: PARTICIPANT

Label: Primary collision - CDC/TDC Area of Deformation

Valid date period: 2014-01-01

Mandatory variable: Yes

Range: No information.



Description:

The CDC1AREA codes the main deformed vehicle area according to CDC 3.

For trucks the TDC (SAE J1301) should be used instead, but also coded within the CDC variables.

CDC1DIRE and CDC1AREA should also be coded for pedestrians, two-wheelers and electric micro vehicles, all further CDC values should be coded than as "not applicable".

- F Front
- R Right Side
- B Back (rear or rear of trailer or straight truck)
- L Left Side
- D Back (rear of tractor) (TDC only)
- C Rear of cab (TDC only)
- V Front of Cargo Area (TDC only)
- T Top
- U Undercarriage
- 7 not applicable
- 9 unknown

Defined labels:

_

2.18 Primary collision - CDC/TDC Specific longitudinal or lateral area (CDC1LONG)

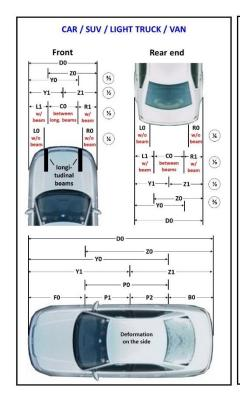
Table: PARTICIPANT

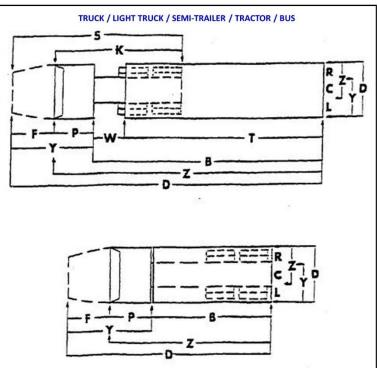
Label: Primary collision - CDC/TDC Specific longitudinal or lateral area

Valid date period: 2014-01-01

Mandatory variable: Yes

Range: No information.





Description:

The CDC1LONG codes the specific horizontal location of the damage.

For trucks the TDC (SAE J1301) should be used instead, but also coded within the CDC variables.

It must not be coded for pedestrians and 2wheeler.

CDC:

D0 - Distributed - side or end

L0 - Left - front or rear - w/o beam

L1 - Left - front or rear - w/ beam

C0 - Centre - front or rear - betw. long. beams

R0 - Right – front or rear - w/o beam

R1 - Right – front or rear - w/ beam

- F0 Side Front left or right
- P0 Side Centre Section left or right
- P1 Side Centre Section left or right betw. A-B pillar
- P2 Side Centre Section left or right betw. B-C pillar
- B0 Side Rear left or right
- Y0 Side or End F+P or L+C
- Y1 Side or End F+P or L+C first 2/3
- Z0 Side or End B+P or R+C
- Z1 Side or End B+P or R+C first 2/3
- 77 not applicable
- 99 unknown

TDC:

- L Left
- C Center
- R Right
- F Front (Left or right, Top or Bottom)
- P Cab
- W Rear of cab in front of semitrailer
- K Tractor (P + W)
- S Tractor (F + P + W)
- B Rear of cab to rear of trailer or cargo area
- T Trailer
- Y F + P or L + C
- Z B + P or R + C
- D Distributed (F+P+B or L+C+R)
- 77 not applicable

99 - unknown

Defined labels:

_

2.19 Primary collision - CDC/TDC Specific vertical area (CDC1VERT)


Table: PARTICIPANT

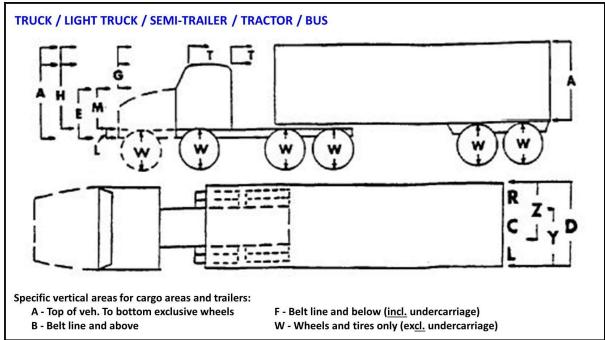
Label: Primary collision - CDC/TDC Specific vertical area

Valid date period: 2014-01-01

Mandatory variable: Yes

Range: No information.





Description:

The CDC1VERT codes the specific Vertical or Lateral Location of Deformation and Classification Code.

For trucks the TDC (SAE J1301) should be used instead, but also coded within the CDC variables.

It must not be coded for pedestrians and 2wheeler.

Vertical location

- A All
- H Top of Frame to top of Vehicle
- E Everything below Belt Line

G - Belt Line and Above

ivi - ivilddie—top of frame to beit line
L - Bottom/top of frame (incl. undercarriage)
W - Below undercarriage level (wheels and tyres only)
Lateral location
D - Distributed
L - Left
C - Center
R - Right
Y - L and C
Z - R and C
TDC only
T - Everything above cab (TDC only)
B - Belt line and above (cargo areas and trailers) (TDC only)
F - Belt line and below (incl. undercarriage) (cargo areas and trailers) (TDC only)
7 - not applicable
9 - unknown
Defined labels:
-
2.20Primary collision - CDC/TDC Type of damage distribution (CDC1TYPE)
Table: PARTICIPANT

Label: Primary collision - CDC/TDC Type of damage distribution

Valid date period: 2014-01-01

Mandatory variable: Yes

Range: No information.

Туре	Classification
Wide impact Area	W
Narrow Impact Area	N
Sidewipe	S
Rollover (includes rolling onto side)	0
Corner (extends from corner to	
= < 16in (410mm)	E
Conversion in impact type	
Requires multiple CDC	K
No residual Deformation	U

Description:

The CDC1TYPE defines the type of impact.

For trucks the TDC (SAE J1301) should be used instead, but also coded within the CDC variables.

It must not be coded for pedestrian and 2wheeler.

- W Wide impact Area
- N Narrow Impact Area
- S Sideswipe
- O Rollover (includes rolling onto side)
- A Overhanging structures (inverted step)
- E Corner (extends from corner to = 16 in [410mm])
- K Conversion in impact type (requires multiple CDC)
- U No residual Deformation

R - Override (TDC only)

7 - not applicable

9 - unknown

Defined labels:

-

2.21 Primary collision - CDC/TDC Maximum extent of penetration (CDC1EXTT)

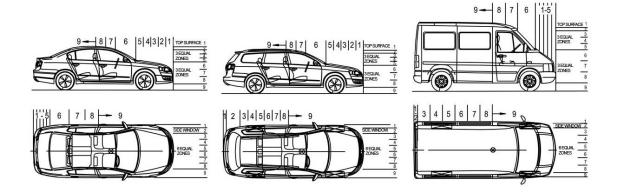
Table: PARTICIPANT

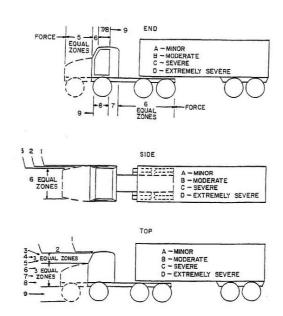
Label: Primary collision - CDC/TDC Maximum extent of penetration

Valid date period: 2014-01-01

Mandatory variable: Yes

Range: No information.





The degree of deformation is determined for different vehicle types with the use of the following figures. The degree of deformation is the differential between the zone in which the main intrusion ends and the zone in which it starts (max. value = 9). Always 1 is added to the result. Example: Damage starts in zone 1 and ends in zone 8. The difference is 7 and the degree of deformation is 8.

For trucks the TDC (SAE J1301) should be used instead, but also coded within the CDC variables.

It must not be coded for pedestrians and 2wheeler.

77 - not applicable

99 - unknown

TDC only:

A - Crushing or shifting of structural members or rear axle assembly up to the limit of 410 mm (16 in). Puncturing side walls or top up to 410 mm (16 in) in diameter.

B - Crushing or shifting of structural members, or the rear axle assembly, greater than 410 mm (16 in), and not exceeding 810 mm (32 in).

Puncturing of the sidewalls or top greater than 410 mm (16 in) and not exceeding 810 mm (32 in) in diameter. Also included are sidewall seam (joint) failures, that no more than two seams are involved.

Trailer or a cargo area bowing is limited to a maximum of 200 mm (8 in).

C - Any damage above the limit of B providing that no more than 25 % of the sidewall/top areas are punctured or torn open. Trailer or cargo area bowing is limited to a maximum of 410 mm (16 in).

D - All damage above the limits of C to total distraction of the trailer/cargo area.

X - May only be used when all is preceding characters are nines as described in 3.1 (SAE J1301)

Defined labels:

-

2.22 Primary collision - CDC/TDC Maximum extent of penetration (%) (CDC1PERC)

Table: PARTICIPANT

Label: Primary collision - CDC/TDC Maximum extent of penetration in percent

Valid date period: 2014-01-01

Mandatory variable: Yes

Range: 0 - 999

Description:

The deformation percentage is coded in relation to the vehicle length, width or height, depending on the direction of collision. In this connection it should be noted that the total width or height of the vehicle is always 100%, whereas the total vehicle length equals 200%. The 100% base for intrusions from the front or rear is thus half the vehicle length. Where deformations exceed 99% a 99 is coded.

For trucks the TDC (SAE J1301) should be used instead, but also coded within the CDC variables.

It must not be coded for pedestrians and 2wheeler.

777 - not applicable

999 - unknown

Defined labels:

-

2.23 Primary collision - driving speed (INISPEED1)

Table: PARTICIPANT

Label: Primary collision - driving speed

Valid date period: 2013-12-01

Mandatory variable: Yes

Range: 0 - 99999

Description:

The driving speed is defined as the speed in km/h before a critical situation was recognised. In case of the primary collision it is identical with the so-called initial braking speed or the speed at which reaction occurred; in subsequent collisions it is identical with the coasting speed of the preceding collision.

Variables from reconstruction are based on calculations. The accuracy of each variable should be the best estimation.

Defined labels:

99999 - unknown

2.24 Primary collision - mean deceleration (DECEL1)

Table: PARTICIPANT

Label: Primary collision - mean deceleration

Valid date period: 2013-12-01

Mandatory variable: Yes

Range: -999 – 200; 99999

Description:

The mean braking deceleration DECEL1 is coded in m/s2 * 10 before the crash. If the vehicle was accelerated before the collision, DECEL1 is negative.

Example: The entry for a deceleration of 8.3 m/s2 is 83 and the entry for an acceleration of 1.0 m/s2 is -10

Mainly the start point should be the speed at the point of the critical situation. If vehicle is decelerating before braking and if no braking the same like the collision speed.

Variables from reconstruction are based on calculations. The accuracy of each variable should be the best estimation.

Defined labels:

77777 - not applicable (only for pedestrians)

99999 - unknown

2.25 Primary collision - deceleration distance (DECDIST1)

Table: PARTICIPANT

Label: Primary collision - deceleration distance

Valid date period: 2013-12-01

Mandatory variable: Yes

Range: 0 - 5000; 99999

Description:

The deceleration distance used for reconstruction is coded from the initial braking position to the collision point. The deceleration distance is shown in m * 10.

Example: The entry for a deceleration distance of 8.3 m is 83.

Response time and steering time are not considered.

Variables from reconstruction are based on calculations. The accuracy of each variable should be the best estimation.

Defined labels:

77777 - not applicable (only for pedestrians)

99999 - unknown

2.26 Primary collision - delta angle (DEFANG1)

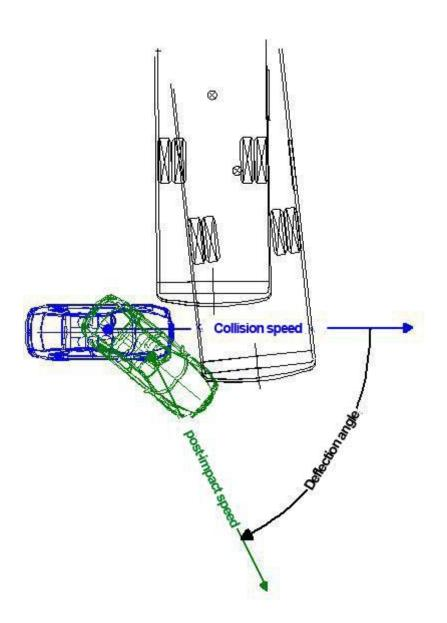
Table: PARTICIPANT

Label: Primary collision - delta angle

Valid date period: 2013-12-01

Mandatory variable: Yes

Range: -360 - 99999



Delta angle is the change of the angle (deflection angle) during the collision, or the difference in degrees between the vehicle collision run-in and run-out angles. Anti-clockwise changes in angle are coded as positive (+) values, those in the clockwise direction as negative (-) values.

For pedestrians the delta angle is also between the direction of collision speed and the direction of the post-impact speed of the pedestrian, but both projected on the road surface (x and y plane).

Variables from reconstruction are based on calculations. The accuracy of each variable should be the best estimation.

Defined labels:

77777 - not applicable (for pedestrians and participants w/o collision)

99999 - unknown

2.27 Primary collision - collision speed (COLSPEED1)

Table: PARTICIPANT

Label: Primary collision - collision speed

Valid date period: 2013-12-01

Mandatory variable: Yes

Range: 0 - 99999

Description:

Speed of the vehicle in km/h at the time of collision.

Variables from reconstruction are based on calculations. The accuracy of each variable should be the best estimation.

Defined labels:

77777 - not applicable (only for participants w/o collision)

99999 - unknown

2.28 Primary collision - delta-v (DELTAV1)


Table: PARTICIPANT

Label: Primary collision - delta-v

Valid date period: 2013-12-01

Mandatory variable: Yes

Range: 0 - 99999



The Delta-v is the vector difference between immediate post-crash and pre-crash velocity. It is coded in km/h.

When a rider ejects from a motorcycle, delta-v is coded for the motorcycle only.

Variables from reconstruction are based on calculations. The accuracy of each variable should be the best estimation.

Defined labels:

77777 - not applicable (for pedestrians and participants w/o collision)

99999 - unknown

2.29 Primary collision - EES (EES1)

Table: PARTICIPANT

Label: Primary collision - EES

Valid date period: 2013-12-01

Mandatory variable: Yes

Range: 0 - 99999

The energy equivalent speed (EES) is calculated from the energy balance and is coded in km/h. When a rider ejects from a motorcycle, EES is coded for the motorcycle only.

For pedestrians or bicycles '77777 - not applicable' must be coded.

Variables from reconstruction are based on calculations. The accuracy of each variable should be the best estimation.

Defined labels:

77777 - not applicable

99999 - unknown

2.30 Secondary collision - opponent (OPPON2)

Table: PARTICIPANT

Label: Secondary collision - opponent

Valid date period: 2013-12-01

Mandatory variable: Yes

Range: 1 - 99999

Description:

The opponent of the primary collision. If the opponent is a vehicle or pedestrian, the corresponding participant number of the opponent is coded. Otherwise, if opponent is an object or animal, one of the codes 100 and above are used (see the format section). For simplification, only the primary and secondary collisions are coded. If there are more than two collisions, the two most severe collisions are coded. Parked trailers without Truck or Tractor has to be coded as an object.

Note: A "parked" car is a standing car without any people inside and will be coded as an object. A standing car with people inside will not be coded as "parked" but as a participant "standing/waiting". A rolling car without a driver will be coded as a participant.

Defined labels:

- 1 Participant 1
- 2 Participant 2
- 3 Participant 3
- 4 Participant 4
- 5 Participant 5
- 6 Participant 6
- 7 Participant 7
- 8 Participant 8
- 9 Participant 9
- 10 Participant 10
- 100 animal
- 101 object on road
- 102 road surface
- 103 sidewalk/bicycle lane
- 104 other paved road
- 105 roadside
- 106 ejected occupant
- 107 guardrail
- 108 traffic sign
- 109 traffic light
- 110 pole
- 111 tree
- 112 rails
- 113 wall
- 114 water
- 77777 not applicable
- 88888 other

99999 - unknown

2.31 Secondary collision - opponent collision (NROPPON2)

Table: PARTICIPANT

Label: Secondary collision - opponent collision

Valid date period: 2013-12-01

Mandatory variable: Yes

Range: 0 - 99999

Description:

This is the number of the collision of the opponent (primary or secondary) and can be used to match collisions between two collided participants. The opponent itself is coded in the previous variable "Primary collision – opponent". If the collision of the opponent is neither his primary nor secondary collision but the third (or more) collision, 3 is coded.

Defined labels:

- 0 no collision (at all)
- 1 primary collision
- 2 secondary collision
- 3 third or more (not documented) collision

77777 - not applicable

99999 - unknown

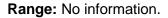
2.32 Secondary collision - CDC/TDC Force Direction (CDC2DIRE)

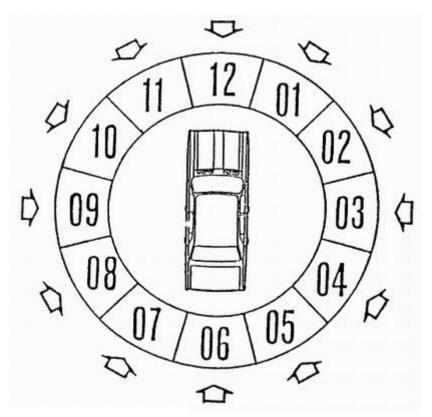
Table: PARTICIPANT

Label: Secondary collision - CDC/TDC Force Direction

Valid date period: 2014-01-01

Mandatory variable: Yes





The principal direction of force is coded that caused the damage on the vehicle according to CDC 1 & 2. This direction is equal to the direction of the change of momentum of the impact analysis. The coding is conducted according the o'clock direction in 30 deg steps whereas the 12 o'clock direction represents a force direction front to rear parallel to the longitudinal axis of the vehicle.

For trucks the TDC (SAE J1301) should be used instead, but also coded within the CDC variables.

CDC2DIRE and CDC2AREA should also be coded for pedestrians, two-wheelers and electric micro vehicles, all further CDC values should be coded than as "not applicable".

The entry of "00" indicates that the impact is not horizontal, as in a rollover or undercarriage type impact.

00 - impact is not horizontal

01 - 01 (+30°)

02 - 02 (+60°)

03 - 03 (+90°)

04 - 04 (+120°)

05 - 05 (+150°)

06 - 06 (+180°)

07 - 07 (-150°)

08 - 08 (-120°)

09 - 09 (-90°)

10 - 10 (-60°)

11 - 11 (-30°)

12 - 12 (0°)

13 - Intra-unit force (only TDC)

77 - not applicable

99 - unknown

Defined labels:

-

2.33 Secondary collision - CDC/TDC Area of Deformation (CDC2AREA)

Table: PARTICIPANT

Label: Secondary collision - CDC/TDC Area of Deformation

Valid date period: 2014-01-01

Mandatory variable: Yes

Range: No information.

Description:

The CDC2AREA codes the main deformed vehicle area according to CDC 3.

For trucks the TDC (SAE J1301) should be used instead, but also coded within the CDC variables.

CDC2DIRE and CDC2AREA should also be coded for pedestrians, two-wheelers and electric micro vehicles, all further CDC values should be coded than as "not applicable".

- F Front
- R Right Side
- B Back (rear or rear of trailer or straight truck)
- L Left Side
- D Back (rear of tractor) (only TDC)
- C Rear of cab (only TDC)
- V Front of Cargo Area (only TDC)
- T Top
- U Undercarriage
- 7 not applicable
- 9 unknown

Defined labels:

_

2.34 Secondary collision - CDC/TDC Specific longitudinal or lateral area (CDC2LONG)

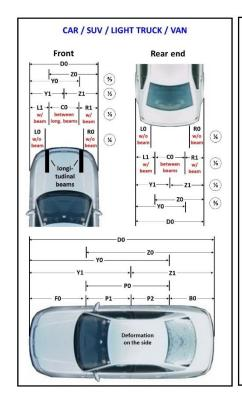
Table: PARTICIPANT

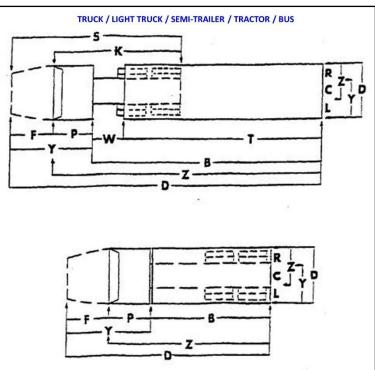
Label: Secondary collision - CDC/TDC Specific longitudinal or lateral area

Valid date period: 2014-01-01

Mandatory variable: Yes

Range: No information.





Description:

The CDC2LONG codes the specific horizontal location of the damage.

For trucks the TDC (SAE J1301) should be used instead, but also coded within the CDC variables.

It must not be coded for pedestrians and 2wheeler.

CDC:

D0 - Distributed - side or end

L0 - Left - front or rear - w/o beam

L1 - Left - front or rear - w/ beam

C0 - Centre - front or rear - betw. long. beams

R0 - Right – front or rear - w/o beam

R1 - Right – front or rear - w/ beam

- F0 Side Front left or right
- P0 Side Centre Section left or right
- P1 Side Centre Section left or right betw. A-B pillar
- P2 Side Centre Section left or right betw. B-C pillar
- B0 Side Rear left or right
- Y0 Side or End F+P or L+C
- Y1 Side or End F+P or L+C first 2/3
- Z0 Side or End B+P or R+C
- Z1 Side or End B+P or R+C first 2/3
- 77 not applicable
- 99 unknown

TDC:

- L Left
- C Center
- R Right
- F Front (Left or right, Top or Bottom)
- P Cab
- W Rear of cab in front of semitrailer
- K Tractor (P + W)
- S Tractor (F + P + W)
- B Rear of cab to rear of trailer or cargo area
- T Trailer
- Y F + P or L + C
- Z B + P or R + C
- D Distributed (F+P+B or L+C+R)
- 77 not applicable

99 - unknown

Defined labels:

_

2.35 Secondary collision - CDC/TDC Specific vertical area (CDC2VERT)


Table: PARTICIPANT

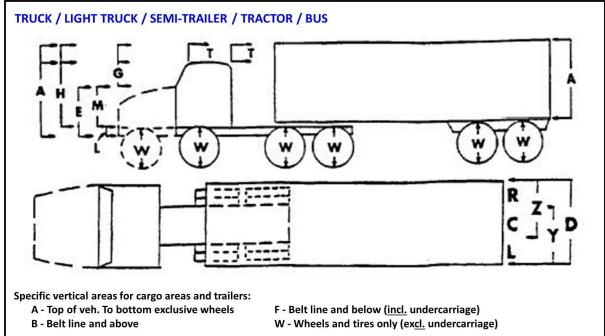
Label: Secondary collision - CDC/TDC Specific vertical area

Valid date period: 2014-01-01

Mandatory variable: Yes

Range: No information.





The CDC2VERT codes the specific Vertical or Lateral Location of Deformation and Classification Code.

For trucks the TDC (SAE J1301) should be used instead, but also coded within the CDC variables.

It must not be coded for pedestrians and 2wheeler.

Vertical location

- A All
- H Top of Frame to top of Vehicle
- E Everything below Belt Line

G - Belt Line and Above

(CDC2TYPE)

Table: PARTICIPANT

M - Middle—top of frame to belt line
L - Bottom/top of frame (incl. undercarriage)
W - Below undercarriage level (wheels and tyres only)
Lateral location
D - Distributed
L - Left
C - Center
R - Right
Y - L and C
Z - R and C
TDC only
T - Everything above cab (TDC only)
B - Belt line and above (cargo areas and trailers) (TDC only)
F - Belt line and below (incl. undercarriage) (cargo areas and trailers) (TDC only)
7 - not applicable
9 - unknown
Defined labels:
-
2.36 Secondary collision - CDC/TDC Type of damage distribution

Label: Secondary collision - CDC/TDC Type of damage distribution

Valid date period: 2014-01-01

Mandatory variable: Yes

Range: No information.

Туре	Classification
Wide impact Area	W
Narrow Impact Area	N
Sidewipe	S
Rollover (includes rolling onto side)	0
Corner (extends from corner to	
= < 16in (410mm)	E
Conversion in impact type	
Requires multiple CDC	K
No residual Deformation	U

Description:

The CDC2TYPE defines the type of impact.

For trucks the TDC (SAE J1301) should be used instead, but also coded within the CDC variables.

It must not be coded for pedestrian and 2wheeler.

- W Wide impact Area
- N Narrow Impact Area
- S Sideswipe
- O Rollover (includes rolling onto side)
- A Overhanging structures (inverted step)
- E Corner (extends from corner to = 16 in [410mm])
- K Conversion in impact type (requires multiple CDC)
- U No residual Deformation

R - Override (TDC onl

7 - not applicable

9 - unknown

Defined labels:

-

2.37 Secondary collision - CDC/TDC Maximum extent of penetration (CDC2EXTT)

Table: PARTICIPANT

Label: Secondary collision - CDC/TDC Maximum extent of penetration

Valid date period: 2014-01-01

Mandatory variable: Yes

Range: No information.

Description:

The degree of deformation is determined for different vehicle types with the use of the following figures. The degree of deformation is the differential between the zone in which the main intrusion ends and the zone in which it starts (max. value = 9). Always 1 is added to the result. Example: Damage starts in zone 1 and ends in zone 8. The difference is 7 and the degree of deformation is 8.

For trucks the TDC (SAE J1301) should be used instead, but also coded within the CDC variables.

It must not be coded for pedestrians and 2wheeler.

77 - not applicable

99 - unknown

TDC only:

A - Crushing or shifting of structural members or rear axle assembly up to the limit of 410 mm (16 in). Puncturing side walls or top up to 410 mm (16 in) in diameter.

B - Crushing or shifting of structural members, or the rear axle assembly, greater than 410 mm (16 in), and not exceeding 810 mm (32 in).

Puncturing of the sidewalls or top greater than 410 mm (16 in) and not exceeding 810 mm (32 in) in diameter. Also included are sidewall seam (joint) failures, that no more than two seams are involved.

Trailer or a cargo area bowing is limited to a maximum of 200 mm (8 in).

C - Any damage above the limit of B providing that no more than 25 % of the sidewall/top areas are punctured or torn open. Trailer or cargo area bowing is limited to a maximum of 410 mm (16 in).

D - All damage above the limits of C to total distraction of the trailer/cargo area.

X - May only be used when all is preceding characters are nines as described in 3.1 (SAE J1301).

Defined labels:

2.38 Secondary collision - CDC/TDC Maximum extent of penetration (%) (CDC2PERC)

Table: PARTICIPANT

Label: Secondary collision - CDC/TDC Maximum extent of penetration in percent

Valid date period: 2014-01-01

Mandatory variable: Yes

Range: 0 - 999

The deformation percentage is coded in relation to the vehicle length, width or height, depending on the direction of collision. In this connection it should be noted that the total width or height of the vehicle is always 100%, whereas the total vehicle length equals 200%. The 100% base for intrusions from the front or rear is thus half the vehicle length. Where deformations exceed 99% a 99 is coded.

For trucks the TDC (SAE J1301) should be used instead, but also coded within the CDC variables.

It must not be coded for pedestrians and 2wheeler.

777 - not applicable

999 - unknown

Defined labels:

-

2.39 Secondary collision - driving speed (INISPEED2)

Table: PARTICIPANT

Label: Secondary collision - driving speed

Valid date period: 2013-12-01

Mandatory variable: Yes

Range: 0 - 99999

Description:

The driving speed is defined as the speed in km/h before a critical situation was recognised. In case of the primary collision it is identical with the so-called initial braking speed or the speed at which reaction occurred; in subsequent collisions it is identical with the coasting speed of the preceding collision.

Variables from reconstruction are based on calculations. The accuracy of each variable should be the best estimation.

Defined labels:

77777 - not applicable

99999 - unknown

2.40 Secondary collision - mean deceleration (DECEL2)

Table: PARTICIPANT

Label: Secondary collision - mean deceleration

Valid date period: 2013-12-01

Mandatory variable: Yes

Range: -999 - 200; 99999

Description:

The mean braking deceleration DECEL2 is coded in m/s2 * 10 before the crash. If the vehicle was accelerated before the collision, DECEL2 is negative.

Example: The entry for a deceleration of 8.3 m/s2 is 83 and the entry for an acceleration of 1.0 m/s2 is -10

Mainly the start point should be the speed at the point of the critical situation. If vehicle is decelerating before braking and if no braking the same like the collision speed.

Variables from reconstruction are based on calculations. The accuracy of each variable should be the best estimation.

Defined labels:

77777 - not applicable

99999 - unknown

2.41 Secondary collision - deceleration distance (DECDIST2)

Table: PARTICIPANT

Label: Secondary collision - deceleration distance

Valid date period: 2013-12-01

Mandatory variable: Yes

Range: 0 - 5000; 99999

Description:

The deceleration distance used for reconstruction is coded from the initial braking position to the collision point. The deceleration distance is shown in m * 10.

Example: The entry for a deceleration distance of 8.3 m is 83.

Response time and steering time are not considered.

Variables from reconstruction are based on calculations. The accuracy of each variable should be the best estimation.

Defined labels:

77777 - not applicable

99999 - unknown

2.42 Secondary collision - delta angle (DEFANG2)

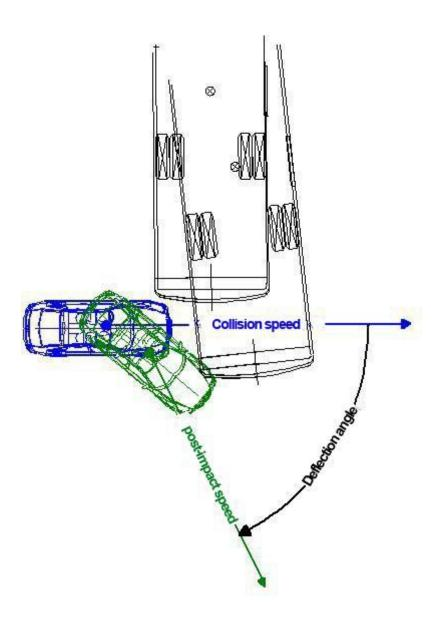
Table: PARTICIPANT

Label: Secondary collision - delta angle

Valid date period: 2013-12-01

Mandatory variable: Yes

Range: -360 - 99999



Delta angle is the change of the angle (deflection angle) during the collision, or the difference in degrees between the vehicle collision run-in and run-out angles. Anti-clockwise changes in angle are coded as positive (+) values, those in the clockwise direction as negative (-) values.

For pedestrians the delta angle is also between the direction of collision speed and the direction of the post-impact speed of the pedestrian, but both projected on the road surface (x and y plane).

Variables from reconstruction are based on calculations. The accuracy of each variable should be the best estimation.

Defined labels:

77777 - not applicable (for pedestrians and participants w/o second collision)

99999 - unknown

2.43 Secondary collision - collision speed (COLSPEED2)

Table: PARTICIPANT

Label: Secondary collision - collision speed

Valid date period: 2013-12-01

Mandatory variable: Yes

Range: 0 - 99999

Description:

Speed of the vehicle in km/h at the time of collision.

Variables from reconstruction are based on calculations. The accuracy of each variable should be the best estimation.

Defined labels:

77777 - not applicable (only for participants w/o collision)

99999 - unknown

2.44 Secondary collision - delta-v (DELTAV2)

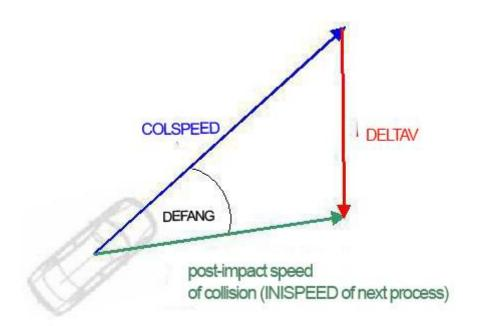
Table: PARTICIPANT

Label: Secondary collision - delta-v

Valid date period: 2013-12-01

Mandatory variable: Yes

Range: 0 - 99999



The Delta-v is the vector difference between immediate post-crash and pre-crash velocity. It is coded in km/h.

When a rider ejects from a motorcycle, delta-v is coded for the motorcycle only.

Variables from reconstruction are based on calculations. The accuracy of each variable should be the best estimation.

Defined labels:

77777 - not applicable (for pedestrians and participants w/o second collision)

99999 - unknown

2.45 Secondary collision - EES (EES2)

Table: PARTICIPANT

Label: Secondary collision - EES

Valid date period: 2013-12-01

Mandatory variable: Yes

Range: 0 - 99999

The energy equivalent speed (EES) is calculated from the energy balance and is coded in km/h. When a rider ejects from a motorcycle, EES is coded for the motorcycle only.

For pedestrians or bicycles '77777 - not applicable' must be coded.

Variables from reconstruction are based on calculations. The accuracy of each variable should be the best estimation.

Defined labels:

77777 - not applicable

99999 - unknown

2.46 Contributing factor 1 - without ranking (FACTOR1)

Table: PARTICIPANT

Label: Contributing factor 1 - without ranking

Valid date period: 2013-12-01

Mandatory variable: Yes

Range: 1 - 99999

Description:

Contributing factor from the view of the participant. In most cases there are several contributing factors associated with one participant from which at most three can be coded in the variables "Contributing factor 1-3".

The Main contributing factor "MAINFACT" has to be coded again in one of the contributing factors "FACTOR1"/"FACTOR2"/"FACTOR3" of the main causer of the accident!

The coding scheme is the same as for the main contributing factor on case level (see table "Accident", variable "Main contributing factor").

If there is no or no further contributing factor use "1 - none".

Defined labels:

1 - none

- 2 alcohol
- 3 other stimulation substances, e.g. drugs, medication
- 4 drowsiness
- 5 other physical or psychical deficiencies
- 6 use of wrong lane or illegal road usage
- 7 violation against lane discipline (e.g. driving on outside lane)
- 8 speeding (exceeding speed limit)
- 9 excessive speed for conditions (no exceeding of speed limit)
- 10 lack of safety distance
- 11 heavy braking without obvious reason
- 12 overtaking on the wrong side (undertaking)
- 13 overtaking into oncoming traffic
- 14 overtaking into unclear traffic situation
- 15 overtaking without adequate visibility
- 16 overtaking without consideration and adequate warning to following traffic
- 17 mistake in returning to initial lane
- 18 other overtaking mistakes
- 19 mistake when being overtaken, e.g. swerving, accelerating
- 20 disregarding the oncoming traffic's right of way when passing stationary vehicle or obstacle
- 21 disregarding the following traffic's right of way when passing stationary vehicle or obstacle
 - 22 failure during driving in congested traffic or lane merging
 - 23 disregarding the traffic regulation "priority to the right"
 - 24 disregarding the traffic regulation signs (give way)
 - 25 disregarding the priority traffic when joining a motorway or dual carriageway
 - 26 disregarding the right of way by vehicles joining from a track way
 - 27 disregarding the direction of traffic regulation by traffic lights or police officers

- 28 disregarding the priority of oncoming traffic when shown by sign 208
- 29 disregarding the priority of railway traffic
- 30 mistake during turning
- 31 mistake during u-turn or reversing
- 32 failure during joining the flowing traffic
- 33 wrong behavior towards pedestrians at pedestrian crossings
- 34 wrong behavior towards pedestrians at traffic calmings for pedestrians
- 35 wrong behavior towards pedestrians when turning
- 36 wrong behavior towards pedestrians at public transport stops
- 37 wrong behavior towards pedestrians at other places
- 38 forbidden stopping or parking
- 39 failure of adequate warning for stopped/broken down vehicles, accident scenes, or stopped school busses
 - 40 traffic rule violation during vehicle loading or unloading
 - 41 disregarding the lighting regulations
 - 42 overloading
 - 43 not adequately secured cargo
 - 44 other mistakes of the driver
 - 45 defective lighting
 - 46 defective tires
 - 47 defective brakes
 - 48 defective steering
 - 49 defective towing device
 - 50 other technical deficiencies
- 51 wrong behavior of the pedestrian in traffic situations regulated by traffic lights or police officers
- 52 wrong behavior of the pedestrian at crossings without regulation by traffic lights or police officers

- 53 wrong behavior of the pedestrian near crossings or junctions, traffic lights or pedestrian crossings during dense traffic in other places
- 54 wrong behavior of the pedestrian due to sudden emergence from view restricted areas
 - 55 wrong behavior of the pedestrian (ignoring the road traffic)
 - 56 other wrong behavior of the pedestrian
 - 57 wrong behavior of the pedestrian due to nonusage of pedestrian path
 - 58 wrong behavior of the pedestrian due to usage of wrong road side
 - 59 wrong behavior of the pedestrian due to playing on or besides the road
 - 60 wrong behavior of the pedestrian due to other mistakes
 - 61 road soiling due to oil leakage
 - 62 other road soiling by road users
 - 63 snow, ice
 - 64 rain
 - 65 other influences (leaves, clay etc.)
 - 66 lane grooves in combination with rain, snow, ice
 - 67 other state of the road
 - 68 inappropriate road sign condition
 - 69 inadequate street lighting
 - 70 inadequate securing of railway crossings
 - 71 influence of weather / view obstruction due to fog
 - 72 influence of weather / view obstruction due to rain, hail, snow
 - 73 influence of weather / view obstruction due to sun glare
 - 74 influence of weather / view obstruction due to cross wind
 - 75 influence of weather / view obstruction due to storm
 - 76 inappropriate or not secured construction site on the road
 - 77 game animals on road
 - 78 other animal on road

79 - other obstacles on the road

80 - darkness

81 - another vehicle which is gone

88888 - other causes

99999 - unknown

2.47 Contributing factor 2 - without ranking (FACTOR2)

Table: PARTICIPANT

Label: Contributing factor 2 - without ranking

Valid date period: 2013-12-01

Mandatory variable: Yes

Range: 1 - 99999

Description:

Contributing factor from the view of the participant. In most cases there are several contributing factors associated with one participant from which at most three can be coded in the variables "Contributing factor 1-3".

The Main contributing factor "MAINFACT" has to be coded again in one of the contributing factors "FACTOR1"/"FACTOR2"/"FACTOR3" of the main causer of the accident!

The coding scheme is the same as for the main contributing factor on case level (see table "Accident", variable "Main contributing factor").

If there is no or no further contributing factor use "1 - none".

Defined labels:

- 1 none
- 2 alcohol
- 3 other stimulation substances, e.g. drugs, medication
- 4 drowsiness
- 5 other physical or psychical deficiencies

- 6 use of wrong lane or illegal road usage
- 7 violation against lane discipline (e.g. driving on outside lane)
- 8 speeding (exceeding speed limit)
- 9 excessive speed for conditions (no exceeding of speed limit)
- 10 lack of safety distance
- 11 heavy braking without obvious reason
- 12 overtaking on the wrong side (undertaking)
- 13 overtaking into oncoming traffic
- 14 overtaking into unclear traffic situation
- 15 overtaking without adequate visibility
- 16 overtaking without consideration and adequate warning to following traffic
- 17 mistake in returning to initial lane
- 18 other overtaking mistakes
- 19 mistake when being overtaken, e.g. swerving, accelerating
- 20 disregarding the oncoming traffic's right of way when passing stationary vehicle or obstacle
- 21 disregarding the following traffic's right of way when passing stationary vehicle or obstacle
 - 22 failure during driving in congested traffic or lane merging
 - 23 disregarding the traffic regulation "priority to the right"
 - 24 disregarding the traffic regulation signs (give way)
 - 25 disregarding the priority traffic when joining a motorway or dual carriageway
 - 26 disregarding the right of way by vehicles joining from a track way
 - 27 disregarding the direction of traffic regulation by traffic lights or police officers
 - 28 disregarding the priority of oncoming traffic when shown by sign 208
 - 29 disregarding the priority of railway traffic
 - 30 mistake during turning
 - 31 mistake during u-turn or reversing

- 32 failure during joining the flowing traffic
- 33 wrong behavior towards pedestrians at pedestrian crossings
- 34 wrong behavior towards pedestrians at traffic calmings for pedestrians
- 35 wrong behavior towards pedestrians when turning
- 36 wrong behavior towards pedestrians at public transport stops
- 37 wrong behavior towards pedestrians at other places
- 38 forbidden stopping or parking
- 39 failure of adequate warning for stopped/broken down vehicles, accident scenes, or stopped school busses
 - 40 traffic rule violation during vehicle loading or unloading
 - 41 disregarding the lighting regulations
 - 42 overloading
 - 43 not adequately secured cargo
 - 44 other mistakes of the driver
 - 45 defective lighting
 - 46 defective tires
 - 47 defective brakes
 - 48 defective steering
 - 49 defective towing device
 - 50 other technical deficiencies
- 51 wrong behavior of the pedestrian in traffic situations regulated by traffic lights or police officers
- 52 wrong behavior of the pedestrian at crossings without regulation by traffic lights or police officers
- 53 wrong behavior of the pedestrian near crossings or junctions, traffic lights or pedestrian crossings during dense traffic in other places
- 54 wrong behavior of the pedestrian due to sudden emergence from view restricted areas
 - 55 wrong behavior of the pedestrian (ignoring the road traffic)

- 56 other wrong behavior of the pedestrian
- 57 wrong behavior of the pedestrian due to nonusage of pedestrian path
- 58 wrong behavior of the pedestrian due to usage of wrong road side
- 59 wrong behavior of the pedestrian due to playing on or besides the road
- 60 wrong behavior of the pedestrian due to other mistakes
- 61 road soiling due to oil leakage
- 62 other road soiling by road users
- 63 snow, ice
- 64 rain
- 65 other influences (leaves, clay etc.)
- 66 lane grooves in combination with rain, snow, ice
- 67 other state of the road
- 68 inappropriate road sign condition
- 69 inadequate street lighting
- 70 inadequate securing of railway crossings
- 71 influence of weather / view obstruction due to fog
- 72 influence of weather / view obstruction due to rain, hail, snow
- 73 influence of weather / view obstruction due to sun glare
- 74 influence of weather / view obstruction due to cross wind
- 75 influence of weather / view obstruction due to storm
- 76 inappropriate or not secured construction site on the road
- 77 game animals on road
- 78 other animal on road
- 79 other obstacles on the road
- 80 darkness
- 81 another vehicle which is gone
- 88888 other causes

2.48 Contributing factor 3 - without ranking (FACTOR3)

Table: PARTICIPANT

Label: Contributing factor 3 - without ranking

Valid date period: 2013-12-01

Mandatory variable: Yes

Range: 1 - 99999

Description:

Contributing factor from the view of the participant. In most cases there are several contributing factors associated with one participant from which at most three can be coded in the variables "Contributing factor 1 - 3".

The Main contributing factor "MAINFACT" has to be coded again in one of the contributing factors "FACTOR1"/"FACTOR2"/"FACTOR3" of the main causer of the accident!

The coding scheme is the same as for the main contributing factor on case level (see table "Accident", variable "Main contributing factor").

If there is no or no further contributing factor use "1 - none".

- 1 none
- 2 alcohol
- 3 other stimulation substances, e.g. drugs, medication
- 4 drowsiness
- 5 other physical or psychical deficiencies
- 6 use of wrong lane or illegal road usage
- 7 violation against lane discipline (e.g. driving on outside lane)
- 8 speeding (exceeding speed limit)
- 9 excessive speed for conditions (no exceeding of speed limit)

- 10 lack of safety distance
- 11 heavy braking without obvious reason
- 12 overtaking on the wrong side (undertaking)
- 13 overtaking into oncoming traffic
- 14 overtaking into unclear traffic situation
- 15 overtaking without adequate visibility
- 16 overtaking without consideration and adequate warning to following traffic
- 17 mistake in returning to initial lane
- 18 other overtaking mistakes
- 19 mistake when being overtaken, e.g. swerving, accelerating
- 20 disregarding the oncoming traffic's right of way when passing stationary vehicle or obstacle
- 21 disregarding the following traffic's right of way when passing stationary vehicle or obstacle
 - 22 failure during driving in congested traffic or lane merging
 - 23 disregarding the traffic regulation "priority to the right"
 - 24 disregarding the traffic regulation signs (give way)
 - 25 disregarding the priority traffic when joining a motorway or dual carriageway
 - 26 disregarding the right of way by vehicles joining from a track way
 - 27 disregarding the direction of traffic regulation by traffic lights or police officers
 - 28 disregarding the priority of oncoming traffic when shown by sign 208
 - 29 disregarding the priority of railway traffic
 - 30 mistake during turning
 - 31 mistake during U-turn or reversing
 - 32 failure during joining the flowing traffic
 - 33 wrong behavior towards pedestrians at pedestrian crossings
 - 34 wrong behavior towards pedestrians at traffic calmings for pedestrians
 - 35 wrong behavior towards pedestrians when turning

- 36 wrong behavior towards pedestrians at public transport stops
- 37 wrong behavior towards pedestrians at other places
- 38 forbidden stopping or parking
- 39 failure of adequate warning for stopped/broken down vehicles, accident scenes, or stopped school busses
 - 40 traffic rule violation during vehicle loading or unloading
 - 41 disregarding the lighting regulations
 - 42 overloading
 - 43 not adequately secured cargo
 - 44 other mistakes of the driver
 - 45 defective lighting
 - 46 defective tires
 - 47 defective brakes
 - 48 defective steering
 - 49 defective towing device
 - 50 other technical deficiencies
- 51 wrong behavior of the pedestrian in traffic situations regulated by traffic lights or police officers
- 52 wrong behavior of the pedestrian at crossings without regulation by traffic lights or police officers
- 53 wrong behavior of the pedestrian near crossings or junctions, traffic lights or pedestrian crossings during dense traffic in other places
- 54 wrong behavior of the pedestrian due to sudden emergence from view restricted areas
 - 55 wrong behavior of the pedestrian (ignoring the road traffic)
 - 56 other wrong behavior of the pedestrian
 - 57 wrong behavior of the pedestrian due to nonusage of pedestrian path
 - 58 wrong behavior of the pedestrian due to usage of wrong road side
 - 59 wrong behavior of the pedestrian due to playing on or besides the road

- 60 wrong behavior of the pedestrian due to other mistakes
- 61 road soiling due to oil leakage
- 62 other road soiling by road users
- 63 snow, ice
- 64 rain
- 65 other influences (leaves, clay etc.)
- 66 lane grooves in combination with rain, snow, ice
- 67 other state of the road
- 68 inappropriate road sign condition
- 69 inadequate street lighting
- 70 inadequate securing of railway crossings
- 71 influence of weather / view obstruction due to fog
- 72 influence of weather / view obstruction due to rain, hail, snow
- 73 influence of weather / view obstruction due to sun glare
- 74 influence of weather / view obstruction due to cross wind
- 75 influence of weather / view obstruction due to storm
- 76 inappropriate or not secured construction site on the road
- 77 game animals on road
- 78 other animal on road
- 79 other obstacles on the road
- 80 darkness
- 81 another vehicle which is gone
- 88888 other causes
- 99999 unknown

2.49 Pre-Crash Scenario (SCENARIOTYPE)

Table: PARTICIPANT

Label: Pre-Crash Scenario

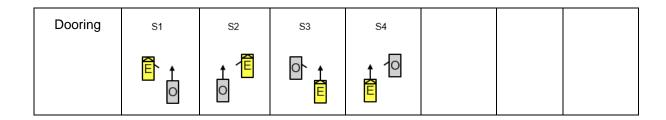
Valid date period: 2021-01-01

Mandatory variable: Yes

Range: 0 - 9999

Driving, lane chang- ing	D1	D2	D3	D4	D5		D Other driving
(no dynamic object)	E	Ē	Ē	Ē	Ē		. 9
Following front, run- ning up Same lane/ adjacent lane	L1 O						L Other long.
Object be- hind, rear ending Same lane/ adjacent lane	L4						
Ego pass- ing	L2	L3					
		1					
Lane changing			L7	LS		L10	

Oncoming Same lane/ adjacent lane	On1			On2		On Other oncom- ing
Turning nearside	T1	T2 O	T14	T10		T Other turning
Turning far- side	T5 E			T4		
Crossing	c1					C Other crossing
Other accidents	O1 수 E Inability	O2	O3 Preakdown	O4 E Animal		O Other accident
Backing up	B1	B2				
Parking	P1 E	P2 E Parked vehicle				



Description:

Accident scenario according to participation ACCTYPEA or ACCTYPEB. Each accident can be referred to using two scenarios depending on the perspectives of the participants ACCTYPEA and ACCTYPEB. All other participants will not be assigned to a scenario. For single-vehicle accidents, only ACCTYPEA will be assigned to a scenario.

This variable can be recoded from the variables ACCTYPE, ACCTYPEA, and ACCTYPEB.

Further information regarding the scenarios can be found here: "Harmonized Pre-Crash scenarios for reaching global Vision Zero". Lara, Skvarce, Feifel, Wagner, Tengeiji. 26th ESV Conference. Paper 19-0110.

- 10 D Other driving accident
- 11 D1 Driving accident in nearside bend
- 12 D2 Driving accident in farside bend
- 13 D2 Driving accident on straight road
- 20 L Other longitudinal accident
- 21 L1 Running up
- 22 L2 Object cutting in from nearside and running up
- 23 L3 Object cutting in from farside and running up
- 24 L4 Running-up from behind
- 25 L5 Lane changing nearside and object from behind
- 26 L6 Lane changing farside and object from behind
- 27 L7 Evasion to the right
- 28 L8 Evasion to the left

- 29 L9 Lane changing nearside and running up
- 30 L10 Lane changing farside and running-up
- 31 On Other oncoming accident
- 32 On1 Oncoming on same lane
- 33 On2 Lane changing to offside and oncoming
- 40 T Other turning accident
- 41 T1 Turning nearside and object from behind
- 42 T2 Turning nearside and object oncoming
- 43 T3 Turning farside and object oncoming
- 44 T4 Turning farside and object from farside
- 45 T5 Turning farside and object from behind
- 46 T9 Turning farside and object from nearside
- 47 T10 Turning nearside and object from farside
- 48 T14 Turning nearside and object from nearside
- 50 C Other crossing accident
- 51 C1 Crossing from nearside
- 52 C2 Crossing from farside
- 60 O Other accident
- 61 O1 Inability
- 62 O2 Obstacle
- 63 O3 Technical defect
- 64 O4 Animal
- 70 B Other backing up accident
- 71 B1 Backing up and crossing object in the rear
- 72 B2 Object backing up from nearside
- 81 P1 Parking accident
- 82 P2 Parked vehicle

91 - S1 - Dooring nearside

92 - S2 - Dooring farside

99998 - n/e - Neither ACCTYPEA nor ACCTYPEB

99999 - n/c - No scenario applicable / unknown

2.50 Check of reconstruction data 1 (CHECK_RECO1)

Table: PARTICIPANT

Label: Check of reconstruction data 1

Valid date period: 2018-08-28

Mandatory variable: Yes

Range: No information.

Description:

Reconstruction data check 1: Conservation of Momentum

For details see:

Dario Vangi, Carlo Cialdai, Michelangelo-Santo Gulino, Kjell Gunnar Robbersmyr. 2018. Vehicle Accident Databases: Correctness Checks for Accident Kinematic Data. designs. 2018.

Defined labels:

0 - not plausible

1 - plausible

66666 - not defined

2.51 Check of reconstruction data 2 (CHECK_RECO2)

Table: PARTICIPANT

Label: Check of reconstruction data 2

Valid date period: 2018-08-28

Mandatory variable: Yes

Range: No information.

Description:

Reconstruction data check 2: Velocity Triangles

For details see:

Dario Vangi, Carlo Cialdai, Michelangelo-Santo Gulino, Kjell Gunnar Robbersmyr. 2018. Vehicle Accident Databases: Correctness Checks for Accident Kinematic Data. designs. 2018.

Defined labels:

0 - not plausible

1 - plausible

66666 - not defined

2.52 Check of reconstruction data 3 (CHECK_RECO3)

Table: PARTICIPANT

Label: Check of reconstruction data 3

Valid date period: 2018-08-28

Mandatory variable: Yes

Range: No information.

Description:

Reconstruction data check 3: Energy Loss

For details see:

Dario Vangi, Carlo Cialdai, Michelangelo-Santo Gulino, Kjell Gunnar Robbersmyr. 2018. Vehicle Accident Databases: Correctness Checks for Accident Kinematic Data. designs. 2018.

Defined labels:

- 0 not plausible
- 1 plausible

66666 - not defined

3 Occupant (OCCUPANT)

The table "Occupant" contains information about each person involved in the accident, either as an driver/occupant of an involved vehicle or as a pedestrian. All injury related data is included in this table. Each occupant is identified by its accident, participant and occupant number.

3.1 Accident number (CASENR)

Table: OCCUPANT

Label: Accident number

Valid date period: 2013-12-01

Mandatory variable: Yes

Range: No information.

Description:

Unique number of accident.

The case number ensures the unequivocal allocation of a data Table within the database and is always the first variable to be indicated.

The format is required: [yy][XX][0000]

[yy] - the last 2 digits of the member year

[XX] - country of origin

[0000] - consecutive accident number

Example: 14AT0001

Defined labels:

-

3.2 Participant number (PARTNR)

Table: OCCUPANT

Label: Participant number

Valid date period: 2013-12-01

Mandatory variable: Yes

Range: 1 - 99

Description:

All participants (vehicles, pedestrians) of each particular case must be numbered consecutively. The participant number ensures the unequivocal allocation of a data Table within the database and must always be indicated together with the case number. All Tables of the participant (vehicle) must have the same case number.

Defined labels:

_

3.3 Occupant number (OCCNR)

Table: OCCUPANT

Label: Occupant number

Valid date period: 2013-12-01

Mandatory variable: Yes

Range: 1 - 99

Description:

All occupants of a vehicle and all pedestrians are given their own personal reference number so that they can be unequivocally defined in the database. The personal reference number, together with the case number and the vehicle number, must always be quoted first. All Tables of a person must have the same personal reference number.

Defined labels:

_

3.4 Occupant type (OCCTYPE)

Table: OCCUPANT

Label: Occupant type

Valid date period: 2013-12-01

Mandatory variable: Yes

Range: 1 - 99999

Description:

Seating position of the occupant in the vehicle. In case of a pedestrian or cyclist, "driver / pedestrian" is coded.

Defined labels:

- 1 driver / pedestrian
- 2 front passenger
- 3 front middle passenger
- 4 second row left passenger
- 5 second row middle passenger
- 6 second row right passenger
- 7 third row left passenger
- 8 third row middle passenger
- 9 third row right passenger

88888 - other passenger

99999 - unknown

3.5 Age (AGE)

Table: OCCUPANT

Label: Age

Valid date period: 2013-12-01

Mandatory variable: Yes

Range: 0 - 99999

Description:

Age of the person on the day of the accident in years.

Defined labels:

99999 - unknown

3.6 Gender (GENDER)

Table: OCCUPANT

Label: Gender

Valid date period: 2013-12-01

Mandatory variable: Yes

Range: 1 - 99999

Description:

Gender of the person.

Defined labels:

- 1 male
- 2 female
- 3 diverse

99999 - unknown

3.7 Weight (WEIGHT)

Table: OCCUPANT

Label: Weight

Valid date period: 2013-12-01

Mandatory variable: Yes

Range: 1 - 99999

Description:

Weight of the person in kilograms.

Defined labels:

99999 - unknown

3.8 Height (HEIGHT)

Table: OCCUPANT

Label: Height

Valid date period: 2013-12-01

Mandatory variable: Yes

Range: 1 - 99999

Description:

Height of the person in cm.

Defined labels:

99999 - unknown

3.9 Police injury severity (INJSEVER)

Table: OCCUPANT

Label: Police injury severity

Valid date period: 2013-12-01

Mandatory variable: Yes

Range: 1 - 99999

Description:

Injury severity of the person. The severity level should correspond to the officially police coded injury severity.

Defined labels:

- 1 not injured
- 2 slightly injured
- 3 severely injured
- 4 fatally injured

88888 - injured, but unknown severity

99999 - unknown

3.10MAIS (MAIS)

Table: OCCUPANT

Label: MAIS

Valid date period: 2013-12-01

Mandatory variable: Yes

Range: 0 - 99999

Description:

This variable shows the maximum single AIS (AIS05 update 2008)

Note: Until member year 2018 the AIS90 update AIS98 was used. There was no recode of previous data.

Defined labels:

0 - MAIS 0

- 1 MAIS 1
- 2 MAIS 2
- 3 MAIS 3
- 4 MAIS 4
- 5 MAIS 5
- 6 MAIS 6

3.11 AIS region 1 head w/o face (AISREGIO1)

Table: OCCUPANT

Label: AIS region 1 head w/o face

Valid date period: 2013-12-01

Mandatory variable: Yes

Range: 0 - 99999

Description:

Here the maximum injury level for brain and scull (w/o face) is coded. The localization covers AIS body region 1. (AIS05 update 2008)

If hospital doesn't provide injury data but occupant reports about his injuries, then self-report of the occupant should be used for coding (TWG 04/17).

Note: Until member year 2018 the AIS90 update AIS98 was used. There was no recode of previous data.

- 0 not injured
- 1 AIS 1
- 2 AIS 2

- 3 AIS 3
- 4 AIS 4
- 5 AIS 5
- 6 AIS 6

3.12 AIS region 2 face (AISREGIO2)

Table: OCCUPANT

Label: AIS region 2 face

Valid date period: 2013-12-01

Mandatory variable: Yes

Range: 0 - 99999

Description:

Here the maximum injury level for the face (w/o face) is coded. The localization covers AIS body region 2. (AIS05 update 2008)

If hospital doesn't provide injury data but occupant reports about his injuries, then self-report of the occupant should be used for coding (TWG 04/17).

Note: Until member year 2018 the AIS90 update AIS98 was used. There was no recode of previous data.

- 0 not injured
- 1 AIS 1
- 2 AIS 2
- 3 AIS 3
- 4 AIS 4

3.13 AIS region 3 neck w/o spine (AISREGIO3)

Table: OCCUPANT

Label: AIS region 3 neck w/o spine

Valid date period: 2013-12-01

Mandatory variable: Yes

Range: 0 - 99999

Description:

Here the maximum injury level for the neck (w/o cervical spine) is coded. The localization covers AIS body region 3. (AIS05 update 2008)

If hospital doesn't provide injury data but occupant reports about his injuries, then self-report of the occupant should be used for coding (TWG 04/17).

Note: Until member year 2018 the AIS90 update AIS98 was used. There was no recode of previous data.

Defined labels:

- 0 not injured
- 1 AIS 1
- 2 AIS 2
- 3 AIS 3
- 4 AIS 4
- 5 AIS 5
- 6 AIS 6

3.14AIS region 4 thorax w/o shoulder (AISREGIO4)

Table: OCCUPANT

Label: AIS region 4 thorax w/o shoulder

Valid date period: 2013-12-01

Mandatory variable: Yes

Range: 0 - 99999

Description:

Here the maximum injury level for the thorax (w/o shoulders) is coded. The localization covers AIS body region 4. (AIS05 update 2008)

If hospital doesn't provide injury data but occupant reports about his injuries, then self-report of the occupant should be used for coding (TWG 04/17).

Note: Until member year 2018 the AIS90 update AIS98 was used. There was no recode of previous data.

Defined labels:

- 0 not injured
- 1 AIS 1
- 2 AIS 2
- 3 AIS 3
- 4 AIS 4
- 5 AIS 5
- 6 AIS 6

3.15 AIS region 5 abdomen (AISREGIO5)

Table: OCCUPANT

Label: AIS region 5 abdomen

Valid date period: 2013-12-01

Mandatory variable: Yes

Range: 0 - 99999

Description:

Here the maximum injury level for the abdomen is coded. The localization covers AIS body region 5. (AIS05 update 2008)

If hospital doesn't provide injury data but occupant reports about his injuries, then self-report of the occupant should be used for coding (TWG 04/17).

Note: Until member year 2018 the AIS90 update AIS98 was used. There was no recode of previous data.

Defined labels:

- 0 not injured
- 1 AIS 1
- 2 AIS 2
- 3 AIS 3
- 4 AIS 4
- 5 AIS 5
- 6 AIS 6

3.16AIS region 6 spine (AISREGIO6)

Table: OCCUPANT

Label: AIS region 6 spine

Valid date period: 2013-12-01

Mandatory variable: Yes

Range: 0 - 99999

Description:

Here the maximum injury level for the spine is coded. The localization covers AIS body region 6. (AIS05 update 2008)

If hospital doesn't provide injury data but occupant reports about his injuries, then self-report of the occupant should be used for coding (TWG 04/17).

Note: Until member year 2018 the AIS90 update AIS98 was used. There was no recode of previous data.

Defined labels:

- 0 not injured
- 1 AIS 1
- 2 AIS 2
- 3 AIS 3
- 4 AIS 4
- 5 AIS 5
- 6 AIS 6

3.17AIS region 7 upper extremities (AISREGIO7)

Table: OCCUPANT

Label: AIS region 7 upper extremities

Valid date period: 2013-12-01

Mandatory variable: Yes

Range: 0 - 99999

Description:

Here the maximum injury level for the upper extremities is coded. The localization covers AIS body region 7. (AIS05 update 2008)

If hospital doesn't provide injury data but occupant reports about his injuries, then self-report of the occupant should be used for coding (TWG 04/17).

Note: Until member year 2018 the AIS90 update AIS98 was used. There was no recode of previous data.

Defined labels:

- 0 not injured
- 1 AIS 1
- 2 AIS 2
- 3 AIS 3
- 4 AIS 4
- 5 AIS 5

99999 - unknown

3.18AIS region 8 lower extremities (AISREGIO8)

Table: OCCUPANT

Label: AIS region 8 lower extremities

Valid date period: 2013-12-01

Mandatory variable: Yes

Range: 0 - 99999

Description:

Here the maximum injury level for the lower extremities is coded. The localization covers AIS body region 8. (AIS05 update 2008)

If hospital doesn't provide injury data but occupant reports about his injuries, then self-report of the occupant should be used for coding (TWG 04/17).

Note: Until member year 2018 the AIS90 update AIS98 was used. There was no recode of previous data.

Defined labels:

- 0 not injured
- 1 AIS 1
- 2 AIS 2
- 3 AIS 3
- 4 AIS 4
- 5 AIS 5

99999 - unknown

3.19 AIS region 9 not specified injuries (AISREGIO9)

Table: OCCUPANT

Label: AIS region 9 not specified injuries

Valid date period: 2013-12-01

Mandatory variable: Yes

Range: 0 - 99999

Description:

Here the maximum injury level for not specified injuries is coded. The localization covers AIS body region 9. (AIS05 update 2008)

If hospital doesn't provide injury data but occupant reports about his injuries, then self-report of the occupant should be used for coding (TWG 04/17).

Note: Until member year 2018 the AIS90 update AIS98 was used. There was no recode of previous data.

Defined labels:

- 0 not injured
- 1 AIS 1
- 2 AIS 2
- 3 AIS 3
- 4 AIS 4
- 5 AIS 5
- 6 AIS 6

99999 - unknown

3.20 Seat belt (BELT)

Table: OCCUPANT

Label: Seat belt

Valid date period: 2016-01-01

Mandatory variable: Yes

Range: 0 - 99999

Description:

Seat belt presence at the occupants seat.

The Seat belt characteristics relate exclusively to vehicle occupants.

Code '77777 - not applicable' for other persons.

Be aware that variable codes 2 and 3 do not necessarily imply the absence of a limiter but rather the absence OR the lack of information.

Defined labels:

- 0 not present
- 1 present (not specified)
- 2 present w/o pret. & lim.
- 3 present w/ pretensioner
- 4 present w/ limiter
- 5 present w/ pret. & lim.

77777 - not applicable

99999 - unknown

3.21 Seat belt use (BELT_USE)

Table: OCCUPANT

Label: Seat belt use

Valid date period: 2016-01-01

Mandatory variable: Yes

Range: 0 - 99999

Description:

Statement whether the seat belt was used (occupant was buckled up) during the accident.

A misuse mode should be explicitly coded as "misuse". The activation (codes 2 and 3) relates to the activation of irreversible pretensioners.

Defined labels:

- 0 not used
- 1 used (not specified)
- 2 used (irreversible pretensioner) activated
- 3 used (irreversible pretensioner) not activated
- 4 misuse

77777 - not applicable

99999 - unknown

3.22 Airbag front (AIRBF)

Table: OCCUPANT

Label: Airbag front

Valid date period: 2016-01-01

Mandatory variable: Yes

Range: 0 - 99999

Description:

Airbag front presence at the occupants seat.

The Airbag front characteristics relate exclusively to vehicle occupants.

Code '77777 - not applicable' for other persons.

Appendix A contains examples for coding airbags.

- 0 not present
- 1 present

77777 - not applicable

99999 - unknown

3.23 Airbag front deployment (AIRBF_DEPL)

Table: OCCUPANT

Label: Airbag front deployment

Valid date period: 2016-01-01

Mandatory variable: Yes

Range: 0 - 99999

Description:

Statement whether the Airbag front was deployed.

Appendix A contains examples for coding airbags.

Defined labels:

0 - not deployed

1 - deployed

2 - deactivated

77777 - not applicable

99999 - unknown

3.24 Airbag tubular/curtain (AIRBTC)

Table: OCCUPANT

Label: Airbag tubular/curtain

Valid date period: 2016-01-01

Mandatory variable: Yes

Range: 0 - 99999

Description:

Airbag tubular/curtain presence at the occupants seat.

The Airbag tubular/curtain characteristics relate exclusively to vehicle occupants.

Code '77777 - not applicable' for other persons.

Appendix A contains examples for coding airbags.

Defined labels:

0 - not present

1 - present (not specified)

2 - present - front + rear

3 - present - front

77777 - not applicable

99999 - unknown

3.25 Airbag tubular/curtain deployment (AIRBTC_DEPL)

Table: OCCUPANT

Label: Airbag tubular/curtain deployment

Valid date period: 2016-01-01

Mandatory variable: Yes

Range: 0 - 99999

Description:

Statement whether the Airbag tubular/curtain was deployed.

Appendix A contains examples for coding airbags.

Defined labels:

0 - not deployed

1 - deployed

77777 - not applicable

99999 - unknown

3.26 Sidebag (SIDEB)

Table: OCCUPANT

Label: Sidebag

Valid date period: 2016-01-01

Mandatory variable: Yes

Range: 0 - 99999

Description:

Sidebag presence at the occupant's seat.

The sidebag characteristics relate exclusively to vehicle occupants.

Code '77777 - not applicable' for other persons.

Appendix A contains examples for coding airbags.

Sidebags are coded according to the body region they are suited to protect. This is independent of the place of the sidebag in the car where it is mounted (Seat, door or roof) and how many sidebags are needed to cover the protected body regions (e.g. we make no difference if there is one separate bag for head and on for thorax or if all is covered with one sidebag).

- 0 not present
- 1 present (not further specified)
- 2 present head
- 3 present thorax

4 - present - pelvis

5 - present - head & thorax

6 - present - head & pelvis

7 - present - thorax & pelvis

8 - present - head & thorax & pelvis

77777 - not applicable

99999 - unknown

3.27 Sidebag deployment (SIDEB_DEPL)

Table: OCCUPANT

Label: Sidebag deployment

Valid date period: 2016-01-01

Mandatory variable: Yes

Range: 0 - 99999

Description:

Statement whether the Sidebag was deployed.

Appendix A contains examples for coding airbags.

Defined labels:

0 - not deployed

1 - deployed

77777 - not applicable

3.28 Kneebag (KNEEB)

Table: OCCUPANT

Label: Kneebag

Valid date period: 2016-01-01

Mandatory variable: Yes

Range: 0 - 99999

Description:

Kneebag presence at the occupants seat.

The Kneebag characteristics relate exclusively to vehicle occupants.

Code '77777 - not applicable' for other persons.

Appendix A contains examples for coding airbags.

Defined labels:

0 - not present

1 - present

77777 - not applicable

99999 - unknown

3.29 Kneebag deployment (KNEEB_DEPL)

Table: OCCUPANT

Label: Kneebag deployment

Valid date period: 2016-01-01

Mandatory variable: Yes

Range: 0 - 99999

Description:

Statement whether the Kneebag was deployed.

Appendix A contains examples for coding airbags.

Defined labels:

0 - not deployed

1 - deployed

77777 - not applicable

99999 - unknown

3.30 Seat ramp airbag (AIRBSR)

Table: OCCUPANT

Label: Seat ramp airbag

Valid date period: 2016-01-01

Mandatory variable: Yes

Range: 0 - 99999

Description:

Seat ramp airbag presence at the occupants seat.

The Seat ramp airbag characteristics relate exclusively to vehicle occupants.

Code '77777 - not applicable' for other persons.

Appendix A contains examples for coding airbags.

Defined labels:

0 - not present

1 - present

77777 - not applicable

99999 - unknown

3.31 Seat ramp airbag deployment (AIRBSR_DEPL)

Table: OCCUPANT

Label: Seat ramp airbag deployment

Valid date period: 2016-01-01

Mandatory variable: Yes

Range: 0 - 99999

Description:

Statement whether the Seat ramp airbag was deployed.

Appendix A contains examples for coding airbags.

Defined labels:

0 - not deployed

1 - deployed

77777 - not applicable

99999 - unknown

3.32 Rear airbag (AIRBR)

Table: OCCUPANT

Label: Rear airbag

Valid date period: 2016-01-01

Mandatory variable: Yes

Range: 0 - 99999

Description:

Rear airbag presence at the occupants seat.

The Rear airbag characteristics relate exclusively to vehicle occupants and considers only rear passengers.

Code '77777 - not applicable' for other persons.

Appendix A contains examples for coding airbags.

Defined labels:

0 - not present

1 - present

77777 - not applicable

99999 - unknown

3.33 Rear airbag deployment (AIRBR_DEPL)

Table: OCCUPANT

Label: Rear airbag deployment

Valid date period: 2016-01-01

Mandatory variable: Yes

Range: 0 - 99999

Description:

Statement whether the Rear airbag was deployed.

Appendix A contains examples for coding airbags.

Defined labels:

0 - not deployed

1 - deployed

77777 - not applicable

99999 - unknown

3.34 Front center airbag (AIRBFC)

Table: OCCUPANT

Label: Front center airbag

Valid date period: 2016-01-01

Mandatory variable: Yes

Range: 0 - 99999

Description:

Front center airbag presence at the occupants seat.

The Front center airbag characteristics relate exclusively to vehicle occupants.

Code '77777 - not applicable' for other persons.

Appendix A contains examples for coding airbags.

Defined labels:

0 - not present

1 - present

77777 - not applicable

99999 - unknown

3.35 Front center airbag deployment (AIRBFC_DEPL)

Table: OCCUPANT

Label: Front center airbag deployment

Valid date period: 2016-01-01

Mandatory variable: Yes

Range: 0 - 99999

Description:

Statement whether the Front center airbag was deployed.

Appendix A contains examples for coding airbags.

Defined labels:

0 - not deployed

1 - deployed

77777 - not applicable

99999 - unknown

3.36 Headrest protection system (HEADREST)

Table: OCCUPANT

Label: Headrest protection system

Valid date period: 2016-01-01

Mandatory variable: Yes

Range: 0 - 99999

Description:

Headrest protection system presence at the occupants seat.

The Headrest protection system characteristics relate exclusively to vehicle occupants.

Code '77777 - not applicable' for other persons.

Defined labels:

0 - not present

1 - present

77777 - not applicable

99999 - unknown

3.37 Headrest protection system deployment (HEADREST_DEPL)

Table: OCCUPANT

Label: Headrest protection system deployment

Valid date period: 2016-01-01

Mandatory variable: Yes

Range: 0 - 99999

Description:

Statement whether the Headrest protection system was deployed.

Defined labels:

0 - not deployed

1 - deployed

77777 - not applicable

99999 - unknown

3.38 Child seat (CHILDSEAT)

Table: OCCUPANT

Label: Child seat

Valid date period: 2016-01-01

Mandatory variable: Yes

Range: 0 - 99999

Description:

Child seat presence.

Defined labels:

- 0 not present
- 1 used (not further specified)
- 2 used forward facing
- 3 used rearward facing
- 4 misuse

77777 - not applicable

99999 - unknown

3.39 Bolster table for children (BOLCHILD)

Table: OCCUPANT

Label: Bolster table for children

Valid date period: 2016-01-01

Mandatory variable: Yes

Range: 0 - 99999

Description:

Bolster table for children presence.

Defined labels:

- 0 not present
- 1 used
- 2 misuse

77777 - not applicable

99999 - unknown

3.40 Helmet (HELM)

Table: OCCUPANT

Label: Helmet

Valid date period: 2016-01-01

Mandatory variable: Yes

Range: 0 - 99999

Description:

Helmet presence.

Defined labels:

0 - not present

1 - used

2 - misuse

77777 - not applicable

99999 - unknown

4 Safety System (SAFETYSYSTEM)

The table "Safety System" includes all information about systems related to safety functions of the involved vehicles. All systems that are built into the vehicle should be coded. Each system is identified by its accident, participant and system number.

4.1 Accident number (CASENR)

Table: SAFETYSYSTEM

Label: Accident number

Valid date period: 2013-12-01

Mandatory variable: Yes

Range: No information.

Description:

Unique number of accident.

The case number ensures the unequivocal allocation of a data Table within the database and is always the first variable to be indicated.

The format is required: [yy][XX][0000]

[yy] - the last 2 digits of the member year

[XX] - country of origin

[0000] - consecutive accident number

Example: 14AT0001

Defined labels:

_

4.2 Participant number (PARTNR)

Table: SAFETYSYSTEM

Label: Participant number

Valid date period: 2013-12-01

Mandatory variable: Yes

Range: 1 - 99

Description:

Unique number of participant in an accident.

Defined labels:

-

4.3 System number (SYSNR)

Table: SAFETYSYSTEM

Label: System number

Valid date period: 2013-12-01

Mandatory variable: Yes

Range: 0 - 99; 99999

Description:

Unique number of safety system of a participant (usually a vehicle).

Defined labels:

_

4.4 Type of safety system (SYSTYPE)

Table: SAFETYSYSTEM

Label: Type

Valid date period: 2013-12-01

Mandatory variable: Yes

Range: 1 - 99999

Description:

Type of safety system which is built into the vehicle.

Codes 1 to 49 and 81 to 100 were previously reserved for passive safety systems, active safety systems are coded from 50 upwards.

The function and technical specification of an active safety system should be assumed as being rather generic. For a more detailed description of the active safety systems see Appendix B.

Defined labels:

- 50 antilock brake system (ABS)
- 51 traction control system
- 52 electronic stability control (ESC)
- 53 cruise control
- 54 adaptive cruise control (ACC)
- 55 brake assist (BA)
- 56 automatic emergency brake (AEB)
- 57 lane departure warning (LDW)
- 58 lane keeping assistant (LKA)
- 59 blind spot monitoring (BSM)
- 60 seat belt reminder
- 62 bending light
- 63 adaptive light distribution
- 64 automatic headlights
- 65 active pedestrian protection
- 66 intelligent brake lights
- 67 speed limiter

- 68 head up display
- 69 low friction detection
- 70 daytime running light
- 71 collision warning
- 72 preventive occupant protection system
- 73 alcohol lock system
- 74 turn off assistant
- 75 backup warning aid
- 76 night vision
- 77 eCall
- 78 drowsy driver detection system
- 79 tyre pressure monitoring and warning
- 80 traffic sign recognition
- 101 Engine Braking Control
- 102 intelligent speed assist
- 103 dooring prevention
- 104 wrong-way driving prevention
- 105 emergency assist (in case of medical problem)
- 106 surround view (top view, 360° view, bird view)
- 107 traffic jam assist / pilot
- 108 advanced distraction recognition system

4.5 Status of the system (SYSUSE)

Table: SAFETYSYSTEM

Label: Status of the system

Valid date period: 2013-12-01

Mandatory variable: Yes

Range: 1 - 99999

Description:

Here, the status of the safety system is coded for the moment of accident initiation. "1 – (switched) on" is coded if a system is always on (cannot be switched off by the driver) or was switched on by the driver. The code "2 – (switched) off" is used if the system was not in operation and/or switched off by the driver. Hints on misuse (e.g. using a second belt buckle to simulate a correctly used belt, adding objects to the steering wheel to trick the hands-off warning for LKA or similar systems) or cases where the system was unavailable (not correctly repaired, manipulated, etc.) should be stated in the accident description.

Defined labels:

1 - (switched) on

2 - (switched) off

99999 - unknown

4.6 System activation by the vehicle (DEPLACT)

Table: SAFETYSYSTEM

Label: System activation by the vehicle

Valid date period: 2013-12-01

Mandatory variable: Yes

Range: 1 - 99999

Description:

Here, the activation of a safety system by the vehicle is coded. This parameter is coded only for systems that might influence the course of the accident. These may be:- intervening systems that influence the dynamics of the vehicle

- warning systems that should initiate a driver action
- systems that support the driver with actions

If a system was not switched on (SYSUSE = 2), not applicable (77777) is coded here. This is valid for e.g. cruise control (SYSTYPE = 53), bending light (SYSTYPE = 62), head up display (SYSTYPE = 68), and daytime running light (SYSTYPE = 70).

Defined labels:

- 1 yes, activation by the vehicle
- 2 no activation by the vehicle

77777 - not applicable

99999 - unknown

Appendix A Airbag Coding Examples

Example 1

- Airbag (driver + front passenger)
- Tubular/curtain airbag (front + rear)
- Sidebag thorax (driver + front passenger)



Example 2

- Airbag (driver + front passenger)
- Tubular/curtain airbag (front)
- Sidebag thorax (driver + front passenger + second row left + right passenger)



Example 3

- Airbag (driver + front passenger)
- Kneebag driver
- Sidebag head (driver + front passenger)
- Sidebag thorax (driver + front passenger)
- Sidebag pelvis (driver + front passenger)
- Sidebag (second row left + right passenger)



Example 4

• Seat ramp airbag (anti-submarining airbag)



Example 5

• Rear airbag



Example 6

Front center airbag



Appendix B Description of Active Safety Systems

50 - Antilock Brake System (ABS)

Objective

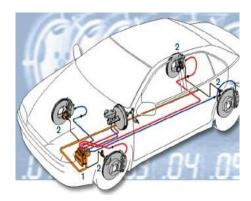
Prevents skidding by avoiding the brakes locking the wheels

Maintains some steering control by avoiding skidding

For most drivers, decrease stopping distances in dry and wet road surfaces

Legal

Anti-lock on cars has been mandatory in the EU since 1 July 2004



Functions

- System that avoids locking the wheels when braking
- Core technology of Brake Assist (BA), Electronic Stability Control (ESC) and Electronic Brakeforce Distribution (EBD)
- Also used to detect decreased rolling radius indirect tyre pressure monitoring
- Can warn drivers of slippery (especially icy conditions) if ABS activation is felt by the driver at low speeds and low brake pedal force

Technical Specs

Engine Control Unit (ECU) constantly monitors the rotational speed of each wheel; if it detects a wheel rotating significantly slower than the others, a condition indicative of impending wheel lock, it actuates the valves to reduce hydraulic pressure to the brake at the affected wheel, thus reducing the braking force on that wheel; the wheel then turns faster. Conversely, if the ECU detects a wheel turning significantly faster than the others, brake hydraulic pressure to the wheel is increased so the braking force is reapplied, slowing down the wheel. This process is repeated continuously and can be detected by the driver via brake pedal pulsation. Some anti-lock system can apply or release braking pressure 16 times per second.

When the ABS system is in operation the driver will feel a pulsing in the brake pedal; this comes from the rapid opening and closing of the valves. This pulsing also tells the driver that the ABS has been triggered.

Modern ESC systems are an evolution of the ABS concept with the addition of a steering wheel angle sensor and a gyroscopic sensor.

On loose surfaces such as gravel, sand and snow, ABS activation can extend braking distances as the rotating tyre does not dig in to the surface.

51 – Traction Control System

Objective

Enhances driver control as throttle input applied is mis-matched to road surface conditions (due to varying factors) being unable to manage applied torque.



Functions

- Reduces or suppress spark sequence to one or more cylinders
- Reduce fuel supply to one or more cylinders
- Brake force applied at one or more wheels
- Close the throttle, if the vehicle is fitted with drive by wire throttle
- In turbo-charged vehicles, a boost control solenoid can be actuated to reduce boost and therefore engine power.

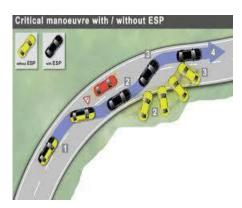
Technical Specs

Typically (but not necessarily) a secondary function of the anti-lock braking system (ABS) on production motor vehicles, designed to prevent loss of traction of driven road wheels. When the traction control computer (often incorporated into another control unit, like the anti-lock braking system module) detects one or more driven wheels spinning significantly faster than another, it invokes the ABS electronic control unit to apply brake friction to wheels spinning with lessened traction. Braking action on slipping wheel(s) will cause power transfer to wheel axle(s) with traction due to the mechanical action within a differential. All-wheel drive AWD vehicles often have an electronically controlled coupling system in the transfer case or transaxle engaged (active part-time AWD), or locked-up tighter (in a true full-time set up driving all wheels with some power all the time) to supply non-slipping wheels with (more) torque.

52 - electronic stability control (ESC)

Objective

ESC stabilises the vehicle and prevent skidding under all driving conditions and driving situation within the physical limits by active brake intervention on one or more wheels and by intelligent engine torque management.



Legal

ESC will be mandatory in Europe in all new types of vehicles from 1 November 2011, and for all new vehicles from 1 November 2014

Functions

- ESC helps the driver stabilise the vehicle although the extent to which it can
 do so is of course limited by the physical laws governing the dynamic behaviour
 of the vehicle.
- Maintains stability and enhances performance during non-braking manoeuvres.
- Additional yaw (rotational) sensing over RSC system for fleets/vehicle types that need additional stability control.
- Integration is available across a variety of vehicle configurations with different engines, transmissions, suspensions, and wheelbases.
- Automatically intervening to reduce the risk of the vehicle rotating while in a curve or taking an evasive action.
- Prevents a Yesck-knife and drift out condition through select braking of the tractor and trailer brakes

Technical Specs

ESP is always on and enabled. A microcomputer monitors the signals from the ESP sensors and checks 25 times a second, whether the driver's steering input corresponds to the actual direction in which the vehicle is moving. If the vehicle moves in a different direction ESP detects the critical situation and reacts immediately – independently of the driver. It uses the vehicle's

braking system to stabilize the vehicle. With these selective braking interventions ESP generates the desired counteracting force, so that the car reacts as the driver intends. ESP not only initiates braking intervention, but can also reduce engine torque to slow the vehicle. So, within the limits of physics, the car is kept safely on the desired path.

53 - cruise control

Objective

System that automatically controls the speed of a motor vehicle. The system takes over the throttle of the car to maintain a steady speed as set by the driver.



Functions

• Improve driver comfort in steady traffic conditions.

Technical Specs

In modern designs, the cruise control may need to be turned on before use — in some designs it is always "on" but not always enabled (not very common), others have a separate "on/off" switch, while still others just have an "on" switch that must be pressed after the vehicle has been started. Most designs have buttons for "set", "resume", "accelerate", and "coast" functions. Some also have a "cancel" button. Alternatively, depressing the brake or clutch pedal will disable the system so the driver can change the speed without resistance from the system. The system is operated with controls easily within the driver's reach, usually with two or more buttons on the steering wheel spokes or on the edge of the hub like those on Honda vehicles, on the turn signal stalk like in many older General Motors vehicles or on a dedicated stalk like those found in some Toyota, Mercedes-Benz and Lexus vehicles. Earlier designs used a dial to set speed choice.

The driver must bring the vehicle up to speed manually and use a button to set the cruise control to the current speed. The cruise control takes its speed signal from a rotating driveshaft, speedometer cable, wheel speed sensor from the engine's RPM, or from internal speed pulses produced electronically by the vehicle. Most systems do not allow the use of the cruise control below a certain speed (normally around 40 km/h (25 mph)). The vehicle will maintain the desired speed by pulling the throttle cable with a solenoid, a vacuum driven servomechanism, or by using the electronic systems built into the vehicle (fully electronic) if it uses a 'drive-by-wire' system.

All cruise control systems must be capable of being turned off both explicitly and automatically when the driver depresses the brake, and often also the clutch. Cruise control often includes a memory feature to resume the set speed after braking, and a coast feature to reduce the set

speed without braking. When the cruise control is engaged, the throttle can still be used to accelerate the car, but once the pedal is released the car will then slow down until it reaches the previously set speed.

54 - adaptive cruise control (ACC)

Objective

If a leading vehicle is travelling at a lower speed than the user's vehicle, or is located within the preset time or distance headway, the ACC system intervenes via braking pressure or throttle/engine torque control so that the headway increases. The system only intervenes if the current preselected speed or headway would lead to a likely collision or the speed would reduce the set headway.

ACC may employ radar, laser or machine vision to continuously monitor the leading vehicle. Auxiliary detectors also monitor the speed, yaw and cornering rate of the vehicle to maintain tracking of the leading vehicle in the same lane when cornering.



Functions

- Keeps a set distance to vehicle in front
- Detecting a fixed obstacle on the road
- Predicting that another user will stop or slow down
- Predicting that another user will move off or fail to stop
- Improved traffic flow

Technical Specs

The ACC proximity control system keeps the vehicle at a previously chosen distance from the vehicle travelling in front and, if necessary brakes the vehicle to a complete standstill, depending on the traffic situation. If the distance to the preceding vehicle narrows down too rapidly, the system warns the driver and calculates the required brake pressure, which is then provided instantaneously by the Brake Assist PLUS system as soon as the brake pedal is depressed. Should the driver disregard the warning, the PRE-SAFE® Brake system performs an emergency partial braking manoeuvre, significantly reducing the severity of the impact.

55 - brake assist (BA)

Objective

A brake assist system monitors the driver's use of the brake pedal, automatically sensing an attempt to stop the car as a result of panic. It then generates very high braking power, even when the driver is only pressing lightly on the brake pedal. When this is used together with anti-lock braking systems, it results in faster and safer braking.

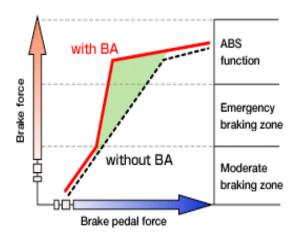
Mercedes originally invented the brake assist system in the 1990's.

"Their tests showed that although many drivers, especially women, reacted quickly in emergency situations, they did not apply enough pressure to the brake pedal to be completely effective.

Their results also showed that drivers tend to apply the brake with less force in the initial stages of a potentially dangerous situation, and then increase the pressure as they moved further into that situation. The time spent in making the decision to apply the brakes with full force, even if it was only a delay of a split-second, meant that the car was not able to stop as soon as it would have if full pressure had been applied to the brake pedal immediately.

Other studies also made engineers believe that the pulsing experienced when antilock brakes were engaged was mistakenly interpreted as a problem by inexperienced drivers, who then reduced the pressure on the brake pedal too early and inadvertently increased their risk of an accident.

Mercedes theorized that if the car could sense when a driver was applying the brakes in a panic stop situation and automatically go to full force, regardless of how hard the driver pushed the pedal, stopping distances could be greatly reduced and many accidents avoided as a result.



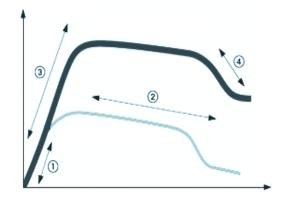
Legal

Brake assist systems have become mandatory for all newly launched car and light commercial vehicle types in the EU. The regulation will apply to all new vehicles from February 24, 2011 as part of a new EU regulation that aims to improve pedestrian safety.

Functions

Automatically gives full braking when it senses that is the intention of the driver

Technical Specs



- 1: The driver does not press the brake forcefully enough in case of an emergency. Therefore, not enough braking force is generated.
- 2: Usually, the driver decreased his/her pressure on the brake pedal after "slamming" it initially, causing a further reduction of braking force.
- 3: When the driver presses the brake pedal more rapidly then normal, brake assist automatically recognizes the situation as emergency braking and increases the braking force.
- 4: After the emergency brake situation, when the driver releases the brake pedal, the brake assist system reduces the amount of force simultaneously.

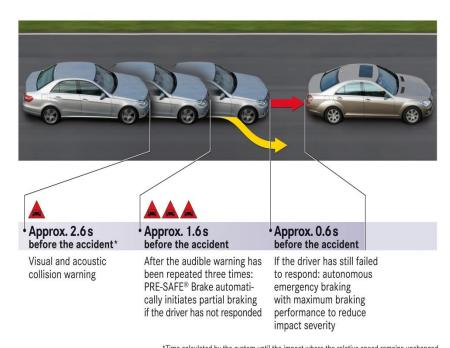
56 - autonomous emergency brake (AEB)

Objective

Collision warning incorporating braking. No automated steering control - only braking. With the aid of radar, LIDAR and/or camera systems, this technology actively assesses the driving environment for potential hazards. In particular current systems address rear end collisions but an oncoming vehicle will also activate the system. Specific pedestrian and cyclist aspects are covered in the VRU tab (19) The systems typically first warns of a potential collision and then provides a level of braking support:

- 1) enhancement of driver's braking
- 2) partial braking (automatic)
- 3) full braking (automatic)

The collision is therefore avoided or the crash severity is reduced with the possibility of reduced injury severity In the warning stages some systems pre-charge the brakes for activation. The system is useful in bad driving conditions, such as heavy rain or snow as well as at night when visibility is limited. An alarm will sound to warn the driver progressively louder signals as the vehicle closes in on the hazard.



^{*}Time calculated by the system until the impact where the relative speed remains unchanged

Functions

- Detecting an obstacle moving slowly
- Detecting a user on an intersecting course
- Detecting an oncoming user (in movement)
- Detecting a fixed obstacle
- Predicting that another user will stop or slow down
- Estimating a collision course with another user
- Evaluating a catching up on a slower road user
- Detecting a course deviation
- Detecting a road-related difficulty
- Pre-charging of brakes
- Activation of reversible occupant protection systems

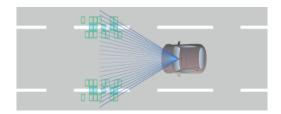
Technical Specs

AEB is based on radar/laser/camera which monitors the traffic situation ahead and provides automatic partial braking (40% or up to 0.4g deceleration) if the driver does not react collision warnings from the cockpit and the system detects a severe danger of an accident. The autonomous braking provides maximum braking force approximately 0.6 seconds before impact.

57 - lane departure warning (LDW)

Objective

LDW is comparable to a virtual road rumble. Drivers who unintentionally cross a road lane marking or the edge of the road receive a visual, audible or haptic warning that allows them to correct the situation. Haptic feedback options include a vibrating steering wheel or seat base. If the indicator is activated the system knows that the manoeuvre is intentional and allows it.



Functions

- Helps support the driver in keeping the vehicle in its lane of travel
- Avoidance of dangerous situations caused by inattention
- Effective warning through multileveled HMI-concept
- Avoidance of tire damage and the resulting breakdown costs
- Optional upgrading with intelligent Headlamp Control (IHC)
- Optional upgrading to Traffic Sign Recognition


Technical Specs

The LDW module uses this information on the basis of a time to lane crossing calculation to provide a warning to the driver in case of unintentional lane departure. The warning mechanism can be tuned for sensitivity – for example, the system can be set to warn only when the vehicle is actually crossing the lane marking, or give an early warning, before lane markings are crossed. The warning can be adapted to the type of road – for example, it could provide the driver with more slack in case of narrow roads or allow the driver to "cut" curves. In Lane Keeping Support (LKaS) the LDA is fused to the steering system, which is usually electrically-powered, to provide a light haptic feedback (torque input) to the steering wheel and to warn the driver of the situation.

58 - lane keeping assistant (LKA)

Objective

Lane keeping assistance (LKA) systems actively support the driver in maintaining lane position. These systems monitor the vehicles lane position with image processing technology in the same manner as lane departure warning systems. LKA provides additional torque to the steering wheel, which increases the resistance in the steering wheel. This makes it more difficult for the vehicle to drift, therefore reducing the occurrence of minor variations in lane position. This minimises the need for the driver to make small corrections in lane position, which as Bishop (2005) notes, can be a source of fatigue in long journeys on highways. LKA systems are typically only active at high speeds and on relatively straight roads. If sharp corners are detected (i.e. through frequent steering input from the driver) the system will disengage. Additionally, the system requires continuous driver steering input to ensure the driver is remaining vigilant and attentive.



Functions

- Detecting a course deviation
- Vehicle control (handling)
- Diagnosing driver state (alcohol, fatigue, health, attention, etc.)
- Detecting a user outside the frontal field of vision (behind, on the sides, or in blind spot)

Technical Specs

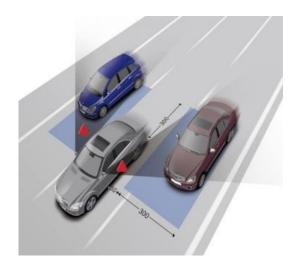
Lane Assist can be switched on and off by the driver. At the beginning of a new journey, the system restarts with the last on/off status: if the system has been switched off, it remains off at the beginning of the next journey. The system does not switch on by default at the start of a journey. Lane Assist relies on its camera to be able to distinguish road markings. In some cases, this might not be possible owing to poor contrast: driving towards a low sun, for example, or where there is little distinction between a lane marking and the side of the road. Similarly, Lane Assist may be unable to detect unusual lane markings such as in road works.

The maximum corrective steering torque is also limited to ensure that the driver can remain in control of the vehicle. If a higher torque is needed to bring the car back into lane, Lane Assist will be unable to correct the lane departure but, in such circumstances, it will warn the driver.

59 - blind spot monitoring (BSM)

Objective

The camera based monitoring system keeps watch for other vehicles travelling in the blind spot. When another vehicle enters the monitored zone a warning light is illuminated near the exterior side mirror. Both sides of the vehicle are monitored in the same way. This visual warning gives the driver a clear indication that another vehicle is alongside. The system also alerts the driver both to vehicles approaching from behind and vehicles in front being undertaken. Can also be radar based.



Functions

- Detecting a user outside the forward field of vision (behind, on the side or in blind spots)
- Assessing gaps when merging into or cutting across traffic
- Predicting that another user will stop or slow down
- Predicting the manoeuvre suited to the layout functioning
- Detecting a user outside the frontal field of vision

Technical Specs

System can be camera or radar based. If the system is radar based it should not have the same problems in poor visibility as camera systems can. Also radar based systems are able to detect fast approaching vehicles.

60 - seat belt reminder

Objective

System alerting the driver by means of sound and visual indications when a seatbelt should be worn. The reminder signal should be loud and clear but not annoying. The target is to remind people, who accept the benefits of the seat belts, that they have not fastened their belt.



Functions

- Sense belt usage
- Emit appropriate warning signals


Technical Specs

Activated by a pressure sensor under the passenger seat, some cars will intermittently flash the reminder light and sound the chime until the driver (and sometimes the front passenger, if present) fasten their seatbelts. The belt warning light may stay on for several minutes after the car is started if the driver's seat belt is not fastened.

62 - bending light

Objective

Bending Light refers to cornering lights or headlights that turn relative to the vehicle to boost visibility through bends (in reaction to steering angle and sometimes yaw).



Functions

- Improved vision in darkness and poor visibility (weather conditions) when manoeuvring through bends
- Cornering light illuminates to wider than traditional angle when turning corners (especially at junctions)
- Can be extra light or extension of AAFLS system (lamps swivel)

Technical Specs

Mostly part of the bi-xenon headlamp system. It makes night-time driving on winding routes even safer by increasing road illumination by as much as 90% compared with conventional headlamps. Now you will be able to see pedestrians, cyclists and animals at a much earlier stage in dark conditions.

The illuminated area when driving into a bend with 190 m radius (in relation to the centre lane marking) was previously 30 metres. The active light function, which follows the turning movements of the wheels, increases the illuminated area to 55 metres. The bi-xenon headlamp system, which includes dynamic headlamp range adjustment and a headlamp cleaning system, is controlled by a microcomputer that processes data from steering angle and speed sensors.

63 - adaptive light distribution

Objective

To adjust the light pattern for different road speeds and visibility (for example narrower beam on motorways)



Functions

 Take over the switching of high beam lights away from the driver to improve vision and to avoid dazzling oncoming drivers

Technical Specs

Sample implementation:

Motorway Mode: From a road speed of 90 km/h the new motorway mode is automatically switched on in two stages: in stage one the output of the xenon lamps is increased from 35 to 38 watts, and in stage two the range of the nearside headlamp is increased when a speed of 110 km/h is reached. The result is a uniform cone of light which illuminates the entire road width to a range of up to 120 metres. At the centre of this cone the driver is able to see around 50 metres further than with conventional low beams, which allows him to recognise vehicles, even at very long distances, and adapt his driving style accordingly.

Enhanced fog light mode: If visibility becomes less than 50 metres, the vehicle speed falls below 70 km/h and the driver switches on the rear fog lamp, the left bi-xenon headlamp swivels outwards by eight degrees and, at the same time, lowers the cone of light. This illuminates the nearside of the road more efficiently, while the wider beam reduces backglare in fog. The enhanced fog lamps remain switched on up to a speed of 100 km/h.

Oncoming traffic or vehicles ahead are automatically recognized, and the headlamp range is constantly adjusted so that the headlamp cone falls in front of other road users. As a result, dipped beam range can be extended to as much as 300 meters, without any blinding effects to other vehicles. In the cases of open and empty roads, high beams are automatically switched on.

64 - automatic headlights

Objective

To avoid a vehicle being unlit in darkness or in a covered area - improved visibility to other road users (front and rear of vehicle). To avoid poor visibility for a driver who has forgotten to turn the headlights on.



Functions

- Headlights and rear lights (driving lights) are activated if driver forgets to activate them in darkness
- Headlights and rear lights (driving lights) are switched on if the vehicle enters a tunnel or other covered area (multi story car park or road lined with dense trees)

Technical Specs

Most often a light sensor is mounted on the windscreen, often as part of the rear view mirror assembly. Often standard equipment on mid range and upwards versions of mid-range cars (for example Ford Focus). It is not possible to find any information regarding threshold levels. Some vehicles (e.g. Nissan Murano) offer different sensitivity levels as a switch.

65 - active pedestrian protection

Objective

To deploy a restraint device at the front of the vehicle to address pedestrian head impact to the vehicle. Concepts have been formed around deploying airbags and bonnets that pop up Sensors in the front bumper detect contact with a pedestrian.





Functions

• Provide restraint to a pedestrian's head

Technical Specs

Sensor can distinguish between pedestrians and other objects by mass and rigidity.

66 - intelligent brake lights

Objective

A full brake application is signaled differently than a normal brake application, so that the driver in the following vehicle is made aware of the emergency braking situation.



Functions

• Emit a different signal (e.g. flashing brake lights, activation of warning lights) on emergency brake applied by the driver

67 - speed limiter

Objective

Governor used to limit the top speed of a vehicle.

Functions

- Provide a means to set the maximum speed
- Limit can be overridden with throttle kickdown

Technical Specs

For some classes of vehicle and in some jurisdictions they are a statutory requirement, for some other vehicles the manufacturer provides a non-statutory system which may be fixed or programmable by the driver.


Many car and van models have driver-controlled speed limiters fitted or available as an optional accessory which can be set by the driver to any desired speed; the limiter can be overridden if required by pressing hard on the accelerator. The limiter may be considered as setting the maximum speed (with throttle kickdown to override it) easing the throttle to reduce speed, whereas cruise control sets the minimum speed (with the brake pedal to override it) pressing on the throttle to increase speed. The limiter may shift down through automatic gears to hold the maximum speed.

There are also fixed speed limiters to not allow certain high-powered cars to exceed high speeds, for example 250 km/h.

68 - head up display (HUD)

Objective

Transparent display that presents data without requiring users to look away from their usual viewpoints



Functions

- Display information to the driver
- Improve the driver's attentiveness on road traffic

Technical Specs

A typical HUD contains three primary components: a projector unit, a combiner, and a video generation computer. HUDs are split into four generations reflecting the technology used to generate the images.

First Generation: Use a CRT to generate an image on a phosphor screen, having the disadvantage of the phosphor screen coating degrading over time. The majority of HUDs in operation today are of this type.

Second Generation: Use a solid state light source, for example LED, which is modulated by an LCD screen to display an image. These systems do not fade or require the high voltages of first generation systems. These systems are on commercial aircraft.

Third Generation: Use optical waveguides to produce images directly in the combiner rather than use a projection system.

Fourth Generation: Use a scanning laser to display images and even video imagery on a clear transparent medium.

Newer micro-display imaging technologies are being introduced, including liquid crystal display (LCD), liquid crystal on silicon (LCoS), digital micro-mirrors (DMD), and organic light-emitting diode (OLED).

69 - low friction detection

Objective

To warn the driver of low friction levels on the road surface ahead. To prepare ADAS systems for a low friction surface. Note: Advanced dynamic driver assist functions such as ESC and traction control will detect low levels of friction (grip) 'underneath' the vehicle and act accordingly.

The definition here is that the warning of the situation ahead is given. It is very common for cars to have external temperature sensor with a display in the vehicle that will flash for low temperatures (typically at and below 2 or 3 degrees centigrade).



Functions

- Alert to the driver of a road surface condition ahead that will lead to low friction (grip)
- Automatic preparation of ADAS systems for low friction surface

Technical Specs

Compared to using dynamic sensors at the wheels this system uses environmental sensors to capture and calculate data ahead of the vehicle. Environmental and tire sensors. Environmental sensors provide data to the second sub-module which computes the environmental features:

An optical sensor measures changes in the amount of light that is reflected by the road surface directly in front of the front wheel (0.4 to 1.5 meters ahead).

A polarization camera detects differences in vertical and horizontal polarization caused by road surface conditions between 5 and 20 meters in front of the vehicle.

Finally, a laser scanner checks the weather conditions by detecting objects such as snow flakes or rain drops within a range of 50 to 100 meters ahead of the vehicle.

The road surface temperature is measured by a thermometer. An air thermometer measures the ambient temperature. In addition the intelligent tire sensors, which are integrated into the tires, deliver information about the current tire distortion of the rolling tire. The system warns against early stages of aquaplaning.

70 - daytime running light

Objective

Lighting device on the front of a roadgoing motor vehicle, installed in pairs, automatically switched on when the vehicle is moving forward, emitting white, yellow, or amber light to increase the conspicuity of the vehicle during daylight conditions.



Functions

- Turn on light when vehicles is driving
- Improve visibility during daytime

Technical Specs

Depending on prevailing regulations and vehicle equipment, the daytime running light function may be implemented by functionally specific lamps, by operating the low-beam headlamps or fog lamps at full or reduced intensity, by operating the high-beam headlamps at reduced intensity, or by steady-burning operation of the front turn signals. Compared to any mode of headlamp operation to create the daytime running light, functionally dedicated daytime running lights maximize the potential benefits in safety performance and minimize fuel consumption, glare, motorcycle masking, and other potential drawbacks.

71 - collision warning

Objective

System designed to reduce the severity of a longitudinal accident by issuing a warning to the driver.



Functions

- Monitor the traffic situation ahead
- · Detect imminent head on crash
- Warn the driver in a timely manner

Technical Specs

Uses radar and sometimes laser and camera sensors to detect an imminent crash. Depending on the technology, different types of objects can be detected under different conditions (fixed and moving objects, vehicles, pedestrians). Collision warning is similar to AEB without automatic braking.

72 - preventive occupant protection system

Objective

Prepare secondary safety systems for impact.



Functions

- Takes the slack out of the seat belts using reversible tensioners
- Optimize the occupants' seating position if electrically adjustable seats are fitted
- If there is much rotation or side slip and a side impact or roll-over is considered likely, it closes the electric windows and sunroof

Technical Specs

At speeds above 30km/h, preventive occupant protection system monitors the dynamic state of the vehicle (speed, rotation etc.) and the driver's inputs to steering, accelerator and brake, to determine whether or not emergency action is being taken. If so, the system deems that a collision is imminent: among other measures, it takes the slack out of the seat belts using reversible tensioners; optimizes the occupants' seating position if electrically adjustable seats are fitted; and, if there is much rotation or side slip and a side impact or roll-over is considered likely, it closes the electric windows and sunroof. Preventive occupant protection system is always on; it cannot be switched off by the driver and provides protection at all speeds above 30km/h. All of the actions taken by preventive occupant protection system are reversible: if the collision is avoided, tension is removed from the seat belts and the occupants can readjust their seats.

73 - alcohol lock system

Objective

Alcohol detectors typically analyze the level of alcohol intoxication of the user, and determine whether the individual is fit to operate the vehicle. Alcohol interlocks are integrated into the ignition of the vehicle, so that the vehicle is immobilized unless the user passes an alcohol detection test.



Functions

Diagnose driver condition in terms of breath alcohol level

Technical Specs

More detailed description of one implementation: Alcohol Lock utilizes methanol-based fuel cells, which is similar to the law enforcement alcohol test units. Users of Alcohol Lock will blow into a wireless handheld unit, which will analyze and transmit data back to Alcohol Lock inside the vehicle. Results will determine the level of alcohol from the driver as:

- Green: 0.0 0.1 g/l alcohol, the car's engine starts
- Yellow: 0.1 0.2 g/l alcohol, the car will start, but the driver should not drive
- Red: more than 0.2 g/l alcohol, the car's engine will not start.

Different levels of preset limit of the device can be tweaked according to differing country's legislation. Alcohol Lock will preserve the test results within 30 minutes after the engine has been turned off to prevent shortstop repeat process. Calibration and battery replacement includes removal of the units if owners do not wish to have it anymore. The Alcohol Lock handheld test unit is powered by wireless connection; as such, a driver does not need to run the test inside the vehicle in a perimeter of 10 meters from the car.

Alcohol Lock can be by-passed if required in two ways:

- 1. Bypass is possible in unlimited number of times
- 2. Bypass is only possible once.

74 - turn off assistant

Objective

Prevent collision of a truck or bus when turning right with a pedestrian or bicycle.



Functions

 Warn driver when pedestrian or bicycle approaches truck or bus while turning or starting to move

Technical Specs

Sensors at front and side of truck/bus detect approaching pedestrian or bicycle.

75 - backup warning aid

Objective

Improve visibility of area at the back of the car while it is reversing.



Functions

• Supply back view of the car while reversing.

Technical Specs

A rear mounted camera provides a view from the back of the car which is displayed on a monitor mounted in the cockpit.

76 - night vision

Objective

To allow drivers to see animals, pedestrians and cyclists further in darkness (sometimes poor weather conditions) than is possible with conventional headlights. To allow drivers to see in darkness, dark coloured animals and pedestrians and cyclists in dark clothing. With normal dipped lights, the driver's visibility is reduced to around 40 meters at night.



Functions

- Visual identification of animals, pedestrians or cyclists earlier than possible with conventional headlights more time to react if required
- Visual identification of animals, pedestrians or cyclists if in dark clothing possibly not possible to see with conventional headlights.
- Prevents dazzle to oncoming traffic that can be caused by using full head lights at night.
- Pedestrian detection is available on some systems image is analysed and moving objects (such as pedestrians) highlighted

Technical Specs

Active system or near-IR system that illuminates the night with projected infrared light. Can see warmer living things just as clear as it can spot colder, dead animals or non-living objects.

Passive system uses far-IR or FIR technology registering images based on body heat and produces images that resemble a photo negative.

77 - eCall

Objective

In case of a crash, an eCall-equipped car automatically calls the nearest emergency centre. Even if no passenger is able to speak, e.g. due to injuries, a 'Minimum Set of Data' is sent, which includes the exact location of the crash site. Shortly after the accident, emergency services therefore know that there has been an accident, and where exactly.



Functions

- Modification of accident consequences (outcome of injury)
- Modification of route choice likely to be small influence

Technical Specs

eCall cuts emergency services' response time. It goes down to 50% in the countryside and 60% in built-up areas. You can also make an eCall by pushing a button inside the car. Witnessing an accident, you can thus report it and automatically give the precise location. As eCall normally 'sleeps', it does not allow vehicle localisation outside emergencies.

78 - drowsy driver detection system

Objective

Detect drowsiness of the driver and issue a warning accordingly.



Functions

- Diagnosing driver condition (fatigue)
- Detecting deviation from the path

Technical Specs

There are several ways of detecting drowsiness:

One way is a video system that detects the eyes of the driver and measures directly the eye closure.

Another way is a neural network model used to estimate drowsiness using measures associated with lane keeping, steering wheel movements and lateral accelaration of the vehicle.

79 - tyre pressure monitoring and warning

Objective

The system for tyre pressure monitoring detects small pressure fluctuations locates the affected tires and informs the driver with warnings of varying urgency. A co-rotating wheel module with an integrated valve measures type pressure and temperature and transmits these data as an HF radio signal. Other systems use the ABS sensors to detect a wheel with a reduced rolling radius.



Functions

Diagnosing vehicle state (mechanical)

Technical Specs

Generally speaking, direct tire-pressure monitoring systems may offer the following features:

Measure (and may display) tire air pressure, with an accuracy able to detect under-inflation conditions of less than 25% of the recommended cold inflation pressure. Measure and display tire air temperature (optional). Locate tire involved in pressure defect (optional). React to fast and slow leaks (less than 5 s) for early warning. Do not require initialization or zero button, i.e., self-learning (optional). Can monitor spare-tire pressure. Can monitor tire pressure when stationary (direct TPMS only). Indirect detects the change in rolling radius of a wheel as the pressure decreases - compared to other tyres.

80 - traffic sign recognition

Objective

The system incorporates a digital display which informs the driver of all the respectively applicable road signs along the road. In particular speed limits signs are recognised and then displayed to the driver.



Functions

- Support if the driver is tired or misses the road sign through distraction
- · When the conditions of visibility are limited
- Warning of exceeding speed limit
- Speed reduction if coupled with ACC

Technical Specs

The traffic sign recognition system is based on colour vision. Only traffic signs that are highly important with respect to the driving context are shown to the driver, and different levels of emphasis, tied to the urgency of the warning, are applied to the signal to the driver. The speed limit sign, for example, will be displayed only if the vehicle exceeds the maximum speed allowed, or a traffic sign will be shown if the vehicle is approaching it at a potentially dangerous speed and, in both cases, there will be a different degree of importance (visual, acoustic, visual and acoustic, flashing, etc.) in line with the danger of the situation. This solution consists in a detection and classification of traffic signs based on a three-level algorithm and consisting of: colour segmentation, shape recognition and neural network.

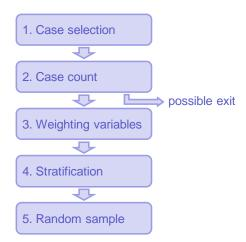
The final objective of the algorithm is to detect and classify just about all the traffic signs along the way. Colour segmentation was included for the purpose of obtaining a reply in real time, since segmentation based on colour is faster than the one based on shape. Two different methods are used to detect the shape; one is based on diagrams that overlap simple shape models while the other is based on the detection of the outline and of the geometric contour. The set of traffic signs taken into consideration was subdivided into different categories, in

accordance with their shape and colour. Finally, a neural network was built and instructed for each group of traffic signs. Special devices are used to reduce dependence on external lighting conditions: this is extremely important in terms of good performances in the early morning and late afternoon hours, when sunlight presents a considerable deviation towards the red spectrum.

Appendix C Sampling Procedure

The sampling procedure consists of the five steps outlined below. It has to be applied to the original in-depth data sample of each years of data.

Overview of sampling procedure:



1. Case selection

The accidents selected for IGLAD shall apply to the definition of a road accident by the police in the same country as the Data Provider. Single pedestrian and suicide cases shall be excluded.

For **2019 data** from the two previous years, **2017 – 2018**, can be included.

Only accidents with at least one person coded as injured by the police shall be considered. If police reports hospital treatment of an occupant (INJSEVER is coded "injured") and diagnosis is "not injured" (MAIS = 0), the case should be included in IGLAD. Cases with an unknown rate of less than 20 % of the CDS variables shall be considered. 100 % sketches have to be provided and 80% have to be optimal (TWG on March, 23rd 2015, TWG on April, 17th 2017) which means:

- CAD-files
- Final position (if unknown, make a circle around possible area)
- Collision position
- Trajectories, if possible (made by the reconstructor, move of CoG)
- Scaled

Case count

If number of available cases is not significantly greater than target sample size, no sampling is applied (finish here).

3. Weighting variables

Choose three variables that are also present with a complete crosstab in the national statistics.

If variables are not available in national data, use 'location of accident', 'accident severity', and 'participant type'.

If available in national statistics, these variables are also the preferred ones to choose.

4. Stratification

Sort data set according to accident year and the weighting variables chosen in step 3. Each combination of values from these variables defines one stratum.

5. Random sample

Take an appropriate number of random cases from each stratum to generate the correct total sample size. This can be achieved for example by selecting every n-th case where n is approximately the original sample size divided by the target sample size.

Appendix D ACCTYPE for left-hand traffic

The following labels and pictures are only valid for left-hand traffic.

For labels and pictures for right-hand traffic see: Codebook variable ACCTYPE.

TYPE 1: Loss of control accident

- 101 LC right turn
- 102 LC left turn
- 103 LC right turn overtaking
- 104 LC left turn overtaking
- 109 LC direction of turn unknown
- 111 LC deviated right of way to the right
- 112 LC deviated right of way to the left
- 113 LC deviated left of way to the left overtaking
- 114 LC deviated right of way to the left overtaking
- 119 LC deviated right of way, direction of turn unknown
- 121 LC while turning off or into another street to the right
- 122 LC while turning off or into another street to the left
- 123 LC deceleration lane
- 129 LC while turning off or into another street to the right or direction unknown
- 131 LC non-straight street, bending to the right
- 132 LC non-straight street, bending to the left
- 133 LC non-straight street, bending to the right overtaking
- 134 LC non-straight street, bending to the left overtaking
- 139 LC non-straight street, direction of bending unknown
- 141 LC straight road
- 142 LC straight road overtaking
- 149 LC straight road unknown

- 151 LC gradient and right turn
- 152 LC gradient and left turn
- 153 LC gradient, straight road
- 159 LC gradient, street course unknown
- 161 LC traffic island and right turn
- 162 LC traffic island and left turn
- 163 LC traffic island, straight road
- 169 LC traffic island, street course unknown
- 171 LC bottleneck and right turn
- 172 LC bottleneck and left turn
- 173 LC bottleneck, straight road
- 179 LC bottleneck, street course unknown
- 181 LC bumpy road and right turn
- 182 LC bumpy road and left turn
- 183 LC bumpy road, straight road
- 189 LC bumpy road, street course unknown
- 199 LC other driving accidents

TYPE 2: Turning off accident

- 201 TO following veh. behind right turning veh.
- 202 TO following veh. besides right turning veh.
- 203 TO right turning cyclist from bicycle lane and following veh.
- 204 TO veh. that changes lane for turning right and following veh.
- 209 TO unspecified if 201 204
- 211 TO right turning veh. and oncoming traffic in lane, straight
- 212 TO right turning veh. and oncoming, left turning vehicle
- 213 TO right turning veh. and oncoming, left turning vehicle on separate lane

- 214 TO right turning veh. and oncoming, left turning vehicle on separate lane (no right of way)
- 215 TO right turning veh. and oncoming, right turning vehicle
- 219 TO right turning veh., driving direction not specified
- 221 TO right turning veh. and pedestrian in same direction
- 222 TO right turning veh. and pedestrian in opposite direction
- 223 TO right turning veh. and cyclist from bicycle lane in same direction
- 224 TO right turning veh. and cyclist from bicycle lane in opposite direction
- 225 TO right turning veh. and railway gate
- 229 TO right turning veh., unspecified if 221 225
- 231 TO following veh. behind left turning veh.
- 232 TO following veh. besides left turning veh.
- 233 TO veh. that changes lane for turning left and following veh.
- 239 TO left turning veh., unspecified if 231 233
- 241 TO left turning veh. and pedestrian in same direction
- 242 TO left turning veh. and pedestrian in opposite direction
- 243 TO left turning veh. and cyclist from bicycle lane in same direction
- 244 TO left turning veh. and cyclist from bicycle lane in opposite direction
- 245 TO left turning veh. and railway gate
- 249 TO left turning veh., unspecified if 241 245
- 251 TO two veh. turning right
- 252 TO two veh. turning left
- 259 TO two veh. unknown turning direction
- 261 TO veh. turning right and veh.waiting mandat.
- 262 TO veh. turning left and veh.waiting mandat.
- 269 TO veh. turning in unknown direction and veh.waiting mandat.
- 271 TO veh. from left turning priority road and other vehicle
- 272 TO veh. from left turning priority road and pedestrian

- 273 TO veh. turning right from left turning priority road and pedestrian
- 274 TO veh. from right turning priority road and pedestrian
- 275 TO veh. turning left from right turning priority road and pedestrian
- 279 TO unknown if 271-275
- 281 TO veh. turning right with green arrow light and oncoming traffic ahead
- 282 TO veh. turning right with green arrow light and pedestrian
- 283 TO veh. turning right with green arrow light and bicycle on bicycle lane
- 284 TO veh. turning left with green arrow light and pedestrian
- 285 TO veh. turning left with green arrow light and bicycle on bicycle lane
- 286 TO veh. turning left with green arrow light and veh. turning right
- 289 TO unknown if 281-286
- 299 TO other

Type 3: Turning in / crossing accident

- 301 TIC despite vehicle with right of way from the right
- 302 TIC veh. with right of way from right and turning right
- 303 TIC veh. with right of way from right and turning left
- 304 TIC veh. with right of way from right and turning left with additional lane
- 305 TIC veh. with right of way from right and ending lane
- 306 TIC veh. with right of way from right and turning right
- 309 TIC veh. with right of way from left and unknown direction
- 311 TIC passing veh. with right of way from the right and driving straight
- 312 TIC passing veh. with right of way from the right and turning right
- 313 TIC passing veh. with right of way from the right and turning left
- 314 TIC passing veh. with right of way from the right and turning left with additional lane
- 315 TIC passing veh. with right of way from the right and turning left with ending lane
- 319 TIC passing veh. with right of way from the right and unknown direction

- 321 TIC veh. with right of way from left and driving straight
- 322 TIC veh. with right of way from left and turning right
- 323 TIC veh. with right of way from left and turning left
- 324 TIC veh. with right of way from left and turning left with additional lane
- 325 TIC veh. with right of way from left and ending lane
- 326 TIC veh. with right of way from left and turning right
- 329 TIC veh. with right of way from left and unknown direction
- 331 TIC passing veh. with right of way from the left and driving straight
- 332 TIC passing veh. with right of way from the left and turning right
- 333 TIC passing veh. with right of way from the left and turning left
- 334 TIC passing veh. with right of way from the left and turning left with additional lane
- 335 TIC passing veh. with right of way from the left and turning left with ending lane
- 339 TIC passing veh. with right of way from the left and unknown direction
- 341 TIC bicycle with right of way from bicycle lane right and straight
- 342 TIC bicycle with right of way from bicycle lane left and straight
- 343 TIC bicycle with right of way from oncoming bicycle lane right and straight
- 344 TIC bicycle with right of way from oncoming bicycle lane left and straight
- 349 TIC bicycle with right of way from bicycle lane street-side, unknown direction
- 351 TIC turning priority road and oncoming traffic straight ahead
- 352 TIC turning priority road and veh. from the left
- 353 TIC turning priority road and veh. from the right
- 354 TIC turning priority road and oncoming traffic turning right
- 355 TIC turning priority road, both veh. with yield to priority road
- 359 TIC unknown if 351-355
- 361 TIC unguarded railway crossing on intersection
- 362 TIC unguarded railway crossing on lane
- 363 TIC guarded railway crossing on intersection
- 364 TIC guarded railway crossing on lane

- 369 TIC railway TIC not further specified
- 371 TIC crossing bicycle from the left side
- 372 TIC crossing bicycle from the right side
- 373 TIC crossing bicycle parallel
- 374 TIC crossing bicycle on intersection
- 379 TIC unknown if 371-374
- 399 TIC others

Type 4: Pedestrian crossing road accident

- 401 PC crossing street from right
- 402 PC from the right onto roadway without obstacle while overtaking
- 403 PC from the right onto roadway without obstacle while passing
- 404 PC from the right onto roadway without obstacle while being passed
- 405 PC from the right onto roadway without obstacle in between oncoming traffic
- 409 PC unknown if 401-405
- 411 PC from the right onto roadway with obstacle
- 412 PC from the right onto roadway with obstacle while overtaking
- 413 PC from the right onto roadway with obstacle while passing
- 414 PC from the right onto roadway with obstacle behind solid obstacle
- 419 PC unknown if 411-414
- 421 PC from the left onto roadway
- 422 PC from the left onto roadway while overtaking
- 423 PC from the left onto roadway while passing
- 424 PC from the left onto roadway behind solid obstacle
- 429 PC cross the street, unknown if 421-424
- 431 PC from the right, before intersection without obstacle
- 432 PC from the right, before intersection without obstacle while overtaking

- 433 PC from the right, before intersection without obstacle while passing
- 434 PC from the right onto roadway without obstacle while being passed
- 435 PC from the right onto roadway without obstacle between oncoming traffic
- 436 PC from the right onto roadway with obstacle on additional lane
- 439 PC unknown if 431-436
- 441 PC from the right, before intersection with obstacle
- 442 PC from the right, before intersection with obstacle while overtaking
- 443 PC from the right, before intersection with obstacle while passing
- 444 PC from the right onto roadway with obstacle behind solid obstacle
- 449 PC unknown if 441-444
- 451 PC from the left before intersection
- 452 PC from the left before intersection while overtaking
- 453 PC from the left before intersection while passing
- 454 PC from the left before intersection behind solid obstacle
- 455 PC from the left before intersection on additional lane
- 459 PC unknown if 451-455
- 461 PC from the right before intersection
- 462 PC from the right before intersection while overtaking
- 463 PC from the right behind intersection while being passed
- 464 PC from the right behind intersection between oncoming traffic
- 465 PC from the right behind intersection behind solid obstacle
- 469 PC unknown if 461-465
- 471 PC from the left behind intersection
- 472 PC from the left behind intersection while overtaking
- 473 PC from the left behind intersection behind solid obstacle
- 479 PC unknown if 471-473
- 481 PC from the right behind turning priority road to the right
- 482 PC from the left behind turning priority road to the right

- 483 PC from the right behind turning priority road to the left
- 484 PC from the left behind turning priority road to the left
- 489 PC unknown if 481-484
- 491 PC diagonally on intersection from the right
- 492 PC diagonally on intersection from the left
- 493 PC while entering veh. on middle of the road
- 494 PC while exiting veh. on middle of the road
- 499 PC others

Type 5: Stationary traffic accident

- 501 ST vehicle parking on the left
- 502 ST vehicle parking on the right
- 509 ST vehicle side unknown
- 511 ST evading veh. and following parking veh. on the left
- 512 ST evading veh. and following parking veh. on the right
- 519 ST unknown if 511 or 512
- 521 ST evading veh. and oncoming parking veh. on the left
- 531 ST evading veh. and pedestrian in opposite direction and parking veh. on the left
- 532 ST evading veh. and pedestrian in opposite direction and parking veh. on the right
- 533 ST evading veh. and pedestrian in same direction and parking veh. on the left
- 534 ST evading veh. and pedestrian in same direction and parking veh. on the right
- 539 ST unknown if 531-534
- 541 ST stopping or parking same direction to the left
- 542 ST stopping or parking same direction to the right
- 543 ST stopping or parking opposite direction to the right
- 549 ST unknown if 541-543
- 551 ST starting or parking out longitudinal on the left, same direction

- 552 ST starting or parking out longitudinal on the right, same direction
- 553 ST starting or parking out longitudinal on the left, opposite direction
- 554 ST starting or parking out longitudinal on the right, opposite direction
- 555 ST starting or parking out longitudinal on the left, same direction to the left
- 559 ST unknown if 551-555
- 561 ST parking out forward from perpendicular position on the left
- 562 ST parking out forward from perpendicular position on the right
- 569 ST unknown if 561 or 562
- 571 ST parking out backward from perpendicular position on the left
- 572 ST parking out backward from perpendicular position on the right
- 579 ST unknown if 571 or 572
- 581 ST door opening while getting in or out on the left
- 582 ST door opening while getting in or out on the right
- 583 ST loading or unloading on the left
- 584 ST loading or unloading on the right
- 589 ST unknown if 581-584
- 591 ST veh. turning right and parking veh. on the left
- 592 ST veh. turning right and parking veh. on the right
- 593 ST veh. turning left and parking veh. on the right
- 594 ST veh. turning left and parking veh. on the left
- 599 ST others

Type 6: Longitudinal traffic accident

- 601 LT longitudinal traffic
- 602 LT veh. and follower 2nd lane
- 603 LT veh. and follower 3rd lane
- 604 LT veh. and follower 4th lane

- 609 LT unknown if 601-604
- 611 LT congestion and follower 1st lane
- 612 LT congestion and follower 2nd lane
- 613 LT congestion and follower 3rd lane
- 614 LT congestion and follower 4th lane
- 619 LT unknown if 611-614
- 621 LT veh. waiting mandatory and follower
- 622 LT veh. waiting mandatory and follower on ending lane
- 623 LT veh. waiting mandatory and follower before intersection or traffic light
- 624 LT veh. waiting mandatory and follower at railway crossing
- 629 LT unknown if 621-624
- 631 LT lane change to the right because of veh. ahead and follower
- 632 LT lane change to the right because of congestion and follower
- 633 LT lane change to the right because of ending lane and follower
- 634 LT lane change to the right because of mand. direction of travel and follower
- 635 LT lane change to the right after passing on the left and follower
- 639 LT lane change to the right (unknown reason) and follower
- 641 LT lane change to the left because of veh. ahead and follower
- 642 LT lane change to the left because of congestion and follower
- 643 LT lane change to the left because of ending lane and follower
- 644 LT lane change to the left because of mand. direction of travel and follower
- 645 LT lane change to the left after passing on opposite lane and follower
- 646 LT lane change to the left after passing on parallel lane and follower
- 649 LT lane change to the left (unknown reason) and follower
- 651 LT parallel driving in same direction
- 652 LT parallel driving during overtaking in same direction
- 661 LT overtaking veh. and oncoming traffic
- 662 LT overtaking veh. and oncoming pedestrian

- 663 LT overtaking veh. and pedestrian in same direction
- 664 LT overtaking veh. and parking veh.
- 669 LT unknown if 661-664
- 671 LT pedestrian and veh. in same direction left lane
- 672 LT pedestrian and veh. in opposite direction left lane
- 673 LT pedestrian and veh. in same direction right lane
- 674 LT pedestrian and veh. in opposite direction right lane
- 675 LT pedestrian sitting/standing, no direction
- 679 LT unknown if 671-675
- 681 LT encountering vehicles on roadway
- 682 LT encountering vehicles in curve
- 683 LT encountering vehicles at turning priority road
- 684 LT encountering vehicles on roadway
- 685 LT encountering vehicles and a gap with one travelling direction
- 686 LT encountering vehicles and a gap with two or more travelling direction
- 689 LT unknown if 681-686
- 699 LT other

Type 7: Other accident

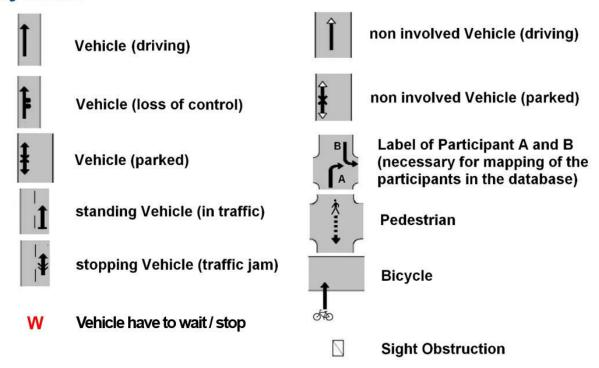
- 701 Other parker parker on the road
- 702 Other parker vs. parker besides the road
- 703 Other parker vs. parker at car park
- 709 Other unknown if 701-703
- 711 Other backing up by driving and parker behind
- 712 Other backing up by rolling and parker behind
- 713 Other backing up and pedestrian
- 714 Other backing up and crossing traffic on the road

- 715 Other veh. backing out from the right side and crossing traffic on the road
- 716 Other veh. backing out from the right side and crossing traffic on the road
- 719 Other unknown if 711-716
- 721 Other u-turn and following traffic
- 722 Other u-turn and oncoming traffic
- 723 Other u-turn and oncoming traffic after traffic island
- 724 Other u-turn and parking veh. on opposite lane
- 725 Other u-turn to the left and oncoming traffic
- 726 Other u-turn to the left and following traffic
- 729 Other u-turn, other details / unknown if 721-726
- 731 Other moving obstacle cargo
- 732 Other moving obstacle other
- 741 Other veh. breakdown after accident
- 742 Other vehicle breakdown without accident
- 749 Other unknown if 741 or 742
- 751 Other animal on roadway wild game
- 752 Other animal on roadway pet without supervision
- 753 Other animal on roadway pet with supervision
- 759 Other unknown if 751-753
- 761 Other fatigue (physical disability)
- 762 Other qualm (physical disability)
- 763 Other other disability without alcohol
- 771 Other sudden technical failure tires
- 772 Other sudden technical failure windshield
- 773 Other sudden technical failure brakes
- 774 Other sudden technical failure steering control
- 775 Other sudden technical failure other
- 799 Other all other accidents

99999 - unknown

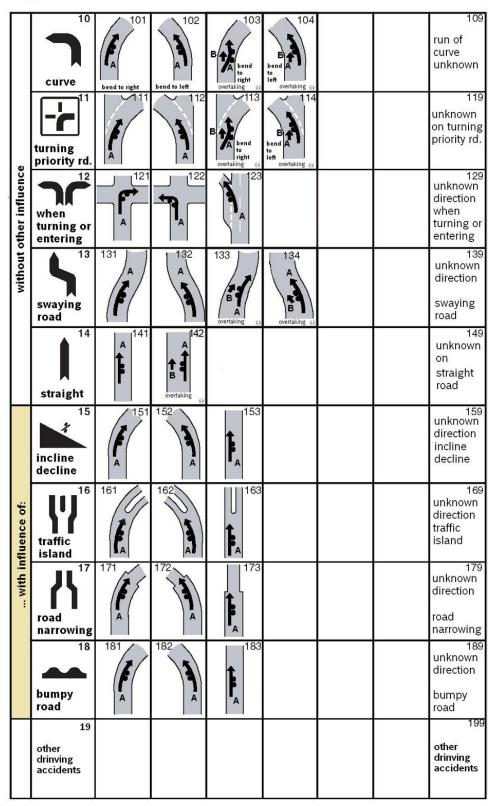
Defined labels:

Symbols



Left-hand traffic

Type 1: Loss of control accident



Left-hand traffic

Type 2: Turning off accident 月203 209 unknown B following following change lane for turning of cyclist from bicycle lane traffic traffic 211 212 215 213 1214 turning off (right unknown В oncoming oncoming traffic traffic 221 222 LB 223 J 224 I 225 unknown special path/track special path/track 231 J 232 L 233 unknown following following traffic change lane for turning off traffic 242 242 J 241 J 244 I 245 249 unknown special path/track special path/track J 252 (unknown directions two turning two turning vehicles vehicles 269 unknown 26 directions turning- and waiting veh. turning-/waitingif not Type 3 if not Type 3 vehicle 27 271 unknown directions turning to leave priory road a priory road 282 1281 283 |B 285 286 284 unknown directions at turning signals turning veh. at turning signals 299 unknown unknown or other or other turning off turning off accidents accidents

Left-hand traffic

302 303 304 the right unknown details from the right (s.306)312 313 314 overtaker from right unknown details straight priority road from the right 322 J 321 (323 324 326 ₽ В В from the left unknown A from the left (s.326) details 333 J 331 **▶** B В overtaker from left overtaker unknown from the left details в 344 342 341 343 В from bicyclepath unknown bicycle path В details 352 35 353 355 359 -В turning priorityroad turning unknown priority road details 362 363 364 36 iunction junction level crossing level crossing unknown details vith gate **J**374 371 372 373 ₫ð crossing or entering bicycle unknown crossing or entering bicycle details unknown unknown or other or other turning in/ turning in/ crossing crossing

Type 3: Turning in / crossing accident

Left-hand traffic

Type 4: Pedestrian crossing road accident

_				1.100.1	1 101 1	1.105.1	1	100
on road no junction	40 from right	401 A B	402 A B	403 A B	404 X B	405		409 pedestrian on road
	without sight obstruction	A	↑ A			A A B		from right unknown details
	41 from right	411 1 B	412 1 B	413 1 B	414 A B			419 pedestrian on road
	with sight obstruction		ŢŢ	# Î	tree, fence			from right sight obstr. unknown details
	42 from left	421 B ₹	422 B	423 B	424 B			429 pedestrian on road
	without or with sight obstruction	Î _A	†	A sight obstruction	A sight obstruction			from left unknown details
before junction	43	431	432	433	434	435	436 ∱	439 pedestrian
	from right without sight obstruction	1 A B	1 A B	‡ Î ^A B	↑ B	1	B	before junction from right sight obstr. unknown details
	44	441 — B is —	442	443 - • -	444 B •			449 pedestrian
	from right	↑	↑↑ 1 B	111 B	1			before junction from right sight obstr.
	with sight obstruction	I Į	I A	I,I	tree, fence			unknown details
	45 from left	451	452	453	454 → ∱B ←	455		459 pedestrian
	without or	·····································	<u></u>			77		before junction from left
	with sight obstruction			Sight obstruction	A sight obstruction	ÅВ		unknown details
behind junction	46	461	462 •	463	464	465 ∤ B		469 pedestrian
	from left	↑ ^X B	↑ ↑ B	↑ ↑	↑			behind junction from right
	without or with sight obstruction	1			JI IC	sight obstruction		unknown details
	47	471	472	473				479 pedestrian
	from left	B ₹	B	BIX				behind junction
	without or with sight obstruction			sight obstruction				from left unknown details
	48	481	482	★ ⁴⁸³	484	In Case of	f Traffic Lights	489
		₽ B		B	₽ B		pedestrian on turning priority road	
turning priority road		A K		$\bigcap_{A} \bigcap$	A A		lent Type 2 off accidents)	unknown details
49 at junctions:		491 次	492	493 ★ ▲	494			499
diag	gonal cross or ing on/off trams or Bus	B B	В	- ATB	[™] B		8	pedestrian crossing
	er Pedestrian	A T	A	Bus A Tram	Bus or Tram			unknown details or other
		-/1						

Left-hand traffic

run into run into unknown/othe details swing out and following traffic unknown/othe details swing out and oncoming traffic 532 B ↑ ВХ♠ В swing out and pedestrian unknown/othe details 541 542 stopping parking В stopping В Гв also Busstop unknown/othe details 55 551 552 559 В В driveaway/ leaving a parking pl./ lateral unknown/othe details 561 leaving parking place forewards transverse Iв details 571 leaving parking place backwards backwards transverse unknown/othe details 58 581 582 584 door/ getting in/out of vehicle loading unknown/othe details door or getting in/out loading loading getting in/out 593 other or vehicle unknown turning in/ accidents turning off with parking

Type 5: Stationary traffic accident

Left-hand traffic

other

traffic

vehicle В В driving in front vehicle driving in front uncertain 612 traffic iam in front В В В traffic lane A jam A uncertain Vehicle in front 621 623 624 traffic lights В В **‡** _В В priority vehicle Α level crossing 631 634 lane lane change to right change to right unknown/other details because. 649 644 64 lane change change to left to left unknown/other details because... side by side 669 В overtaking overtaking oncoming traffic traffic unknown/othe details 67 671 672 673 京 674 в ∱ **↑**"B ķ В∤ × В В 1_A t Pedestrian Pedestrian sitting/standing (no direction) Pedestrian unknown/othe details A A 68 683 681 682 684 B head- on encounter head- on unknown/other details encounter No Type 1 (Driving) Accidents!! unknown/ unknown/ other other accident in accident in longitudinal traffic longitudinal traffic

Type 6: Longitudinal traffic accident

Left-hand traffic

Type 7: Other accident

70	♣ 701	702 B	703				709
†	Ī A	A	P				parking vehicle
parking vehicle	#		at car park				unknown/other details
backing up	711 A B driving	712 A B	713 A **B		715 A B backing out	716 ←→ A rolling without driver	719 backing up unknown/other details
Q u-turn	721 A B	722 B A	723 B A	724 B A	725 B A	726 A B	729 u-turn unknown/other details
not fixed object	731 7 A	732 A other					
broken down vehicle	741 B A accident	B 742 A break down					749 break down unknown/other details
animal	751 A wild animal	752 A unattended domestic anim.	753				759 animal unknown/other details
sudden physical disability	761 J.zz A falling asleep	762	763 A other (no alcohol)				
sudden vehicle damage	771 A tyre	772	773 A brakes	774 S A steering	775 A other damage		
78							
79 all other accidents							799 other accident

Appendix E Guidelines for IGLAD accident sketches

All sketches have to be scaled and have English description. 80 % of the sketches have to be optimal, which means:

Vectorized CAD-files

including:

- Final position (If unknown, short note if assumed)
- Collision point (If unknown, make a circle around possible area)
- **Trajectories**, if possible (CoG for pre- crash, in- crash and post-crash)
- Scale

The accident sketch is the basis for the reconstruction of traffic accidents. Furthermore, the accident sketch gives an overview about the accident initiation. All details that are necessary for the accident reconstruction should be included in the sketch.

Accident sketches should base on the following tools and methods:

Tools

Traditional measuring instruments:

- Measuring tape
- Measuring wheel (odometer, accuracy within ± 5cm)

Electronic measuring equipment:

- Laser distometer
- Laser scanner
- Digital water-level

Methods

At the accident site the following methods are used:

- Rectangle-(coordinate) measuring method
- Triangle measuring method
- Photogrammetric measuring method
- Measuring method for curves
- Laserscan

The application of a suitable method and the selection of the measuring instrument is decided by the investigator depending on the situation on the accident site. A fixed presetting is not possible/useful due to the different accident situations (traffic density, available time, light and weather conditions etc.).

If the creation of a sketch at the accident site is not feasible (e.g. due to high traffic, missing knowledge about the actual accident site) the accident sketch will be created in reworking.

The sketch is later transferred into a CAD program. During that process the raw sketch (hand-made) is processed to the digital accident sketch. To reproduce the appearance of the road layout aerial images can be used.

The following represents the necessary contents of an accident sketch.

1. Traffic Area

The accident sketch represents the traffic area around the accident scene. Therefore, the following requirements should be considered:

The sketch should cover the collision point and the surrounding traffic area within (at least) the "length" of the permitted speed assimilated in meter (Example: urban area, crossing accident, permitted speed = 50 kph means that the sketch should cover the road of both involved parties up to 50 m in both directions). On motorways at least 200 m should be covered.

This length has to be seen as the minimum range. In general, the location of the critical (accident causing) situation has to be part of the accident sketch.

For example: If a vehicle collides on a straight road after driving through a curve, the passed curve is necessarily part of the accident sketch.

The sketch should include the following elements of the traffic area:

Road geometry
 (limited by the edge of the carriageway, curbs)

All road markings

(in principle; i.e. a scaled illustration of the different lines is not required in almost all cases (e.g. the distance of the gaps of interrupted lines). To show the correct marking type the relevant layer should be used (see below "Layer"). By using the right marking types the carriageway will be represented (lanes, cyclepaths, etc.).

Furthermore, additional markings (e.g. arrows with permitted driving directions)) should be part of the sketch (again in principle).

Traffic control devices, traffic signs, traffic lights

Slope information

The longitudinal and lateral slope has to be stated for each involved vehicle in their direction of travelling. If there are relevant changings in the slope this should be also considered in the accident sketch (dashed line, dotted line, etc.). Usually roads have a lateral slope: Either the road has a one-sided slope or the highest point is in the mid of the road and there is a slope towards both edges of the road. In all cases each slope has to be measured.

2. Environment and view obstacles

The sketch should further contain all relevant elements in the environment that are necessary for the reconstruction of the accident:

Collision objects

Every collision object has to be in the sketch. Round collision objects (poles, pillars, trees, ...) require an indication of the diameter.

If there is an impact on planar objects (e.g. guardrails), the contact area should be presented separately as collision area.

In order to follow the driving line of the vehicles in the roadway, it may be necessary to include further objects in the direct environment of the potential trajectory of the vehicle.

Traffic control devices

All elements which guide the vehicle (e.g. guard rails, posts, railings, ...) should be included in the sketch (similar to collision objects).

Roadside profile

The roadside profile is part of the accident sketch for collisions with objects beside the road and/or all accidents where a vehicle left the road. Then, the profil is provided in cross-sections for the point of road departure and/or object collision. In case of changing profiles different sections are necessery. To ensure a better readability of the profiles they are not drawn with a scale of 1:200. However, they have to be dimensioned in the sketch.

View obstacles

View obstructions should be included in the sketch. This is often relevant for accidents involving two or more participants. Here, all (potential) view obstructions (parked or standing vehicles, walls, buildings, trees, fences, etc.) have to be specified in the sketch with their exact position. A distinction between permanent and non-permanent view obstacles is made.

Driving/Standing vehicles (not parked vehicles) as view obstacles have to be drawn in principle with their probable position. Their exact position cannot be defined because this ic changing over time.

View obstructions can also be relevant in single vehicle accidents (resulting from the road design or the environment). Usually they cannot be drawn directly into the sketch but should be described in an additional remark.

3. Accident marks and traces

All discovered marks have to be measured and provided in the accident sketch. If they cannot be measured accurately they should nevertheless be drawn described specifically (e.g. "end position, derived from police images").

Final positions

The vehicles have to be drawn in their final positions using realistic vehicle shapes. If the final position can not be identified exactly (e.g. final position of bicycles on the basis of witness statements) an area covering the probable final position should be marked in the sketch. The same applies for the final positions of persons.

Marks

If possible every mark should be allocated to the causing participant. Furthermore, the marks should be labelled as exact as possible, including the type of mark, e.g.:

braking mark
 drifting mark
 scratch mark
 skidding mark
 slipping mark
 pitting marks

- liquids - areas with (glass) splinters

- abrasion mark (e.g. from pedestrian's / cyclist's clothing

Areas in the roadside with thrown up earth should also be mentioned as collision area or mark of a participant.

Collision areas, collision point

The identified collision point/area has to be marked in the sketch in principle. In addition to the basic accident sketch the reconstruction creates an accident reconstruction sketch in which the collision positions of the involved vehicles are given.

4. Driving lines (trajectories)

The driving lines of the involved participants have to be drawn in dependence of the direction of the vehicle up to the first collision. The trajectory ends at the center of gravity of the vehicle in the collision position. The trajectory is first coarsely specified and drawn precisely later by the reconstruction. The correction is made in the re-construction accident sketch (ZU).

Parking (standing) Vehicles will also receive a driving line. This one is specified in the longitudinal direction of the vehicle and ends behind the outermost longitudinal extension of the vehicle.

For pedestrians an estimated running line is drawn in the form of a driving line.

5. Descriptions

The following descriptions have to be given at least:

- Vehicles / persons involved in resting position
- Driving lines of vehicles / persons involved
- Nature of participation (for example: Part. 01: pedestrian, Part. 02: Mercedes Vito...)
- Street names (locality)
- Road directions at distance courses
- Traces
- Collision areas and objects
- Other, for the duration of the accident necessary comments (eg. "icy areas", "slope change", etc ...)

6. Additional tools

To scale the sketch a measure scale must be specified. Furthermore, polar aligned the sketch of a north arrow. To give an explanation of the accident, a suitable text field with the details of the accident, the accident time and the day of sketching has to be completed.

Appendix F Codebook change log

V1.19 - Codebook_IGLAD_2024

VARIABLES:

Variable COUNTRY Variable CASENR	Edir Edit	KR added as code Description changed (4x)
Variable EMARRIV	Delete	
Variable NROPPN1/2	Edit	Range extended to 0 - 99999
Variable PARTCNT	New	
Variable VEHICNT	New	
Variable PERSCNT	New	
Variable INJRCNT	New	
Variable VEHMAKE	Edit	New code 144 - Bombardier
		New code 1312 - NIII

New code 1312 - NIU New code 1118 - Ligier New code 909 - Jiangling New code 228 - Changcheng New code 2510 - Zotye

PLAUSIBILITIES

Plausibility ID121	Deleted	Automatic checks done on ICHECK server
Plausibility ID122	Deleted	Automatic checks done on ICHECK server
Plausibility ID123	Deleted	Automatic checks done on ICHECK server
Plausibility ID124	Deleted	Automatic checks done on ICHECK server
Plausibility ID125	Deleted	Automatic checks done on ICHECK server
Plausibility ID126	Deleted	Automatic checks done on ICHECK server
Plausibility ID127	Deleted	Automatic checks done on ICHECK server
Plausibility ID137	New	Numbering of SYSNRs
Plausibility ID252	New	No OCCUPANT table w/o PARTICIPANT table

APPENDIX AND PREFACE:

Preface	update	Updated with current information
Appendix H	update	Airbag 2024 publication added

V1.18 - Codebook_IGLAD_2023

VARIABLES:

Variable STATUS Variable COUNTRY Variable VEHMAKE Variable VEHMAKE Variable ACCTYPEA Variable ACCTYPEB Variable REGYEAR Variable POWER Variable SEATS Variable DECEL1/2 Variable DECDIST/2 Variable NROPPON1	Delete Edit Edit Edit Edit Edit Edit Edit Edit	New code "KR" for South Korea New code 328 – Daimler Truck Code deleted: 406 – Evo Bus Range adapted (1 - 99; 99999) Range adapted (1 - 99; 99999) Range adapted (1900 – 2099; 99999) Range adapted (1 – 1000; 99999) Range adapted (1 – 200; 99999) Range adapted (-999 – 200; 99999) Range adapted (0 – 5000; 99999) Range adapted (0 – 99; 99999) Code 0 deleted New code added "3 - third or more (not documented) collision"
Variable NROPPON2	Edit	New code added "3 - third or more (not documented) collision"

PLAUSIBILITIES

Plausibility ID245	New	Calculating/Checking BMI from WEIGHT & HEIGHT
Plausibility ID246	New	Checking reconstruction parameters for pedestrians
Plausibility ID247 – 249	New	Checking CASENR (length, format)

APPENDIX AND PREFACE:

Preface	update	Updated with current information
Appendix G	update	for Korea

V1.17 - Codebook_IGLAD_2022

VARIABLES:

Variable PCMAVAIL Variable VEHMAKE	New Edit	Added to record ACCIDENT Description updated and new codes added 142 - Baojun 143 - Beijing 226 - Changan 227 - Changhe 527 - FAW 528 - Foton 618 - Geely 726 - Haval 727 - Haika 728 - Howo 908 - JAC 1719 - Roewe 2205 - Wuling
Variable OPPON1 Variable NROPPON1 Variable SYSTYPE	Edit Edit Edit	New code added "0 - no collision (at all)" New code added "0 - no collision (at all)" New codes added 102 - intelligent speed assist 103 - dooring prevention 104 - wrong-way driving prevention 105 - emergency assist (in case of medical problem) 106 - surround view (top view, 360° view, bird view) 107 - traffic jam assist / pilot 108 - advanced distraction recognition system
Variable GVWEIGHT	Edit	Codes changed 100000 → 1 200000 → 2

PLAUSIBILITIES

Plausibility ID121-127	edit	21CN0201 - 21CN0220 excluded (additional PCM cases)
Plausibility ID64	edit	ACCTYPE > 370 excluded
Plausibility IDs 200, 201, 205, 209, 213, 220, 226, 227	edit	OPPON1 = 0 excluded
Plausibility IDs 59, 207, 211, 215, 222	edit	PARTTYPE = 14 excluded
Plausibility ID230	edit	21CN0201 - 21CN0220 excluded (additional PCM cases)
Plausibility ID234	edit	TRAILER codes limited
Plausibility ID240-241	New	New consistency checks
Plausibility ID242	New	Check if GPS position is in the corresponding country / investigation area
Plausibility ID243	New	WEIGHT limits
Plausibility ID244	New	ACCTYPEA vs. ACCTYPEB

IGLAD Codebook

Member Year 2021 | Phase V

Appendix F Codebook change log

Plausibility ID245 New Check PCMAVAIL

APPENDIX AND PREFACE:

Preface update

Updated with current information for Australia, China (CATARC), India, DE (MHH), DE update Appendix G

(VUFO),

Appendix H update ESV publication added

V1.16 - Codebook_IGLAD_2021

VARIABLES

Variable MONTH	New	Added to record ACCIDENT
Variable GVWEIGHT	New	Added to record PARTICIPANT
Variable ADLEVEL	Dolotod	

Variable ADLEVEL Deleted

Variable PRTOCLO Deleted Old variable (used between 2016 and 2018; not in

the database anymore)

Variable CASENR Update Variable description
Variable SYSTYPE Update Variable label
Variable SYSTYPE Deleted label 61 – xenon lights

RECODE FOR DP: DELETE dataset

Variable SYSUSE Update Variable label and description

Variable SYSUSE Deleted label 3 – misuse

77777 – not applicable

RECODE FOR DP: recode individually depending on

system type

Variable DEPLACT Update Variable label and description

Variable ACCDESCR Update Variable description

Variable PARTTYPE add label 18 - Powered standing scooter

19 - Powered self-balancing personal transporter

(without steering rod)

20 - Powered self-balancing personal transporter

with steering rod (Segway)

21 - Powered non-self-balancing board

22 - Other non-powered transportation device (skate-

board, skates, kick scooter etc.)

88888 - other

Variable GENDER add label 3 - diverse Variable VEHMAKE add label 226 - Cupra

Variable SCENARIOTYPE Deleted label 73

Variable BELT_USE Update Label 2 and 3 renamed

PLAUSIBILITIES

Plausibility ID230	New	Member year vs. Accident year
Plausibility ID231	New	No safety systems for pedestrians, bicycles
Plausibility ID232	New	No safety systems (except ABS) for E-Bicycles
Plausibility ID233	New	Variable POWER coded with 999 or 9999
Plausibility ID234	New	Existence of trailer for ped. or electr. micro veh.
Plausibility ID235	New	GVW vs. PARTYPE (car, SUV)
Plausibility ID236	New	GVW vs. PARTYPE (van, light truck)
Plausibility ID237	New	GVW vs. PARTYPE (bus)
Plausibility ID238	New	GVW vs. PARTYPE (trucks, tractors)
Plausibility ID239	New	GVW vs. PARTYPE (others)

APPENDIX AND PREFACE:

Preface	update	World map and (old)) case numbers removed
Appendix G	update		

V1.15 - Codebook_IGLAD_2020

VARIABLES:

Variable ADLEVEL Variable SCENARIOTYPE Variable TRAILER Variable COLLTYPE Variable CDC1DIRE Variable CDC2DIRE Variable CDC1AREA Variable CDC2AREA	New New Update Update Update Update Update Update Update Update	Added to record PARTICPANT Added to record PARTICPANT Added to record PARTICPANT Variable description Variable description Variable description Variable description Variable description Variable description
Variable AISREGIO7	Label added	4 - AIS 4
Variable VEHMAKE	Label added	5 - AIS 5 39 - Avon Cycles Limited 725 - Humber Limited 1846 - Scooters India Limited

PLAUSIBILITIES

Plausibility ID7	Deleted	Included in ID 65
Plausibility ID22	Update	Accident type 243/244 requires PARTTYPE 2, 14, 16 or 17 as ACCTYPEB
Plausibility ID127	Updated	Accident years 2018 & 2019 in Member year 2020
Plausibility ID224	New	Vehicle mass of a passenger car, SUV, Van or Light
		Truck must be between 500 and 3500 kg (Micro cars
		are excluded by explicit case number)
Plausibility ID225	New	Vehicle mass of PTW must be up to 500 kg
Plausibility ID226	New	CDC1DIRE and CDC1AREA should be also coded
•		for pedestrians, bicycles, PTW and P3W
Plausibility ID227	New	CDC coding can be empty if a trailer is attached and
•		only the trailer is damaged (starting with Member
		Year 2020)
Plausibility ID228	New	If PARTTYPE = 11/13 is coded, a trailer has to be
-		coded, too. (starting with Member Year 2020)
Plausibility ID229	New	EES > 2 is not possible with Delta-v = 0

APPENDIX AND PREFACE:

Preface	update	Updated with current information
Appendix G	update	for all countries except of Brazil, Spain
Appendix H	update	ESV publication added

V1.14 - Codebook_IGLAD_2019

VARIABLES:

Variable MEMYEAR	update	Update for 2019
Variable MAIS	edit	Version update to AIS05 update 2008
		and the second s

Variable AISREGIO1-9 (Note: Until member year 2018 the

AIS90 update AIS98 was used. There

was no recode of previous data.)

Variable PARTTYPE edit label train -> trackbound vehicle (train, tram et

al.)

Variable VEHMAKE add label 141 - BHARAT BENZ

723 - HERO HONDA

724 - HINDUSTAN MOTORS 1718 - ROYAL ENFIELD

Variable STATUS add label 9 - denied and replaced / not to be used

for analyses

Variable CHECK_RECO1 description
Variable CHECK_RECO2 description
Variable CHECK_RECO3 description

PLAUSIBILITIES

Plausibility 125 add For member year 2019 the year when

accident happened has to be between

2017 and 2018.

APPENDIX AND PREFACE:

Preface update Updated current information

Appendix H add IGLAD publications

V1.13 - Codebook_IGLAD_2018

VARIABLES:

Variable ACCDESC edit Variable LANESEPAR add

edit range Length from 2500 to 10000

The type of lane separation is coded here for the considered accident. In case of multiple matches it should be prioritised from top to bottom.

The Variable was introduced in Member year 2018. Previous to this member year "66666 - not collected" is valid.

Defined labels:

1 – no separation / junction

10 – physical separation, not further specified

11 – guard rail: steel

12 – guard rail: concrete

13 – guard rail: wire ropes

14 – Temporary separation (e.g. construction site)

15 – other (e.g. wood)

20 – Dimensional separation (Grass, central strip, traffic island)

30 – road marking, not further specified

31 – dashed line

32 - solid line

33 - solid/dashed line

34 – double solid line35 – keep-out area

66666 - not collected

77777 – not applicable (e.g. one-way)

88888 - other (e.g. alternating)

99999 – unknown

Variable ACCTYPEA description The participant (PARTNR) of Participant

A referring to the accident type (see AC-

CTYPE) is given.

Variable ACCTYPEB description The participant (PARTNR) of Participant

B referring to the accident type (see AC-

CTYPE) is given.

Variable ACCDESC description Note: Be aware of data privacy issues.

Do not include personalized data like

names, dates of birth, plates etc.

Variable COUNTRY add label BR – Brazil

GR - Greece

SK - Slovakia

Variable COLSPEED1	add label	77777 – not applicable (only for participants w/o collision)
Variable COLSPEED2	add label	77777 - not applicable (only for partici-
Variable STATUS	add label	pants w/o collision) 0 - not yet defined 1 - incomplete 2 - completely coded, not yet checked
Variable WHEATER1	description	 3 - completely coded, not plausible 4 - completely coded, plausible Several weather conditions can be coded in the variables WEATHER1 and WEATHER2. There is no prioritization between these variables
Variable WHEATER1	description	Several weather conditions can be coded in the variables WEATHER1 and WEATHER2. There is no prioritization between these variables
Variable PROTCLO	delete	
Variable CHECK_RECO1	add	Currently dummy variable
Variable CHECK_RECO2	add	Currently dummy variable
Variable CHECK_RECO3	add	Currently dummy variable
Variable MAINFACT	add label	82 - another vehicle which is gone
Variable FACTOR1	add label	82 - another vehicle which is gone
Variable FACTOR2	add label	82 - another vehicle which is gone
Variable FACTOR3 Variable CDC1VERT	add label add label	82 - another vehicle which is gone Lateral location
Variable CDCTVLTT	aud label	D - Distributed
		L - Left
		C - Center
		R - Right
		Y - L and C
		Z - R and C
Variable CDC2VERT	add label	Lateral location
		D - Distributed
		L - Left C - Center
		R - Right
		Y - L and C
		Z - R and C
Variable DECEL1	description	replace "bv" by DECEL1
Variable DECEL2	description	replace "bv" by DECEL2
Variable INJSEVER	add label	88888 – injured, but unknown severity
Variable MEMYEAR	add label	2018
<u>PLAUSIBILITIES</u>		
Plausibility 17	delete	redundant to Plausibility 11
Plausibility 26	edit	add exception for 17AT0049
Plausibility 39	edit	Adapt for INJSEVER=88888
Plausibility 45	edit	COLLTYPE = other in plausi 46
Plausibility 46	edit	extent MAINFACT for COLLTPE =
DI 11111 00	124	other
Plausibility 63	edit	add MAINFACT = 22
Plausibility 63	edit	add MAINFACT = 88888

Plausibility 89	edit	add valid label D, L, C, R, Y, Z for CDC1VERT
Plausibility 91	edit	add valid label D, L, C, R, Y, Z for CDC2VERT
Plausibility 125	add	For member year 2018 the year when accident happened has to be between 2016 and 2017.
Plausibility 129	edit	add additional countries
Plausibility 141	edit	add exception for 17DE0031 (Quad)
Plausibility 216	edit	Add valid value 0 for CDC1EXTT
Plausibility 218	edit	Add valid value 0 for CDC1EXTT

APPENDIX AND PREFACE:

Updated

V1.12 - 170913_IGLAD_2017

VARIABLES:

Variable CDC1DIRE Variable CDC2DIRE Variable CDC1AREA Variable CDC2AREA Variable CDC1LONG Variable CDC2LONG Variable CDC1VERT Variable CDC2VERT Variable CDC1TYPE Variable CDC2TYPE Variable CDC1EXTT Variable CDC1EXTT Variable CDC2EXTT	edit edit edit edit edit edit edit edit	add TDC (SAE J1301) definitions
		,
		,
		,
		,
Variable CDC1EXTT	edit	add TDC (SAE J1301) definitions
	edit	add TDC (SAE J1301) definitions
Variable CDC1PERC	edit	add TDC (SAE J1301) definitions
Variable CDC2PERC	edit	add TDC (SAE J1301) definitions
Variable STATUS	add	Status for the fulfillment of all current plausibility checks

- 0 not yet defined
- 1 incomplete
- 2 completely coded, not yet checked
- 3 completely coded, not plausible
- 4 completely coded, plausibile

PLAUSIBILITIES

Plausibility 59	edit	regarding TDC
Plausibility 60	edit	regarding TDC
Plausibility 61	edit	add exception MAINFACT = $12 - 29$ for
•		ACCTYPE = 103 or 104
Plausibility 61	edit	add exception CASENR = 16DE0024
·		(special case)
Plausibility 63	edit	add exception MAINFACT = 4, 5, 6, 9,
,		10
Plausibility 63	edit	exclude ACCTYPE = 399
Plausibility 63	edit	add exception ACCTYPE = 311 - 314
,		and MAINFACT = 12 - 19
Plausibility 63	edit	add exception MAINFACT = 4, 5, 6, 9,
•		10
Plausibility 69	edit	regarding TDC
Plausibility 70	edit	regarding TDC
Plausibility 71	edit	regarding TDC
Plausibility 72	edit	regarding TDC
Plausibility 73	edit	regarding TDC
Plausibility 74	edit	regarding TDC
Plausibility 75	edit	regarding TDC
Plausibility 76	edit	regarding TDC
Plausibility 79	edit	regarding TDC
Plausibility 80	edit	regarding TDC
Plausibility 81	edit	regarding TDC

Plausibility 82	edit	regarding TDC
Plausibility 83	edit	regarding TDC
Plausibility 84	edit	regarding TDC
Plausibility 85	edit	regarding TDC
Plausibility 86	edit	regarding TDC
Plausibility 87	edit	regarding TDC
Plausibility 88	edit	regarding TDC
Plausibility 89	edit	regarding TDC
Plausibility 90	edit	regarding TDC
Plausibility 91	edit	regarding TDC
Plausibility 92	edit	regarding TDC
Plausibility 93	edit	regarding TDC
Plausibility 94	edit	regarding TDC
Plausibility 95	edit	regarding TDC
Plausibility 96	edit	regarding TDC
Plausibility 198	add	regarding TDC
Plausibility 199	add	regarding TDC
Plausibility 200	add	regarding TDC
Plausibility 201	add	regarding TDC
Plausibility 202	add	regarding TDC
Plausibility 203	add	regarding TDC
Plausibility 204	add	regarding TDC
Plausibility 205	add	regarding TDC
Plausibility 206	add	regarding TDC
Plausibility 207	add	regarding TDC
Plausibility 208	add	regarding TDC
Plausibility 209	add	regarding TDC
Plausibility 210	add	regarding TDC
Plausibility 211	add	regarding TDC
Plausibility 212	add	regarding TDC
Plausibility 213	add	regarding TDC
Plausibility 214	add	regarding TDC
Plausibility 215	add	regarding TDC
Plausibility 216	add	regarding TDC
Plausibility 217	add	regarding TDC
Plausibility 218	add	regarding TDC
Plausibility 219	add	regarding TDC
Plausibility 220	add	regarding TDC
Plausibility 221	add	regarding TDC
Plausibility 222	add	regarding TDC
Plausibility 223	add	regarding TDC

APPENDIX AND PREFACE:

Preface	edit	added Participant list and contact per-
		sons
Preface	update	update for current case numbers etc.
Appendix C	add sentence	"If police reports hospital treatment of an
		occupant (INJSEVER is coded "injured")
		and diagnosis is "not injured" (MAIS = 0),
		the case should be included in IGLAD."
Appendix C	add sentence	"100 % sketches have to be provided
		and 80% have to be optimal"
Appendix G	add	Country specific data collection

V1.11 - 170425_IGLAD_2017

CODEBOOK APPEARANCE:

Cover

VARIABLES:

VARIABLES.		
Variable BELT Variable BELT	label descr. description	"2 – present w/o pret. & lim." "Be aware that variable codes 2 and 3 do not necessarily imply the absence of a limiter but rather the absence OR the lack of information."
Variable OCCTYPE	delete label	77777 - not applicable
Variable MAIS	description	"(AIS90 update AIS98)"
Variable AIRBR	description	"and considers only rear passen-
Variable / III (B) (doddiption	gers."
Variable PARTTYPE	description	"In general the PARTTYPE of the vehi- cle should be decided on the structure, not on the use."
Variable MODEL	description	
Variable WDAY	add label	99999 - unknown
PLAUSIBILITIES		
Plausibility 13	edit	COLLTYPE = 88888 due to speeding
Plausibility 28	edit	add SEATS >= 7 for PARTTYPE = 10,
r iddolollity 20	Can	11, 12, 13
Plausibility 29	edit	lower VEHMASS threshold to 250 kg (e.g. VEHMASS(Chatenet Barooder) = 350 kg)
Plausibility 45	edit	COLLTYPE = 88888
Plausibility 46	edit	COLLTYPE = 88888
Plausibility 61	edit	add exception MAINFACT = 17
Plausibility 63	edit	add exception MAINFACT = 15
Plausibility 63	edit	add exception MAINFACT 6 for AC-
1 lausibility 05	Cuit	CTYPE = 342, 343
Plausibility 124	add	For member year 2017 the year when
1 lausibility 124	auu	accident happened has to be between
		2015 and 2016.
Plausibility 132	edit	add PARTTYPE <> 17 (for electric bicy-
1 lausibility 192	Cuit	cle or tricycle)
Plausibility 196	add	Variable INISPEED1 must be given. If
Flausibility 190	auu	there is a lack if information code 99999
		- unknown
Plausibility 196	add	Variable INISPEED2 must be given
		when there was a second collision (OP-PON2 <> 77777)
APPENDIX:		
A non a native C		Wan 2047 data from the tree or
Appendix C	update	"For 2017 data from the two previous
		years, 2015 – 2016, can be included."

update

Preface added a preface with an executive summary

added Link to IGLAD Homepage

added Participant list and contact persons

General added uniform Layout

added numeration added page numbers updated header

V1.10 - 160406_IGLAD_2016

VARIABLES:

Variable SYSTYPE Variable SYSTYPE Variable SYSTYPE Variable SYSUSE Variable DEPLACT	delete label delete label description description description	1 - 41 (passive safety systems) 81 - 100 (passive safety systems)
Variable BELT Variable BELT_USE Variable AIRBF Variable AIRBF_DEPL Variable AIRBTC Variable AIRBTC_DEPL Variable SIDEB Variable SIDEB_DEPL Variable KNEEB Variable KNEEB_DEPL Variable AIRBSR Variable AIRBSR Variable AIRBR Variable AIRBR Variable AIRBR Variable AIRBFC Variable AIRBFC Variable AIRBFC Variable AIRBFC Variable AIRBFC Variable AIRBFC Variable HEADREST Variable HEADREST Variable HEADREST Variable BOLCHILD Variable PROTCLO PLAUSIBILITIES	add	Seat belt use Airbag front Airbag front deployment Airbag tubular/curtain Airbag tubular/curtain deployment Sidebag Sidebag deployment Kneebag Kneebag deployment Seat ramp airbag Seat ramp airbag Seat ramp airbag deployment Rear airbag Rear airbag deployment Front center airbag Front center airbag deployment Headrest protection system Headrest protection system deployment Child seat Bolster table for children Helmet Protective clothes
Plausibility 140	add	Pedestrians, bicylces and PTW don`t have a belt (BELT). Code "77777 - not applicable" instead or change PART-
Plausibility 141	add	TYPE. Belt variable (BELT) code "77777 - not applicable" is only valid for pedestrians, bicylces and PTW.
Plausibility 142	add	Belt use variable (BELT_USE) can't be known if belt presence (BELT) is unknown.
Plausibility 143	add	Belt system activation status (BELT_USE) can only be set when pre-
Plausibility 144	add	tensioner/limiter is present (BELT). Belt can only be used/not used (BELT_USE) when present (BELT).
Plausibility 145	add	Belt use variable (BELT_USE) code "77777 - not applicable" is only valid if

		Belt (BELT) is not present or not appli-
Plausibility 146	add	cable. Belt was used/misued (BELT_USE)
Plausibility 147	add	while belt presence (BELT) is unknown. Pedestrians, bicylces and PTW don't have an Airbag front (AIRBF). Code "77777 - not applicable" instead or
Plausibility 148	add	change PARTTYPE. Airbag front variable (AIRBF) code "77777 - not applicable" is not valid for driver and front passenger.
Plausibility 149	add	Only driver and front passenger Airbag fronts (AIRBF).
Plausibility 150	add	Airbag front can only deploy/not deploy (AIRBF_DEPL) when present (AIRBF).
Plausibility 151	add	Airbag front deployment variable (AIRBF_DEPL) code "77777 - not applicable" is only valid if Airbag front (AIRBF) is not present or not applicable.
Plausibility 152	add	Airbag front deployed/was deactivated (AIRBF_DEPL) while presence (AIRBF) is unknown.
Plausibility 153	add	Airbag front can only be deactivated (AIRBF_DEPL) for front-seat passenger.
Plausibility 154	add	Pedestrians, bicylces and PTW don't have an Airbag tubular/curtain (AIR-BTC). Code "77777 - not applicable" instead or change PARTTYPE.
Plausibility 155	add	Airbag tubular/curtain variable (AIR-BTC) code "77777 - not applicable" is not valid in this case.
Plausibility 156	add	Airbag tubular/curtain can only deploy/not deploy (AIRBTC_DEPL) when present (AIRBTC).
Plausibility 157	add	Airbag tubular/curtain deployment variable (AIRBTC_DEPL) code "77777 - not applicable" is only valid if Airbag tubular/curtain (AIRBTC) is not present or not applicable.
Plausibility 158	add	Airbag tubular/curtain deployed (AIR-BTC_DEPL) while presence (AIRBTC) is unknown.
Plausibility 159	add	Pedestrians, bicylces and PTW don't have a Sidebag (SIDEB). Code "77777 - not applicable" instead or change PARTTYPE.
Plausibility 160	add	Sidebag variable (SIDEB) code "77777 - not applicable" is not valid for driver and front passenger.
Plausibility 161	add	Sidebag can only deploy/not deploy (SIDEB_DEPL) when present (SIDEB).

Plausibility 162	add	Sidebag deployment variable (SIDEB_DEPL) code "77777 - not applicable" is only valid if Sidebag (SIDEB) is not present or not applica-
Plausibility 163	add	ble. Sidebag deployed (SIDEB_DEPL) while presence (SIDEB) is unknown.
Plausibility 164	add	Pedestrians, bicylces and PTW don't have a Kneebag (KNEEB). Code "77777 - not applicable" instead or change PARTTYPE.
Plausibility 165	add	Kneebag variable (KNEEB) code "77777 - not applicable" is not valid for driver and front passenger.
Plausibility 166	add	Only driver and front passenger Knee- bags (KNEEB).
Plausibility 167	add	Kneebag can only deploy/not deploy (KNEEB_DEPL) when present (KNEEB).
Plausibility 168	add	Kneebag deployment variable (KNEEB_DEPL) code "77777 - not applicable" is only valid if Kneebag (KNEEB) is not present or not applicable.
Plausibility 169	add	Kneebag deployed (KNEEB_DEPL) while presence (KNEEB) is unknown.
Plausibility 170	add	Pedestrians, bicylces and PTW don't have a Seat ramp airbag (AIRBSR). Code "77777 - not applicable" instead or change PARTTYPE.
Plausibility 171	add	Seat ramp airbag variable (AIRBSR) code "77777 - not applicable" is not valid for driver and front passenger.
Plausibility 172	add	Only driver and front passenger Seat ramp airbags (AIRBSR).
Plausibility 173	add	Seat ramp airbag can only deploy/not deploy (AIRBSR_DEPL) when present (AIRBSR).
Plausibility 174	add	Seat ramp airbag deployment variable (AIRBSR_DEPL) code "77777 - not applicable" is only valid if Seat ramp airbag (AIRBSR) is not present or not applicable.
Plausibility 175	add	Seat ramp airbag deployed (AIRBSR_DEPL) while presence (AIRBSR) is unknown.
Plausibility 176	add	Pedestrians, bicylces and PTW don't have a Rear airbag (AIRBR). Code "77777 - not applicable" instead or change PARTTYPE.
Plausibility 177	add	Rear airbag variable (AIRBR) code "77777 - not applicable" is not valid for rear passengers.

Plausibility 178	add	Rear airbag can only deploy/not deploy
Plausibility 179	add	(AIRBR_DEPL) when present (AIRBR). Rear airbag deployment variable
Flausibility 179	auu	(AIRBR_DEPL) code "77777 - not ap-
		plicable" is only valid if Rear airbag
		(AIRBR) is not present or not applica-
		ble.
Plausibility 180	add	Rear airbag deployed (AIRBR_DEPL)
		while presence (AIRBR) is unknown.
Plausibility 181	add	Pedestrians, bicylces and PTW don't
		have a Front center airbag (AIRBFC).
		Code "77777 - not applicable" instead or change PARTTYPE.
Plausibility 182	add	Front center airbag variable (AIRBFC)
ridusionity 102	ada	code "77777 - not applicable" is not
		valid for driver and front passenger.
Plausibility 183	add	Only driver and front passenger Front
		center airbags (AIRBFC).
Plausibility 184	add	Front center airbag can only deploy/not
		deploy (AIRBFC_DEPL) when present
Plausibility 185	add	(AIRBFC). Front center airbag deployment variable
riausibility 105	auu	(AIRBFC_DEPL) code "77777 - not ap-
		plicable" is only valid if Front center air-
		bag (AIRBFC) is not present or not ap-
		plicable.
Plausibility 186	add	Front center airbag deployed (AIR-
		BFC_DEPL) while presence (AIRBFC)
Plausibility 187	add	is unknown. Pedestrians, bicylces and PTW don`t
riausibility 101	auu	have a Headrest protection system
		(HEADREST). Code "77777 - not appli-
		cable" instead or change PARTTYPE.
Plausibility 188	add	Headrest protection system variable
		(HEADREST) code "77777 - not appli-
Dia 9-996 - 400	- 44	cable" is not valid in this case.
Plausibility 189	add	Headrest protection system can only deploy/not deploy (HEADREST_DEPL)
		when present (HEADREST).
Plausibility 190	add	Headrest protection system deployment
,, ,		variable (HEADREST_DEPL) code
		"77777 - not applicable" is only valid if
		Headrest protection system (HEAD-
DI 11111 404		REST) is not present or not applicable.
Plausibility 191	add	Headrest protection system deployed
		(HEADREST_DEPL) while presence (HEADREST) is unknown.
Plausibility 192	add	Pedestrians, bicylces and PTW don't
,		have a Child seat (CHILDSEAT). Code
		"77777 - not applicable" instead or
		change PARTTYPE.
Plausibility 193	add	Child seat variable (CHILDSEAT) code
		"77777 - not applicable" is not valid in this case.
		นแจ บิดจิธิ.

Variable OPPON1

Variable MODEL Variable MODEL

	, pponant oracion on angoing
add	Pedestrians, bicylces and PTW don't have a Bolster table for children (BOL-CHILD). Code "77777 - not applicable" instead or change PARTTYPE.
add	Bolster table for children variable (BOL-CHILD) code "77777 - not applicable" is not valid in this case.
label	721: "u-turn"
	722: "u-turn"
	723: "u-turn"
	724: "u-turn"
	725: "u-turn"
label	726: "u-turn"
label	729: "u-turn"
description	Type 6: "longitudinal"
description	add valid labels
add label	00 - impact is not horizontal
delete label	88 - other
	add valid labels
-	add valid labels
	add valid labels
add label	W - Below undercarriage level (wheels
description	and tyres only) add valid labels
-	A - Overhanging structures (inverted
add label	step)
description	add valid labels
add label	00 - impact is not horizontal
	88 - other
•	add valid labels
	add valid labels
•	add valid labels
add label	W - Below undercarriage level (wheels
description	and tyres only)
-	add valid labels
add label	A - Overhanging structures (inverted step)
description	88888 - Collision of another type
description	For pedestrians or bicycles '77777 - not
	applicable' must be coded.
description	For pedestrians or bicycles '77777 - not applicable' must be coded.
delete	
add	GPS latitude where accident happened
	(WGS 84).
add	GPS longitude where accident happened (WGS 84).
description	pened (WGS 64). trailer
	label description add label description description add label description description add label description description description add label description add label description add label description add label description description description description description description description description

description

add label

add label

trailer

77777 - not applicable 99999 - unknown

V : 11 DOADOUDE	1	
Variable ROADSURF	description	for the considered accident. For rails 88888 is coded.
Variable ROADSURF	description	The Variable was introduced in Member year 2014. Previous to this member year66666 - not collected" is valid."
Variable ROADSURF Variable SKETCH	add label delete	66666 - not collected
Variable TIME	add label	9999 - unknown
Variable VLIM	description	The Variable was introduced in Member year 2015. Previous to this member year66666 - not collected" is valid."
Variable VLIM	add label	66666 - not collected
PLAUSIBILITIES:		
Plausibility 2	delete	redundant to Plausibility 28
Plausibility 2	add	I I (P) 1111 50
Plausibility 3	delete	redundant to Plausibility 52
Plausibility 3	add	
Plausibility 4	add	data
Plausibility 19	edit	delete ACCTYPE 225, 245, 361, 362, 363, 363, 364, 369
Plausibility 27	delete	redundant to Plausibility 28
Plausibility 27	add	Pedestrian is a single person (OCCNR has to be 1)
Plausibility 120	add	For phase I data the year when accident happened has to be between 2007 and 2012.
Plausibility 121	add	For member year 2014 the year when accident happened has to be between 2012 and 2013.
Plausibility 122	add	For member year 2015 the year when accident happened has to be between 2013 and 2014.
Plausibility 123	add	For member year 2016 the year when accident happened has to be between 2014 and 2015. (Exception SP: 2013 - 2015)
Plausibility 131	add	EES value for pedestrians or bicycles has to be coded as 77777 - not applicable.
Plausibility 132	add	EES value 77777 - not applicable is just valid for pedestrians or bicycles.
Plausibility 133	add	Deceleration and deceleration distance values for pedestrians have to be coded as 77777 - not applicable.
Plausibility 134	add	Deceleration and deceleration distance values 77777 - not applicable are just valid for pedestrians.
Plausibility 135	add	PARTNR has to start with 1 and needs to be consecutive. There needs to be at least one participant.

IGI			\sim	_	-1	_ 1		_	_ 1	٠.
11 -1				О.	~	0	n	О.	\mathbf{a}	v
10	-	_	v	•	u	G	v	•	u	n

Member Year 2021 Phase V		Appendix F Codebook change log
Plausibility 136	add	OCCNR has to start with 1 and needs to be consecutive. There needs to be at least one occupant.
Plausibility 138	add	The Variable ROADSURF was introduced in Member year 2014. "66666 - not collected" is only valid for previous member years.
Plausibility 139	add	The Variable VLIM was introduced in Member year 2015. "66666 - not collected" is only valid for previous member years.
APPENDIX:		
Appendix E	add	Appendix E - Guidelines for IGLAD accident sketches
Appendix F	add	Appendix F - Change log

V1.09 - 150603_IGLAD_2015

VARIABLES:

Variable VLIM variable for speed limit add Variable ROADSURF to ACCIDENT table move Variable INJSEVER rename Police injury severity

Variable INJSEVER description police coded

based on injury severity coded by the Variable ACCSEV description

police

Variable MEMYEAR description The member year is the year in which

the data was provided to IGLAD. It corresponds to the codebook of that member year. The variable is filled in by a default value and has not to be coded manually. This variable is also used in the plausibilities to check weather the plausibilty is provided for the member

year or not.

V1.08 - 150518_IGLAD_2015

VARIABLES:

Variable ACCTYPE	description	add for right-hand traffic
Variable ACCTYPE	description	add for left-hand traffic

PLAUSIBILITIES:

Plausibility 130	add	valid ACCTYPE input
Plausibility 8	edit	·
Plausibility 99	edit	
Plausibility 61	edit	\$33 = 30 \$33 = 44 (\$33 >= 61 &
•		\$33 <= 76)

APPENDIX:

Appendix D add Appendix D ACCTYPE for left-hand traffic

V1.07 - 150331_IGLAD_2014

VARIABLES:

Variable PARTTYPE	add label	17 - electric bicycle or tricycle
Variable CDC1DIRE	add label	0
Variable CDC2DIRE	add label	0
Variable AGE	edit range	1 -> 0

PLAUSIBILITIES:

PLAUSIBILITIES.		
Plausibility 2	edit	
Plausibility 21	edit	
Plausibility 22	edit	
Plausibility 26	edit	
Plausibility 28	edit	
Plausibility 59	edit	
Plausibility 26	edit	(\$20396 > 1 & \$20396 <> 99999) & (
		(\$303 >= 51 & \$303 <= 60) (\$304 >=
		51 & \$304 <= 60) (\$305 >= 51 &
		\$305 <= 60))
Plausibility 16	edit	(\$85 <> 103 & \$85 <> 104 & \$85 <>
		113 & \$85 <> 114 & \$85 <> 133 & \$85
		<> 134 & \$85 <> 142)
Plausibility 19	edit	\$85 = 225 \$85 = 245 \$85 = 369
,		\$85 = 716 \$85 = 759
Plausibility 63	edit	\$33 = 7 \$33 = 30 \$33 = 44
Plausibility 63	edit	\$33 = 8
Plausibility 69	edit	\$21000 = 00 \$21000 = 88
Plausibility 70	edit	\$21000 = 00 \$21000 = 88
Plausibility 71	edit	\$21000 = 00 \$21000 = 88
Plausibility 72	edit	\$21000 = 00 \$21000 = 88
Plausibility 73	edit	\$21010 = 00 \$21010 = 88
Plausibility 74	edit	\$21010 = 00 \$21010 = 88
Plausibility 75	edit	\$21010 = 00 \$21010 = 88
Plausibility 76	edit	\$21010 = 00 \$21010 = 88
Plausibility 100	delete	("not all AIS - body regions known but
•		MAIS known - implausible")

V1.06 - 150305_IGLAD

VARIABLES:

Variable CDC1DIRE	add label	77/7 - not applicable
Variable CDC1AREA	add label	77/7 - not applicable
Variable CDC1DIRE	add label	88 - other
Variable CDC2DIRE	add label	88 - other

PLAUSIBILITIES:

Plausibility 19	edit	0 -> 77777
Plausibility 47	edit	= -> <>
Plausibility 66	edit	\$131 - >
Plausibility 105	edit	\$435 -> \$437

V1.05 - 150213_IGLAD

VARIABLES:

add label CN

Variable COUNTRY

PLAUSIBILITIES:

Plausibility 59 add Plausibility 60 add Plausibility 69 add Plausibility 70 add Plausibility 71 add Plausibility 72 add Plausibility 73 add Plausibility 74 add Plausibility 75 add Plausibility 76 add Plausibility 79 add Plausibility 80 add Plausibility 81 add Plausibility 82 add Plausibility 83 add add Plausibility 84 Plausibility 85 add Plausibility 86 add Plausibility 87 add Plausibility 88 add Plausibility 89 add Plausibility 90 add Plausibility 91 add Plausibility 93 add Plausibility 94 add Plausibility 95 add Plausibility 96 add V1.04 - 150212_IGLAD

VARIABLES:

Variable FACTOR1	description
Variable FACTOR2	description
Variable FACTOR3	description
Variable CDC1DIRE	add
Variable CDC1AREA	add
Variable CDC1LONG	add
Variable CDC1VERT	add
Variable CDC1TYPE	add
Variable CDC1EXTT	add
Variable CDC1PERC	add
Variable CDC2DIRE	add
Variable CDC2AREA	add
Variable CDC2LONG	add
Variable CDC2VERT	add
Variable CDC2TYPE	add
Variable CDC2EXTT	add
Variable CDC2PERC	add
Variable CDC1	delete
Variable CDC2	delete
Variable VEHMAKE	update

Appendix G Country specific data collection

Data provider name	Name of the data set.	CASR
Data owner/consortium name	Name of the data owner, usually the one who sponsors the data investigation. Can also be a consortium of several organizations. If data owner is a	CASR
	consortium, please provide it's members.	
Original data selection criteria		
Change since previous dataset (yes/no)	Whether the original data collection selection changes since previous	
	provided dataset for IGLAD.	Yes
Time	Time of data investigation: Shifts (please provide hours), daytime only, weekday, weekend.	Live investigation 7:00 - 21:00 Monday to Saturday, 9:00-21:00 Sunday, Follow-up investigation of very serious/fatal cases that may have occurred at any time or day
Location / area	Spots and size of area where accidents are recorded.	Within 100 km of Adelaide, South Australia
Sample size absolute [number per year]:	Approximate percentage of accidents recorded in the investigation area in relation to the police recorded accidents in that area.	absolute number: approx. 55 per year, within investigation area: approx. 2.5% of all injury crashes and 8% of fatal crashes, within full national
within investigation area [%]: within full national sample [%]:	Same related to all police recorded accidents in the country.	sample: 0.41% of fatal crashes
Investigation method	How do you investigate the site of the accident? On-the-spot means that the investigation team approaches the site along with police and emergency rescue teams very close to the time of the accident.	50 on the spot, average of 5 follow up of very serious per year
Sources of accident notification	What is the origin of the notification of the accident?	Alert via ambulace service for live investigations, media and police for follow-up of very serious
Accident severity	What is the level of accident severity that must be reached to be selected for investigation? Accident severity can be expressed in different ways: injury severity, damage costs, tow away,	An occupant or pedestrian involved in the case must be transported to hospital via ambulance
Participant selection	Do you collect only accidents with participants of a specific type?	Must involve at least one vehicle with a motor. I.e. does not include single cyclist crashes.
Other filters / selection criteria / limitations	Is there any additional constraint or procedure that is applied when selecting the accident? Are there any practical / methodological limitations?	alternated between two weeks of only rural cases and one week of any cases: aim to get similar numbers of metro and rural cases
Difference to selection criteria of national statistics / potential bias	Are there any differences in the selection criteria compared to police recorded accidents (national statistics), especially differences that can result in any bias.	Potential points of bias include: non 24/7 on-call coverage, rural crashes deliberately oversampled, limitation to within 100 km of Adelaide, limitation to ambulance transport only, limitation of motor vehicle crashes only, greater proportion of fatal cases as they were followed up outside or normal investigation hours
How is a crash defined according to the national statistics.	What is the criteria for the police to include the crash into official statistics? E.g. public road, at least one person injured, include at least one vehicle involved.	someone was injured or killed or the property damage exceeds \$3000; or information with other drivers or their representatives and anyone else involved in the crash were not exchanged; or a vehicle involved in the crash was either towed or carried away
Detailed description of the data		
Collision speed/Delta V etc. origin	How is the collision speed/Delta V etc. retrieved (EDR/calculation by software/ which software.)	Mixture of EDR, calculation with software (HVE), or use of equations e.g. critical speed for loss of control. If there is insufficient evidence to determine a reliable speed we do not reconstruct the crash.
AIS version	AIS 90, AIS 90 updated 98, AIS 2005 , AIS 2005 updated 2008?	2015
Fatally injured due to the crash	Is your data coded according to the definition "died within 30 days of the crash" Yes/No	Yes

	1-	I
Country	Dataset country	Brazil
Data provider name	Name of the data set.	SAE Brazil
Data owner/consortium name	Name of the data owner, usually the one who sponsors the data	
	investigation.	
	Can also be a consortium of several organizations.If data owner is a	
	consortium, please provide it's members.	
Original data selection criteria		
Change since previous dataset (yes/no)	Whether the original data collection selection changes since	
	previous provided dataset for IGLAD.	
Time	Time of data investigation:	
	Shifts (please provide hours), daytime only, weekday, weekend.	
1 ti /	Contained sine of annual side and annual side of	
Location / area	Spots and size of area where accidents are recorded.	
Sample size	Approximate percentage of accidents recorded in the investigation	
absolute [number per year]:	area in relation to the police recorded accidents in that area.	
within investigation area [%]:	Same related to all police recorded accidents in that area.	
within full national sample [%]:	same related to an pointe recorded decidents in the country.	
Investigation method	How do you investigate the site of the accident?	
investigation method	On-the-spot means that the investigation team approaches the site	
	along with police and emergency rescue teams very close to the time	
	of the accident.	
Sources of accident notification	What is the origin of the notification of the accident?	
	What is the origin of the notification of the accident.	
Accident severity	What is the level of accident severity that must be reached to be	
,	selected for investigation?	
	Accident severity can be expressed in different ways: injury severity,	
	damage costs, tow away,	
	,,,,,,,,,,,,,,,,,,,,,,,,,,,,,,,,,,,,,,,	
Participant selection	Do you collect only accidenst with participants of a specific type?	
	, , , , , , , , , , , , , , , , , , ,	
Other filters /	Is there any additional constraint or procedure that is applied when	
selection criteria /	selecting the accident? Are there any practical / methodological	
limitations	limitations?	
Difference to selection	Are there any differences in the selection criteria compared to police	
criteria of national statistics /	recorded accidents (national statistics), especially differences that	
potential bias	can result in any bias.	
How is a crash defined according to the	What is the criteria for the police to include the crash into official	
national statistics.	statistics? E.g. public road, at least one person injured, include at	
	least one vehicle involved.	
Detailed description of the data		
	How is the collision speed/Delta V -tt-i	
Collision speed/Delta V etc. origin	How is the collision speed/Delta V etc. retrieved (EDR/calculation by software/ which software.)	
	SOJEWUIE/ WIIICH SOJEWUIE.J	
AIS version	AIS 90, AIS 90 updated 98, AIS 2005 , AIS 2005 updated 2008?	
Fatally injured due to the crash	Is your data coded according to the definition "died within 30 days	
ratany mjureu uue to the trash	1	
	of the crash" Yes/No	

Country	Dataset country	Austria
Data provider name	Name of the data set.	TU Graz, Vehicle Safety Institute
Data provider frame	Nume of the data set.	To Graz, verificie Sarety institute
Data owner/consortium name	Name of the data owner, usually the one who sponsors the data investigation. Can also be a consortium of several organizations.If data owner is a consortium, please provide it's members.	TU Graz, Vehicle Safety Institute
Original data selection criteria		
Change since previous dataset	Whether the original data collection selection changes	
(yes/no)	since previous provided dataset for IGLAD.	No
Time	Time of data investigation: Shifts (please provide hours), daytime only, weekday, weekend.	retrospective based on court cases, no time restrictions
Location / area	Spots and size of area where accidents are recorded.	urban, rural, highway
Sample size absolute [number per year]: within investigation area [%]: within full national sample [%]:	Approximate percentage of accidents recorded in the investigation area in relation to the police recorded accidents in that area. Same related to all police recorded accidents in the country.	to be defined after the selection of data to be inserted in the IGLAD data base
Investigation method	How do you investigate the site of the accident? On-the-spot means that the investigation team approaches the site along with police and emergency rescue teams very close to the time of the accident.	retrospective, primary data collected by police
Sources of accident notification	What is the origin of the notification of the accident?	Court
Accident severity	What is the level of accident severity that must be reached to be selected for investigation? Accident severity can be expressed in different ways: injury severity, damage costs, tow away,	all injuries (minor, severe, fatal)
Participant selection	Do you collect only accidenst with participants of a specific type?	less focus on single vehicle accidents
Other filters / selection criteria / limitations	Is there any additional constraint or procedure that is applied when selecting the accident? Are there any practical / methodological limitations?	less focus on single vehicle accidents
Difference to selection criteria of national statistics / potential bias	Are there any differences in the selection criteria compared to police recorded accidents (national statistics), especially differences that can result in any bias.	less focus on single vehicle accidents
How is a crash defined according to the national statistics.	What is the criteria for the police to include the crash into official statistics? E.g. public road, at least one person injured, include at least one vehicle involved.	at least one person injured
Detailed description of the data		
Collision speed/Delta V etc. origin	How is the collision speed/Delta V etc. retrieved (EDR/calculation by software/ which software.)	PC Crash
AIS version	AIS 90, AIS 90 updated 98, AIS 2005 , AIS 2005 updated 2008?	AIS 2005
Fatally injured due to the crash	Is your data coded according to the definition "died within 30 days of the crash" Yes/No	yes

Country	Dataset country	China
Data provider name	Name of the data set.	CATARC
Data owner/consortium name	Name of the data owner, usually the one who sponsors	CATARC
	the data investigation.	
	Can also be a consortium of several organizations. If	CATARC
	data owner is a consortium, please provide it's	CHITAG
	members.	
Original data selection criteria	members.	
Change since previous dataset	Whether the original data collection selection changes	
(yes/no)	since previous provided dataset for IGLAD.	No
Time	Time of data investigation:	
	Shifts (please provide hours), daytime only, weekday,	8 hours shifts, both weekday and weekend
	weekend.	o nours simile, seems y and meenend
Location / area	Spots and size of area where accidents are recorded.	Qianxi'nan,Guizhou Province, China
Sample size	Approximate percentage of accidents recorded in the	Sample size
absolute [number per year]:	investigation area in relation to the police recorded	absolute [number per year]:100
within investigation area [%]:	accidents in that area.	within investigation area [%]:unknown
within full national sample [%]:	Same related to all police recorded accidents in the	within full national sample [%]:unknown
	country.	Within Tall Hadional Sample [70]. allikilowii
Investigation method	How do you investigate the site of the accident?	On-the-spot and retrospective.
mvestigation method	On-the-spot means that the investigation team	on the spot and retrospective.
	approaches the site along with police and emergency	
Sources of accident notification	rescue teams very close to the time of the accident.	Traffic police informer the investigators
	What is the level of resident squarity that revet he	Traffic police informes the investigators
Accident severity	What is the level of accident severity that must be reached to be selected for investigation?	We share to investigate the assident with human
	, ,	We chose to investigate the accident with human
	Accident severity can be expressed in different ways:	body injury reaching the level AIS1.
Participant colection	injury severity, damage costs, tow away,	All accidents
Participant selection	Do you collect only accidenst with participants of a specific type?	All accidents
Other filters /	Is there any additional constraint or procedure that is	The accident of moving on the spot cannot be
selection criteria /	applied when	investigated,the accident with driver escaping
limitations	selecting the accident? Are there any practical /	
	methodological limitations?	cannot be investigated
Difference to selection	Are there any differences in the selection criteria	
criteria of national statistics /	compared to police recorded accidents (national	
potential bias	statistics), especially differences that can result in any	The accident we choose must have human injury
	bias.	
How is a graph defined assembly - t-	What is the criteria for the nalise to include the	It must be caused by the vehicle. Vehicles include
How is a crash defined according to		motor vehicles and non-motor vehicles;It
the national statistics.	into official statistics? E.g. public road, at least one	happened on the road. Roads refer to roads,
	person injured, include at least one vehicle involved.	urban roads, and places where social vehicles are
		allowed to pass, although within the jurisdiction
		of the unit; There must be damages. The
		consequences of damage only refer to direct
Detailed description of the data		
Collision speed/Delta V etc. origin	How is the collision speed/Delta V etc. retrieved	According to EDR, video, traces, transcripts
	(EDR/calculation by software/ which software.)	5 · · · · · · · · · · · · · · · · · · ·
AIS version	AIS 90, AIS 90 updated 98, AIS 2005 , AIS 2005 updated	AIS2005
	2008?	
Fatally injured due to the crash	Is your data coded according to the definition "died	Yes
	within 30 days of the crash" Yes/No	

Country	Dataset country	China
Data provider name	Name of the data set.	DPAC NAIS
Data owner/consortium name	Name of the data owner, usually the one who sponsors	SAMR Defective Product Administrative Center
	the data investigation.	(DPAC) NAIS
	Can also be a consortium of several organizations. If	
	data owner is a consortium, please provide it's	
	members.	
Original data selection criteria		
Change since previous dataset	Whether the original data collection selection changes	
(yes/no)	since previous provided dataset for IGLAD.	No
Time	Time of data investigation:	24 hour per day, from Monday to Sunday
	Shifts (please provide hours), daytime only, weekday,	
Location / area	weekend.	Shanghai / Cuangdong / Hainan / Sishuan /
Location / area	Spots and size of area where accidents are recorded.	Shanghai/ Guangdong/ Hainan/ Sichuan/ Shandong/ Heilongjiang, China
Sample size	Approximate percentage of accidents recorded in the	Absolute:100
absolute [number per year]:	investigation area in relation to the police recorded	within investigation area [%]:5%
within investigation area [%]:	accidents in that area.	within full national sample [%]:0.05%
within full national sample [%]:	Same related to all police recorded accidents in the country.	
Investigation method	How do you investigate the site of the accident?	On-the-spot (partly, about 30%)
	On-the-spot means that the investigation team	
	approaches the site along with police and emergency	
	rescue teams very close to the time of the accident.	
Sources of accident notification	What is the origin of the notification of the accident?	From Police office
Accident severity	What is the level of accident severity that must be	with personal injury (AIS 2+)/ fatality;
	reached to be selected for investigation?	OR
	Accident severity can be expressed in different ways:	with airbag deployment;
	injury severity, damage costs, tow away,	
Participant selection	Do you collect only accidenst with participants of a	yes, only the accident involving at least one
Oth ou filtour /	specific type?	passenger car will be investigated;
Other filters / selection criteria /	Is there any additional constraint or procedure that is applied when	If the key information of the whole accident is
limitations	selecting the accident? Are there any practical /	missing, like one of the cars were not available for detailed vehicle investigation, we will drop the
iiiiitations	methodological limitations?	case;
Difference to selection	Are there any differences in the selection criteria	There are quite a lot of accidents didn't counted in
criteria of national statistics /	compared to police recorded accidents (national	the national statistics, due to some political
potential bias	statistics), especially differences that can result in any	reason, therefore there must be bias, however
•	bias.	can't estimate the exact figure;
How is a crash defined according to		The national statistics involving two parts: 1.
the national statistics.	into official statistics? E.g. public road, at least one	General Processing Cases(mostly involving severe
	person injured, include at least one vehicle involved.	injury or fatality); 2. Fast Processing Cases (mostly
		involving slight injury or no injury)
Detailed description of the data		
Collision speed/Delta V etc. origin	How is the collision speed/Delta V etc. retrieved	by PC-CRASH, basing on the estimation by
	(EDR/calculation by software/ which software.)	equation, by video records,or EDR when available;
AIS version	AIS 90, AIS 90 updated 98, AIS 2005 , AIS 2005 updated	AIS2005
	2008?	
Fatally injured due to the crash	Is your data coded according to the definition "died	NO; died within 7 days, same as the standard of
	within 30 days of the crash" Yes/No	national records in China

Country	Dataset country	China
Data provider name	Name of the data set.	DPAC NAIS
Data protiudi name	Traine of the data set.	
Data owner/consortium name	Name of the data owner, usually the one who sponsors the data investigation. Can also be a consortium of several organizations.If data owner is a consortium, please provide it's members.	SAMR Defective Product Administrative Center (DPAC) NAIS
Original data selection criteria		
Change since previous dataset	Whether the original data collection selection changes	
(yes/no)	since previous provided dataset for IGLAD.	No
Time	Time of data investigation: Shifts (please provide hours), daytime only, weekday, weekend.	24/7
Location / area	Spots and size of area where accidents are recorded.	Shanghai/ Guangdong/ Hainan/ Sichuan/ Shandong/ Dongbei, China
Sample size	Approximate percentage of accidents recorded in the	Absolute:100
absolute [number per year]:	investigation area in relation to the police recorded	within investigation area [%]:5%
within investigation area [%]: within full national sample [%]:	accidents in that area. Same related to all police recorded accidents in the country.	within full national sample [%]:0.05%
Investigation method	How do you investigate the site of the accident?	On-the-spot (mostly)
	On-the-spot means that the investigation team approaches the site along with police and emergency	
	rescue teams very close to the time of the accident.	
Sources of accident notification	What is the origin of the notification of the accident?	From Police office
Accident severity	What is the level of accident severity that must be reached to be selected for investigation?	with personal injury (AIS 2+)/ fatality; OR
	Accident severity can be expressed in different ways:	with airbag deployment;
	injury severity, damage costs, tow away,	
Participant selection	Do you collect only accidenst with participants of a specific type?	yes, only the accident involving at least one passenger car will be investigated;
Other filters /	Is there any additional constraint or procedure that is	If the key information of the whole accident is missing, like one of the
selection criteria / limitations	applied when selecting the accident? Are there any practical / methodological limitations?	cars were not available for detailed vehicle investigation, we will drop the case;
Difference to selection	Are there any differences in the selection criteria	There are quite a lot of accidents didn't counted in the national
criteria of national statistics / potential bias	compared to police recorded accidents (national statistics), especially differences that can result in any bias.	statistics, due to some political reason, therefore there must be bias, however can't estimate the exact figure;
How is a crash defined according to the national statistics.	What is the criteria for the police to include the crash into official statistics? E.g. public road, at least one person injured, include at least one vehicle involved.	The national statistics involving two parts: 1. General Processing Cases(mostly involving severe injury or fatality); 2. Fast Processing Cases (mostly involving slight injury or no injury)
Detailed description of the data		
Collision speed/Delta V etc.	How is the collision speed/Delta V etc. retrieved	by PC-CRASH, basing on the estimation by equation, by video records, or
origin	(EDR/calculation by software/ which software.)	EES from the deformation of the vehicle;
AIS version	AIS 90, AIS 90 updated 98, AIS 2005 , AIS 2005 updated 2008?	AIS2005
Fatally injured due to the crash	Is your data coded according to the definition "died within 30 days of the crash" Yes/No	NO;died within 7 days, same as the standard of national records in China

Country	Dataset country	Czech Republic
Data provider name	Name of the data set.	Transport Research Centre (CDV)
zata protiuci name	name of the data set.	Transport research centre (651)
Data owner/consortium name	Name of the data owner, usually the one who sponsors the data investigation. Can also be a consortium of several organizations.If data owner is a consortium, please provide it's members.	Transport Research Centre (CDV)
Original data selection criteria		
Change since previous dataset	Whether the original data collection selection changes	
(yes/no)	since previous provided dataset for IGLAD.	yes
Time	Time of data investigation: Shifts (please provide hours), daytime only, weekday, weekend.	Alternating shifts: 6:00 - 18:00, 18:00 - 6:00
Location / area	Spots and size of area where accidents are recorded.	South Moravia Region (including Brno city)
Sample size absolute [number per year]: within investigation area [%]: within full national sample [%]:	Approximate percentage of accidents recorded in the investigation area in relation to the police recorded accidents in that area. Same related to all police recorded accidents in the country.	absolute: approximately 150 cases per year investigation area: approximately 2 % from all accidents (approximately 7 % from injured accidents) national sample: approximately 0,2 % from all accidents (approximately 1 % from injured accidents)
Investigation method	How do you investigate the site of the accident? On-the-spot means that the investigation team approaches the site along with police and emergency rescue teams very close to the time of the accident.	100% on-the spot
Sources of accident notification	What is the origin of the notification of the accident?	Traffic Police office
Accident severity	What is the level of accident severity that must be reached to be selected for investigation? Accident severity can be expressed in different ways:	Injury accidents
Participant selection	injury severity, damage costs, tow away, Do you collect only accidenst with participants of a specific type?	No preliminary selection
Other filters /	Is there any additional constraint or procedure that is	Only one unique case must not be published. Investigation is dependent
selection criteria / limitations	applied when selecting the accident? Are there any practical / methodological limitations?	on participant permission. Involved vehicles must be available for inspection.
Difference to selection criteria of national statistics / potential bias	Are there any differences in the selection criteria compared to police recorded accidents (national statistics), especially differences that can result in any bias.	Today's National statistics is based on Traffic Police statistics. Basic problem is in role of Traffic Police - to define who is guilty only. It means there is not detail evaluation of all accident aspects (car + human + infrastructure)
How is a crash defined according to the national statistics.	What is the criteria for the police to include the crash into official statistics? E.g. public road, at least one person injured, include at least one vehicle involved.	According to national statistics, an accident happens on a public road or a private road open to public.
Detailed description of the data		
Collision speed/Delta V etc.	How is the collision speed/Delta V etc. retrieved	Virtual Crash or calculation
origin	(EDR/calculation by software/ which software.)	
AIS version	AIS 90, AIS 90 updated 98, AIS 2005 , AIS 2005 updated 2008?	AIS2005
Fatally injured due to the crash	Is your data coded according to the definition "died within 30 days of the crash" Yes/No	yes

Country	Dataset country	France
Data provider name	Name of the data set.	LAB
Data owner/consortium name	Name of the data owner, usually the one who sponsors the data investigation. Can also be a consortium of several organizations. If data owner is a consortium, please provide it's members.	PSA (Stellantis), Renault
Original data selection criteria		
Change since previous dataset	Whether the original data collection selection changes	
(yes/no)	since previous provided dataset for IGLAD.	no
Time	Time of data investigation: Shifts (please provide hours), daytime only, weekday, weekend.	All time (SSd) Weekday 6:00-15:00 or 12:00-21:00 (PSD)
Location / area	Spots and size of area where accidents are recorded.	80% of cases: Essonne (South of Paris) (PSD) 20% of cases: all over France
Sample size	Approximate percentage of accidents recorded in the	absolute: 50 (SSD + PSD)
absolute [number per year]: within investigation area [%]: within full national sample [%]:	investigation area in relation to the police recorded accidents in that area. Same related to all police recorded accidents in the country.	investigation area: 10% national sample: 0.8%
Investigation method	How do you investigate the site of the accident? On-the-spot means that the investigation team approaches the site along with police and emergency rescue teams very close to the time of the accident.	retrospective (SSD) on-the-spot (PSD)
Sources of accident notification	What is the origin of the notification of the accident?	Police office (SSD) Rescue team (PSD)
Accident severity	What is the level of accident severity that must be reached to be selected for investigation? Accident severity can be expressed in different ways: injury severity, damage costs, tow away,	Injury accidents
Participant selection	Do you collect only accidenst with participants of a specific type?	Injury in passenger car (SSD) Passenger car involved (PSD)
Other filters / selection criteria / limitations	Is there any additional constraint or procedure that is applied when selecting the accident? Are there any practical / methodological limitations?	
Difference to selection criteria of national statistics / potential bias	Are there any differences in the selection criteria com- pared to police recorded accidents (national statistics), especially differences that can result in any bias.	Injury accidents involving at least a passenger car are the only one selected
How is a crash defined according to the national statistics.	What is the criteria for the police to include the crash into official statistics? E.g. public road, at least one person injured, include at least one vehicle involved.	According to national statistics, an accident happens on a public road or a private road open to public circulation, involves at least one person injured, at least one vehicle, is not a suicide or a wilful assault and injuries are because of the accident (for instance, the driver died because of a heart attack and has had an accident: this accident is not in the national statistics).
Detailed description of the data		
Collision speed/Delta V etc. origin	How is the collision speed/Delta V etc. retrieved (EDR/calculation by software/ which software.)	PC CRASH and kinematics calculation
AIS version	AIS 90, AIS 90 updated 98, AIS 2005 , AIS 2005 updated 2008?	AIS 2005 since collection year 2018, AIS98 for previous years
Fatally injured due to the crash	Is your data coded according to the definition "died within 30 days of the crash" Yes/No	Yes

Country	Dataset country	Germany
Data provider name	Name of the data set.	MHH (Medical University Hannover)
Data owner/consortium name	Name of the data owner, usually the one who sponsors the data investigation. Can also be a consortium of several organizations.If	мнн
	data owner is a consortium, please provide it's members.	
Original data selection criteria		
Change since previous dataset	Whether the original data collection selection changes	
(yes/no)	since previous provided dataset for IGLAD.	yes
Time	Time of data investigation:	Alternating shifts:
	Shifts (please provide hours), daytime only, weekday, weekend.	daily alternating shifts (one per day) week A 0:00 - 6:00 or 12:00 - 18:00 week B 6:00-12:00, or 18:00 - 24:00
Location / area	Spots and size of area where accidents are recorded.	City of Hanover and surrounding area, radius of about 30 km.
Sample size	Approximate percentage of accidents recorded in the	absolute: About 600
absolute [number per year]:	investigation area in relation to the police recorded	investigation area: 12,5%
within investigation area [%]: within full national sample [%]:	accidents in that area. Same related to all police recorded accidents in the country.	national sample: 0.15%
Investigation method	How do you investigate the site of the accident? On-the-spot means that the investigation team approaches the site along with police and emergency rescue teams very close to the time of the accident.	On-the-spot in all shifts
Sources of accident notification	What is the origin of the notification of the accident?	Automatic notification from police and rescue services
Accident severity	What is the level of accident severity that must be reached to be selected for investigation? Accident severity can be expressed in different ways: injury severity, damage costs, tow away,	All accidents with injuries and fatalities
Participant selection	Do you collect only accidenst with participants of a specific type?	All accidents
Other filters /	Is there any additional constraint or procedure that is	1. Accident selection by random sample ensures
selection criteria / limitations	applied when selecting the accident? Are there any practical / methodological limitations?	representative subsample of accidents in the sample area 2. If other accidents occur while one accident is beeing investigated, only the last of those accidents is selected
Difference to selection	Are there any differences in the selection criteria	1. There may be differences with accidents that a
criteria of national statistics / potential bias	compared to police recorded accidents (national statistics), especially differences that can result in any bias.	re tagged as suicide afterwards and are deleted f rom national traffic accident statistics or not tagged as suicide (though being o ne) 2. Slight overreporting of fatal and very severe ac cidents, but could be eliminated via weighting to national statistics
How is a crash defined according to	What is the criteria for the police to include the crash	Road traffic accidents are accidents resulting
the national statistics.	into official statistics? E.g. public road, at least one person injured, include at least one vehicle involved.	from driving traffic on public roads and places in which persons were killed or injured or material damage occured.
Detailed description of the data		<u> </u>
Collision speed/Delta V etc. origin	How is the collision speed/Delta V etc. retrieved (EDR/calculation by software/ which software.)	Accident Reconstruction via PC Crash
AIS version	AIS 90, AIS 90 updated 98, AIS 2005 , AIS 2005 updated 2008?	AIS 90 updated 98 (used in iGLAD), AIS2005 updated 2008, AIS 2015
Fatally injured due to the crash	Is your data coded according to the definition "died within 30 days of the crash" Yes/No	Yes

Dataset country	Germany
Name of the data set.	VUFO
Name of the data owner, usually the one who sponsors	consortium: FAT
the data investigation.	Audi, Autoliv, BMW, Bosch, Continental, DEKRA,
Can also be a consortium of several organizations.If	Denso, Ford, Joyson Safety, Mercedes, Michelin,
data owner is a consortium, please provide it's	Opel, Porsche, Toyota, Volkswagen, Volvo, ZF
members.	
Whether the original data collection selection changes	no
since previous provided dataset for IGLAD.	
Time of data investigation:	Alternating shifts:
	Week 1: 0:00 - 6:00, 12:00 - 18:00
	Week 2: 6:00 - 12:00, 18:00 - 24:00
	City of Dresden and 40-45 km surrounding
1	absolute: 1,000
-	investigation area: 25 %
	national sample: 0.38 %
·	
country.	
	On-the-spot in all shifts
What is the origin of the notification of the accident?	Alert via Police Command Situation Center
	in investigation area
	All accidents with injuries
1	
Do you collect only accidents with participants of a specific type?	All accidents
Is there any additional constraint or procedure that is	Discard all other accidents while one accident is s
applied when	till investigated and select the last reported accid
selecting the accident? Are there any practical /	ent after the current one has finished
methodological limitations?	
Are there any differences in the selection criteria	1. There may be differences with accidents that
compared to police recorded accidents (national	are tagged as suicide afterwards and are deleted
statistics), especially differences that can result in any	from national traffic accident statistics or not
bias.	tagged as suicide (though being one)
	2. Slight overreporting of fatal and very severe
	accidents, but could be eliminated via weighting
	to national statistics
The second of th	a contract of the contract of
What is the criteria for the police to include the crash	Pursuant to Art. 1 of the Law on Statistics of
into official statistics? E.g. public road, at least one	Road Traffic Accidents only those accidents are
- '	Road Traffic Accidents only those accidents are recorded which are due to vehicular traffic, i.e.
into official statistics? E.g. public road, at least one	Road Traffic Accidents only those accidents are recorded which are due to vehicular traffic, i.e. accidents involving only pedestrians are not
into official statistics? E.g. public road, at least one	Road Traffic Accidents only those accidents are recorded which are due to vehicular traffic, i.e.
into official statistics? E.g. public road, at least one	Road Traffic Accidents only those accidents are recorded which are due to vehicular traffic, i.e. accidents involving only pedestrians are not coverd by these statistics.
into official statistics? E.g. public road, at least one	Road Traffic Accidents only those accidents are recorded which are due to vehicular traffic, i.e. accidents involving only pedestrians are not coverd by these statistics. Statistics cover only those accidents which were
into official statistics? E.g. public road, at least one	Road Traffic Accidents only those accidents are recorded which are due to vehicular traffic, i.e. accidents involving only pedestrians are not coverd by these statistics. Statistics cover only those accidents which were reported to the police. Especially traffic
into official statistics? E.g. public road, at least one	Road Traffic Accidents only those accidents are recorded which are due to vehicular traffic, i.e. accidents involving only pedestrians are not coverd by these statistics. Statistics cover only those accidents which were reported to the police. Especially traffic accidents involving only material damage or sligh
into official statistics? E.g. public road, at least one	Road Traffic Accidents only those accidents are recorded which are due to vehicular traffic, i.e. accidents involving only pedestrians are not coverd by these statistics. Statistics cover only those accidents which were reported to the police. Especially traffic accidents involving only material damage or sligh personal injuries are to a relatively large extent
into official statistics? E.g. public road, at least one	Road Traffic Accidents only those accidents are recorded which are due to vehicular traffic, i.e. accidents involving only pedestrians are not coverd by these statistics. Statistics cover only those accidents which were reported to the police. Especially traffic accidents involving only material damage or sligh
into official statistics? E.g. public road, at least one	Road Traffic Accidents only those accidents are recorded which are due to vehicular traffic, i.e. accidents involving only pedestrians are not coverd by these statistics. Statistics cover only those accidents which were reported to the police. Especially traffic accidents involving only material damage or sligh personal injuries are to a relatively large extent
into official statistics? E.g. public road, at least one	Road Traffic Accidents only those accidents are recorded which are due to vehicular traffic, i.e. accidents involving only pedestrians are not coverd by these statistics. Statistics cover only those accidents which were reported to the police. Especially traffic accidents involving only material damage or sligh personal injuries are to a relatively large extent
into official statistics? E.g. public road, at least one person injured, include at least one vehicle involved.	Road Traffic Accidents only those accidents are recorded which are due to vehicular traffic, i.e. accidents involving only pedestrians are not coverd by these statistics. Statistics cover only those accidents which were reported to the police. Especially traffic accidents involving only material damage or sligh personal injuries are to a relatively large extent not reported to the police.
into official statistics? E.g. public road, at least one person injured, include at least one vehicle involved. How is the collision speed/Delta V etc. retrieved	Road Traffic Accidents only those accidents are recorded which are due to vehicular traffic, i.e. accidents involving only pedestrians are not coverd by these statistics. Statistics cover only those accidents which were reported to the police. Especially traffic accidents involving only material damage or sligh personal injuries are to a relatively large extent not reported to the police. Complete reconstruction of all accident phases
into official statistics? E.g. public road, at least one person injured, include at least one vehicle involved. How is the collision speed/Delta V etc. retrieved (EDR/calculation by software/ which software.) AIS 90, AIS 90 updated 98, AIS 2005, AIS 2005 updated 2008?	Road Traffic Accidents only those accidents are recorded which are due to vehicular traffic, i.e. accidents involving only pedestrians are not coverd by these statistics. Statistics cover only those accidents which were reported to the police. Especially traffic accidents involving only material damage or sligh personal injuries are to a relatively large extent not reported to the police. Complete reconstruction of all accident phases with the software PC Crash
into official statistics? E.g. public road, at least one person injured, include at least one vehicle involved. How is the collision speed/Delta V etc. retrieved (EDR/calculation by software/ which software.) AIS 90, AIS 90 updated 98, AIS 2005, AIS 2005 updated	Road Traffic Accidents only those accidents are recorded which are due to vehicular traffic, i.e. accidents involving only pedestrians are not coverd by these statistics. Statistics cover only those accidents which were reported to the police. Especially traffic accidents involving only material damage or slight personal injuries are to a relatively large extent not reported to the police. Complete reconstruction of all accident phases with the software PC Crash AlS 1990 Revision 1998, AlS2005 Update 2008
	Name of the data set. Name of the data owner, usually the one who sponsors the data investigation. Can also be a consortium of several organizations. If data owner is a consortium, please provide it's members. Whether the original data collection selection changes since previous provided dataset for IGLAD. Time of data investigation: Shifts (please provide hours), daytime only, weekday, weekend. Spots and size of area where accidents are recorded. Approximate percentage of accidents recorded in the investigation area in relation to the police recorded accidents in that area. Same related to all police recorded accidents in the country. How do you investigate the site of the accident? On-the-spot means that the investigation team approaches the site along with police and emergency rescue teams very close to the time of the accident. What is the origin of the notification of the accident? What is the level of accident severity that must be reached to be selected for investigation? Accident severity can be expressed in different ways: injury severity, damage costs, tow away, Do you collect only accidents with participants of a specific type? Is there any additional constraint or procedure that is applied when selecting the accident? Are there any practical / methodological limitations? Are there any differences in the selection criteria compared to police recorded accidents (national statistics), especially differences that can result in any

Country	Dataset country	India
Data provider name	Name of the data set.	JP Research India Pvt. Ltd.
Data owner/consortium name	Name of the data owner, usually the one who sponsors the data investigation. Can also be a consortium of several organizations. If data owner is a consortium, please provide it's members.	Consortium: RASSI (Road Accident Sampling System - INDIA) JP Research INC, Bosch, Honda, Autoliv, Toyota, Renault, Nissan, Hyundai, Mercedes, Maruti Suzuki, Tata Motors, Mahindra, Continental
Original data selection criteria		
Change since previous dataset	Whether the original data collection selection changes	
(yes/no)	since previous provided dataset for IGLAD.	No
Time	Time of data investigation: Shifts (please provide hours), daytime only, weekday, weekend.	24 / 7 (Any Day, Any Time)
Location / area	Spots and size of area where accidents are recorded.	- Coimbatore (Rural district with state and national highway), - Pune (Mumbai Pune Expressway - 94 km road & Old mumbai pune highway) - Ahmedabad (Whole city) - Kolkata (Whole city) - Jaipur (Whole city)
Sample size	Approximate percentage of accidents recorded in the	Absolute: 725
absolute [number per year]: within investigation area [%]: within full national sample [%]:	investigation area in relation to the police recorded accidents in that area. Same related to all police recorded accidents in the country.	Investigation area: 12 % National sample: 0.155 %
Investigation method	How do you investigate the site of the accident? On-the-spot means that the investigation team approaches the site along with police and emergency rescue teams very close to the time of the accident.	On-the-spot and retrospective.
Sources of accident notification	What is the origin of the notification of the accident?	Police, Ambulance, Self, Towing agencies
Accident severity	What is the level of accident severity that must be reached to be selected for investigation? Accident severity can be expressed in different ways: injury severity, damage costs, tow away,	Accident involving Fatalities, Serious and Minor Injuries are selected. Also accident without any injury (No Injury accidents) involving tow away are considered.
Participant selection	Do you collect only accidenst with participants of a specific type?	Yes, accidents involving at least one motorised vehicle are investigated.
Other filters / selection criteria / limitations	Is there any additional constraint or procedure that is applied when selecting the accident? Are there any practical / methodological limitations?	Case completeness, Crash scene must be identifiable through scene evidence, One of the 2 Involved vehicles with highest severity must be available for inspection, In case of Powered Two Wheelers accidents, the collision partners must be available for inspection.
Difference to selection criteria of national statistics / potential bias	Are there any differences in the selection criteria compared to police recorded accidents (national statistics), especially differences that can result in any bias.	Underreporting of serious and minor accidents in national statistics
How is a crash defined according to the national statistics.	What is the criteria for the police to include the crash into official statistics? E.g. public road, at least one person injured, include at least one vehicle involved.	Road accident registered by the police under Indian Penal Code (IPC) Sections 279, 337, 338 and 304(A)
Detailed description of the data		` `
Collision speed/Delta V etc. origin	How is the collision speed/Delta V etc. retrieved (EDR/calculation by software/ which software.)	Calculcation by software (PC Crash) and by formulae
AIS version	AIS 90, AIS 90 updated 98, AIS 2005, AIS 2005 updated 2008?	AIS 2005 updated 2008
Fatally injured due to the crash	Is your data coded according to the definition "died within 30 days of the crash" Yes/No	Yes, we follow the defination "died within 30days of the crash"

Country	Dataset country	India
Data provider name	Name of the data set.	JP Research India Pvt. Ltd.
Data owner/consortium name	Name of the data owner, usually the one who sponsors the data investigation. Can also be a consortium of several organizations. If data owner is a consortium, please provide it's members.	Consortium: RASSI (Road Accident Sampling System - INDIA) JP Research INC, Bosch, Honda, Autoliv, Mercedes, Maruti Suzuki, Tata Motors, Yamaha.
Original data selection criteria		
Change since previous dataset	Whether the original data collection selection changes	
(yes/no)	since previous provided dataset for IGLAD.	No
Time	Time of data investigation: Shifts (please provide hours), daytime only, weekday, weekend.	24 / 7 (Any Day, Any Time)
Location / area	Spots and size of area where accidents are recorded.	- Coimbatore (Rural district with state and national highway), - Discontinued_Pune (Mumbai Pune Expressway) 94 km road & Old mumbai pune highway) - Ahmedabad (Whole city) - Kolkata (Whole city) - Jaipur (Whole city) - Nagpur (Rural district limited to only 6 Regions)
Sample size	Approximate percentage of accidents recorded in the	Absolute: 850
absolute [number per year]:	investigation area in relation to the police recorded	Investigation area: 12 %
within investigation area [%]:	accidents in that area.	National sample: 0.155 %
within full national sample [%]:	Same related to all police recorded accidents in the country.	
Investigation method	How do you investigate the site of the accident? On-the-spot means that the investigation team approaches the site along with police and emergency rescue teams very close to the time of the accident.	On-the-spot and retrospective.
Sources of accident notification	What is the origin of the notification of the accident?	Police, Ambulance, Self, Towing agencies
Accident severity	What is the level of accident severity that must be reached to be selected for investigation? Accident severity can be expressed in different ways: injury severity, damage costs, tow away,	Accident involving Fatalities, Serious and Minor Injuries are selected. Also accident without any injury (No Injury accidents) involving tow away are considered.
Participant selection	Do you collect only accidenst with participants of a specific type?	Yes, accidents involving at least one motorised vehicle are investigated.
Other filters /	Is there any additional constraint or procedure that is	Case completeness, Crash scene must be
selection criteria / limitations	applied when selecting the accident? Are there any practical / methodological limitations?	identifiable through scene evidence, One of the 2 Involved vehicles with highest severity must be available for inspection, In case of Powered Two Wheelers accidents, the collision partners must be available for inspection.
Difference to selection	Are there any differences in the selection criteria	Underreporting of serious and minor accidents
criteria of national statistics /	compared to police recorded accidents (national	in national statistics
potential bias	statistics), especially differences that can result in any bias.	
How is a crash defined according	What is the criteria for the police to include the crash	Road accident registered by the police under
to the national statistics.	into official statistics? E.g. public road, at least one person injured, include at least one vehicle involved.	Indian Penal Code (IPC) Sections 279, 337, 338 and 304(A)
Detailed description of the data	person injured, medical acrease one version involved.	
Collision speed/Delta V etc. origin	How is the collision speed/Delta V etc. retrieved	Calculcation by software (PC Crash) and by
	(EDR/calculation by software/ which software.)	formulae
AIS version	AIS 90, AIS 90 updated 98, AIS 2005, AIS 2005 updated 2008?	AIS 2005 updated 2008
Fatally injured due to the crash	Is your data coded according to the definition "died within 30 days of the crash" Yes/No	Yes, we follow the defination "died within 30days of the crash"
		1

Korea = new Data Provider since 2023 → yellow fields will be updated soon

Country	Dataset country	Korea
Data provider name	Name of the data set.	Samsong Industries, Ltd.
Data owner/consortium name	Name of the data owner, usually the one who sponsors the data investigation. Can also be a consortium of several	Basically, we own all of our data. In the case of minor accidents, the insurance company asks us to analyze the accidents. In this case, the original file (mostly dashcam video file) is owned by the insurance company, but the produced DB is owned by us. Fatal accidents are produced at the request of the Road Traffic Authority, the National Police Agency, and the National Forensic Research Institute, and we have the ownership of the rewritten DB.
Original data selection criteria		
Change since previous dataset (yes/no)	Whether the original data collection selection changes since previous provided dataset for IGLAD.	not applicable (new Data Provider)
Time	Time of data investigation: Shifts (please provide hours), daytime only, weekday, weekend.	
Location / area	Spots and size of area where accidents are recorded.	Accidents across the country are being collected.
Sample size absolute [number per year]: within investigation area [%]: within full national sample [%]:	Approximate percentage of accidents recorded in the investigation area in relation to the police recorded accidents in that area. Same related to all police recorded accidents in the country.	absolute: investigation area: national sample:
Investigation method	How do you investigate the site of the accident? On-the-spot means that the investigation team approaches the site along with police and emergency rescue teams very close to the time of the accident.	In case of a minor accident, the accident analysis is carried out with dashcam videos and photos. Most of the occupants were not injured. For fatal accidents, the police collect all accident scene data on the day of the accident, and if the police need in depth analysis, they request a higher-level analysis agency. At this time, accompany them or analyze and reproduce the accident based on the information they collect.
Sources of accident notification	What is the origin of the notification of the accident?	via Police or insurance companies
Accident severity	What is the level of accident severity that must be reached to be selected for investigation? Accident severity can be expressed in different ways: injury severity, damage costs, tow away,	There is no such standard. If necessary, we will review the classification by injury.
Participant selection	Do you collect only accidents with participants of a specific type?	All accidents [Electric vehicles are being analyzed separately only for Tesla electric vehicles from May 2021. For Teslas (equipped with cameras) we are collecting driving data (unusual situation) and accident data. About 5,000 driving data were collected, and about 50 accidents were analyzed through request.
Other filters / selection criteria / limitations	Is there any additional constraint or procedure that is applied when selecting the accident? Are there any practical / methodological limitations?	Not yet
Difference to selection criteria of national statistics / potential bias	Are there any differences in the selection criteria compared to police recorded accidents (national statistics), especially differences that can result in any bias.	
How is a crash defined according to the national statistics.	What is the criteria for the police to include the crash into official statistics? E.g. public road, at least one person injured, include at least one vehicle involved.	Among the accidents we analyze, if the client is a private sector, especially an insurance company, it is not included in the statistics of the National Police Agency.
Detailed description of the data		
Collision speed/Delta V etc. origin	How is the collision speed/Delta V etc. retrieved (EDR/calculation by software/ which software.)	Complete reconstruction of all accident phases with the software PC Crash. When analyzed by EDR and DTG, use the data obtained here.
AIS version	AIS 90, AIS 90 updated 98, AIS 2005 , AIS 2005 updated 2008?	·
Fatally injured due to the crash	Is your data coded according to the definition "died within 30 days of the crash" Yes/No	

Carrature	Dataset sounts	Cnain
Country Data provider name	Dataset country Name of the data set	Spain IDIADA SP
Data provider name Data owner/consortium name	Name of the data owner usually the one who spensors the data	
Data owner/consortium name	Name of the data owner, usually the one who sponsors the data	Policia de la Generalitat Mossos d'Esquadra
	investigation.	
	Can also be a consortium of several organizations.If data owner is a	
	consortium, please provide it's members.	
Original data selection criteria		
Change since previous dataset (yes/no)	Whether the original data collection selection changes since	
	previous provided dataset for IGLAD.	
Time	Time of data investigation:	Any day, any time
	Shifts (please provide hours), daytime only, weekday, weekend.	
Location / area	Spots and size of area where accidents are recorded.	Mainly Catalunya.
		(other Spanish national communities don't consider the sharing
		of cases for investigation aims. Strong privacy restrictions)
Sample size	Approximate percentage of accidents recorded in the investigation	
absolute [number per year]:	area in relation to the police recorded accidents in that area.	
within investigation area [%]:	Same related to all police recorded accidents in the country.	
within full national sample [%]:		
Investigation method	How do you investigate the site of the accident?	on-the-spot
	On-the-spot means that the investigation team approaches the site	retrospective
	along with police and emergency rescue teams very close to the time	
	of the accident.	
Sources of accident notification	What is the origin of the notification of the accident?	Retros pective investigation
		source of notification: Policia de la Generalitat Mossos
		d'Esquadra
Accident severity	What is the level of accident severity that must be reached to be	Dead people
•	selected for investigation?	
	Accident severity can be expressed in different ways: injury severity,	
	damage costs, tow away,	
Participant selection	Do you collect only accidenst with participants of a specific type?	Any vehicle participant
	,,,,,,,,,,,,,,,,,,,,,,,,,,,,,,,,,,,,,,,	,
Other filters /	Is there any additional constraint or procedure that is applied when	Severity, national conmotion
selection criteria /	selecting the accident? Are there any practical / methodological	Severity, national commodern
limitations	limitations?	
	mmadons.	
Difference to selection	Are there any differences in the selection criteria compared to police	Scope of criterias is common for most of the accident cases
criteria of national statistics /	recorded accidents (national statistics), especially differences that	colected in Spain.
potential bias	can result in any bias.	corected in spanii
potential blas	can result in any bias.	
How is a crash defined according to the	What is the criteria for the police to include the crash into official	
national statistics.	statistics? E.g. public road, at least one person injured, include at	
	least one vehicle involved.	
Detailed description of the data		
Collision speed/Delta V etc. origin	How is the collision speed/Delta V etc. retrieved (EDR/calculation by	
	software/ which software.)	
	software, which software.	
	Mana 410 00 1 4 100 410 0000 100 0000 100 10	
AIS version	AIS 90, AIS 90 updated 98, AIS 2005 , AIS 2005 updated 2008?	
Fatally injured due to the crash	Is your data coded according to the definition "died within 30 days	
	of the crash" Yes/No	I and the second

Country	Dataset country	Sweden
Data provider name	Name of the data set.	Chalmers University of Technology
Data owner/consortium name	Name of the data owner, usually the one who sponsors the data investigation. Can also be a consortium of several organizations. If data owner is a consortium, please provide it's members.	Chalmers University of Technology
Original data selection criteria		
Change since previous dataset (yes/no)	Whether the original data collection selection changes since previous provided dataset for IGLAD.	No
Time	Time of data investigation: Shifts (please provide hours), daytime only, weekday, weekend.	Altering shifts according to sampling plan, ALL days all year around 07-14 14-21 on-scene
Location / area	Spots and size of area where accidents are recorded.	Gothenburg + 6 municipalities
Sample size absolute [number per year]: within investigation area [%]: within full national sample [%]:	Approximate percentage of accidents recorded in the investigation area in relation to the police recorded accidents in that area. Same related to all police recorded accidents in the country.	100 crashes/year until 2014
Investigation method	How do you investigate the site of the accident? On-the-spot means that the investigation team approaches the site along with police and emergency rescue teams very close to the time of the accident.	On-scene & retrospective (night) see "time"
Sources of accident notification	What is the origin of the notification of the accident?	Emegency services In Sweden there is only one number to call in an emergency. INTACT receive the notification automatic by e-mail in minutes after the crash.
Accident severity	What is the level of accident severity that must be reached to be selected for investigation? Accident severity can be expressed in different ways: injury severity, damage costs, tow away,	When an ambulance has been called to the scene. The original data include non-injury accidents
Participant selection	Do you collect only accidenst with participants of a specific type?	All crashes involving a passenger car, truck or bus. Not single vehicle crash with motorcycle, moped, bicycle, pedestrian
Other filters / selection criteria / limitations	Is there any additional constraint or procedure that is applied when selecting the accident? Are there any practical / methodological limitations?	Discard all other accidents while one accident is still investigated and select the first accidents after the current one has finished if not older than 20 minutes.
Difference to selection criteria of national statistics / potential bias	Are there any differences in the selection criteria compared to police recorded accidents (national statistics), especially differences that can result in any bias.	Police only register injury crashes and the emergency hospital register all people who comes to the emergency. There are accidents in the hospital records which is not registered by the police. INTACT data have approx 30% non injury accidents which is not registered in national statistics. Approx. 5% of INTACT cases is reported by the hospitals only.
How is a crash defined according to the national statistics.	What is the criteria for the police to include the crash into official statistics? E.g. public road, at least one person injured, include at least one vehicle involved.	Police report crashes that happened on a road involving at least one vehicle and one injured road user.
Detailed description of the data		
Collision speed/Delta V etc. origin	How is the collision speed/Delta V etc. retrieved (EDR/calculation by software/ which software.)	* mainly PC-crash for determining the travelled and impact speed although we also collect data for damage based reconstructions. * reconstructions on all cases were the field data is good enough (more problems in reconstructing low severity accidents) * No formal validations made by DP
AIS version	AIS 90, AIS 90 updated 98, AIS 2005 , AIS 2005 updated 2008?	AIS 2005 update 2008
Fatally injured due to the crash	Is your data coded according to the definition "died within 30 days of the crash" Yes/No	No fatalities in delivered data.

Country	Dataset country	USA
Data provider name	Name of the data set.	NHTSA: Recoded by Asymptotic AB, Sweden
Data owner/consortium name	Name of the data owner, usually the one who sponsors the data investigation. Can also be a consortium of several organizations. If data owner is a consortium, please provide it's members.	NHTSA / U.S. Department of Transportation
Original data selection criteria		
Change since previous dataset (yes/no)	Whether the original data collection selection changes since previous provided dataset for IGLAD.	Yes. Case selection criterion in NASS CISS is: All police-reported motor vehicle crashes on a traffic way, each involving a passenger vehicle and in which a passenger vehicle is towed from the scene for any reason. Before in previous NASS CDS was: towed due to damage. Also, the sampling design changed compared to NASS CDS. For details, see: "Crash Investigation Sampling System: Design Overview, Analytic Guidance, and FAQs", pp. 20, FAQ question 5.
Time	Time of data investigation: Shifts (please provide hours), daytime only, weekday, weekend.	All times and days of the year.
Location / area	Spots and size of area where accidents are recorded.	24 geographic sites for CISS Phase 1, called Primary Sampling Units (PSUs). These are: Washington, Asotin, Whitman / Idaho, Latah, Nez Perce / California, Butte / California, Sacramento / California, Monterey / California, San Bernardino / Arizona, Maricopa / Texas, Comal / Texas, Tarant Texas, Dallas / Oklahoma, Carter / Wisconsin, Chippewa, Eau Claire / Illinois, Henry, Rock Island / Illinois, Gallatin, Hardin, White / Ohio, Montgomery, Preble / Ohio, Hamilton / Ohio, Delaware, Morrow Pennsylvania, Cameron, Potter, Tioga / Maine, Cumberland / Massachusetts, Berkshire / Massachusetts, Bristol / Rhode Island, Newport / New York, Nassau / New Jersey, Atlantic / Virginia, chesterfield, Hopewell City / Alabama, Etowah
Sample size absolute [number per year]: within investigation area [%]: within full national sample [%]:	Approximate percentage of accidents recorded in the investigation area in relation to the police recorded accidents in that area. Same related to all police recorded accidents in the country.	2000 – 3000 crashes per year within investigation area, ca. 5% within full national sample, ca. 0.03%
Investigation method	How do you investigate the site of the accident? On-the-spot means that the investigation team approaches the site along with police and emergency rescue teams very close to the time of the accident.	Retrospectively
Sources of accident notification	What is the origin of the notification of the accident?	Police reports
Accident severity	What is the level of accident severity that must be reached to be selected for investigation? Accident severity can be expressed in different ways: injury severity, damage costs, tow away,	At least one vehicle towed away
Participant selection	Do you collect only accidenst with participants of a specific type?	involving passenger cars, light trucks, vans, and utility vehicles
Other filters / selection criteria / limitations	Is there any additional constraint or procedure that is applied when selecting the accident? Are there any practical / methodological limitations?	No
Difference to selection criteria of national statistics / potential bias	Are there any differences in the selection criteria compared to police recorded accidents (national statistics), especially differences that can result in any bias.	The differences compared to the national statistics are due to the selection criterion " involving a passenger vehicle and in which a passenger vehicle is towed from the scene for any reason", which requires the involvement of at least one passenger vehicle (passenger car, light truck, van or utility) in the crash.
How is a crash defined according to the national statistics.	What is the criteria for the police to include the crash into official statistics? E.g. public road, at least one person injured, include at least one vehicle involved.	it must involve at least one motor vehicle traveling on a traffic way, and the result must be property damage, injury, or death
Detailed description of the data		
Collision speed/Delta V etc. origin	How is the collision speed/Delta V etc. retrieved (EDR/calculation by software/ which software.)	WinSMASH and EDR
AIS version	AIS 90, AIS 90 updated 98, AIS 2005 , AIS 2005 updated 2008?	AIS 2015
Fatally injured due to the crash	Is your data coded according to the definition "died within 30 days of the crash" Yes/No	Yes

Appendix H IGLAD publications

A list of IGLAD publications can be found on the webforum at:

https://secure.webforum.com/iglad/doc?dfRefID=423

BASt, Audi, BME, Chalmers, IFSTTAR-LESCOT, IFSTTARLEOST, Applus IDIADA, BME, TNO. 2016. PROSPECT - Accident Analysis, Naturalistic Observations and Project. s.l.: HORIZON 2020, 2016.

Dario Vangi, Carlo Cialdai, Michelangelo-Santo Gulino, Kjell Gunnar Robbersmyr. 2018. Vehicle Accident Databases: Correctness Checks for Accident Kinematic Data. *designs*. 2018.

Dario Vangi, Michelangelo-Santo Gulino, Carlo Cialdai. 2019. Coherence assessment of accident database kinematic data. *Accident Analysis and Prevention.* Volume 123 2019, pp. 356-364.

Henrik Liers, Marcus Petzold, Harald Feifel, Jörg Bakker, Ernst Tomasch. 2023. The creation and application of haronized pre-crash scenarios from global traffic accident data. ESV Conference 2023, Yokohama, April 2023: s.n., 2023.

Henrik Liers, Lena Pett. 2024. Road Safety in a global perspective - Accidentology in Asia and Europe. AIRBAG 2024 Conference, Mannheim, November 2024.

Jörg Bakker, Hanna Jeppsson, Lars Hannawald, Florian Spitzhüttl, Alejandro Longton, Ernst Tomasch. 2017. IGLAD - INTERNATIONAL HARMONIZED IN-DEPTH ACCIDENT DATA. 2017.

SWOV, Loghborough University, BASt: L.T. Aarts, J.J.F. Commandeur, R. Welsh, S. Niesen, M. Lerner, P. Thomas, N. Bos, R. J. Davidse. 2016. Study on Serious Road Traffic Injuries in the EU. Brussels: EUROPEAN COMMISSION, 2016.

Published by and Copyright

IGLAD Technical Working Group (TWG)

http://iglad.net/

